# A HISTORY OF ETHIOPIA

# NUBIA & ABYSSINIA

#### (ACCORDING TO THE HIEROGLYPHIC INSCRIPTIONS OF EGYPT AND NUBIA, AND THE ETHIOPIAN CHRONICLES)

BY

## SIR E. A. WALLIS BUDGE, KT.

M A and Litt D Cambridge, M A and D Litt Oxford, Lit.D. Durham, F S A, Sometime Keeper of the Egyptian and Assyrian Antiquities in the British Museum, Star of Ethiopia 31d Class

#### IN TWO VOLUMES

WITH FORTY-NINE PLATES, THIRTY-ONE ILLUSTRATIONS IN THE TEXT, AND A MAP

VOLUME I



METHUEN & CO. LTD. 36 ESSEX STREET W.C. LONDON

## I dedicate

#### this History of Ethiopia

#### to

#### GENERAL SIR FRANCIS REGINALD WINGATE, BART. G.C.B., G.C.V.O., K.C.M.G., G.B.E., D.S.O., D.C.L., LL.D.

Eye and Ear of the Egyptian Army; Director of Military Intelligence in Egypt and the Sūdān; Sirdar and Governor-General of the Egyptian Sūdān; Member of the Mission to Menyelek II, King of the Kings of Ethiopia; His Majesty's High Commissioner in Egypt, etc.

as a mark of my admiration for his work as

#### SOLDIER, ARABIST AND AUTHOR

and of my gratitude for the ready sympathy and effective help which he gave me, both officially and privately, in carrying out the Missions to Egypt and the Egyptian Sūdān on which I was sent by the Trustees of the British Museum between 1885 and 1914

TT seems certain that classical historians and geographers called L the whole region from India to Egypt, both countries inclusive, by the name of "Ethiopia," and in consequence they regarded all the dark-skinned and black peoples who inhabited it as "Ethiopians." Mention is made of "Eastern" and "Western" Ethiopians, and it is probable that the Easterners were Asiatics, and the Westerners Africans. In the present work, which I have called "A History of Ethiopia," I have made no attempt to describe the history of that large portion of the earth's surface which the Greeks called "Ethiopia," but only of that comparatively small section of it which is to-day named, both by large numbers of Orientals and by Europeans generally, "Abyssinia," and also of the country of Kush, which is now known as "Nubia." "Abyssinia" is a Europeanized form of "Habash," or "Habish," or "Habsha," which is the name of the Arab tribe from Yaman who invaded the country some centuries before the Christian Era; and for nearly two thousand years Orientals have called the country by the name of its ancient invaders. Abyssinians of all classes speak of their country as "Ethiopia," and dislike the Arabic name "Habash." Every king of Abyssinia, from the time of Tasfā 'Īyāsūs Yěkūnō 'Amlak (A.D. 1270-1285) until to-day, has been proud to adopt as his chief title "NEGŪS NAGAST ZA 'ĪTĔYOPĔYĀ," i.e. "King of the kings of Ethiopia."

It is not certain who first gave the name of "Ethiopia" to Abyssinia, but it is clear that the Syrian (?) monks who translated the Greek Bible into Gě'ěz (*i.e.* Ethiopic) identified Kūsh, or Nubia, with Abyssinia, and generally translated the name of Kūsh by "Ethiopia<sup>1</sup>." In the Table of Nations given in Genesis x. 7 the name of Kūsh is transcribed correctly and we have Tíol  $\delta \epsilon X \dot{a}\mu$ . Xoùs, Meopáev,  $\Phi o \vartheta \delta \kappa a \lambda X a \nu \dot{a} a \nu$ . The identification of Kūsh with Abyssinia under the name of Ethiopia, made by the translators of the Ethiopic version of the Bible in the 5th (or 6th) century, has,

<sup>1</sup> In Isaiah xliii. 3 where the Hebrew text mentions Mişiaim and Kūsh, *i.e.* Egypt and Kūsh, the LXX translates these names Αίγυπτον καὶ Αἰθιοπίαν.

for many centuries, been accepted by the Abyssinians. And to this day the Abyssinian in reciting Psalm lxviii (v. 31) says, "Ethiopia shall make her hands reach unto God."

During the preparation of this work I have been driven to the conclusion that the "Ethiopians" whose manners and customs have been so fully described by Herodotus, Diodorus, Strabo, Pliny and others were not Abyssinians at all, but the natives of Upper Nubia and the Island of Meroc, and the negroes and negroid peoples who inhabited the hot, moist lands which extend from Southern Abyssinia to the Equator. It seems to me very doubtful if any of the classical writers ever knew of the existence of the high tableland of Abyssinia, with its wellnigh impassable mountains several thousands of feet in height, and more doubtful still if they were able to describe its physical characteristics, which at best could only be known by a limited number of caravan masters. The hicroglyphic inscriptions of the VIth, XIIth and XVIIIth Dynasties prove that caravans travelled from Egypt to the countries round about the Blue Nile, and to regions much further to the south, but there is no mention in them of any country which can be identified with Abyssinia proper. In fact the Egyptian inscriptions cannot be said to yield any direct information about the real Abyssinia or its peoples, and even the Nubian and Meroitic inscriptions throw very little light upon the history of the period in which they were written. From the cuneiform inscriptions we can expect no information about Abyssinia, though both the Assyrians and the Hebrews knew of the existence of the country of Küsh, and that it lay to the south of Egypt.

We can then only construct a History of Abyssinia out of such materials as are to be found in the country itself: and these, alas I are few and unsatisfactory. There are no inscribed buildings, obelisks, tombs, etc. to help us as in Egypt, for the monoliths at Aksūm, and the rock-hewn temples made by King Lālībalā are uninscribed, and the neolithic monoliths, inscribed and uninscribed, discovered by Father Azats in Ogaden, Soddo and Guerāguē have, up to the present, yielded no historical information. And it is unlikely that they will do so, even if, or when, the symbols and scratchings on them are deciphered. Moreover, they are probably the work of Arabs. The only old buildings in Abyssinia are the

church, which serves as a Cathedral, at Aksūm, which was restored by the Portuguese in the 16th century, and the half-ruined fortress and palace which were built at Gondar by 'Īyāsū II. Nearly every other building has been completely destroyed either by the Abyssinians themselves during the wars which the "kings" of the various provinces waged against each other, or by the Arabs who, under the redoubtable Grāñ, the "Left-handed," burned nearly all the churches, monasteries, palaces and houses in the country. The only trustworthy historical inscriptions dealing with Abyssinia which have come down to us are those which were written in Greek during the reigns of Ptolemy III, Ptolemy IV and Zōscalēs(?), and the great trilingual inscription in Greek, Sabaean and Ethiopic which was discovered by the German Aksūm-Expedition, and has been published with such success by Dr E. Littmann, its Director.

The names of several of the kings who reigned at Aksūm during the early centuries of the Christian Era have been found on coins and deciphered by Schlumberger, Hill, Littmann, Kammerer and Anzani, but the places of some of them in the King List have not been ascertained, and they supply no general historical information.

Ultimately we are driven to construct a history of Ethiopia or Abyssinia from the Royal Chronicles and chronological works which have been compiled at various times by native authors, and are to be found in manuscript in the great National Libraries in London, Oxford, Paris, Rome and Berlin, and in the small libraries of university towns on the Continent. The texts of most of these have been published, with translations, by Basset, Perruchon, Halévy, Guidi, Conti Rossini, Marcel Cohen, Conzelman, Littmann, Esteves de Pereira, Weld Blundell and others, and these are the main sources from which the history of Abyssinia from the middle of the 13th century downwards is derived. Although these Chronicles are regarded everywhere in Abyssinia as the supreme and final authorities for the history of the country, it is impossible to accept them as historical documents in the true sense of the word. In some of them the kings of Abyssinia are said to be descended from Solomon, son of David, king of Israel, by Māķeda, the Queen of Sheba. In others we are told that the first king of Abyssinia was Aithiopis, the son of Ham, the son of Noah, and in others the progenitor of the kings of the country is declared to have been

Adam. Chronicler after chronicler has repeated these legends, and they are firmly believed in by the literati at the present day. As to the "Oueen of Sheba" it is very likely that some enterprising "queen of the South" did make a journey to Jerusalem and interview Solomon, but it is far more likely to have been a queen of some part of Yaman or Hadramawt, than the queen of a region on the western shore of the Red Sea. The facts of history suggest that at the time when Solomon was reigning, about B.C. 970, the natives of the country which we now call Abyssinia were savages. The Habasha tribe from Yaman were the first to introduce civilization into the country, as Conti Rossini and Littmann have shown. and the story of a queen who went to Jerusalem probably entered the country with them. There is also the possibility that the story was borrowed from the Jews, who had settled themselves as merchants in Abyssinia some centuries before the Christian Era, and whose writings are full of stories of the greatness and wisdom of Solomon. There is no doubt that a grain of historical fact underlies the legend, but it is now quite impossible to separate it. from the accretions in which it is buried.

The Chronicles also tell us that Aksum was founded by Solomon, or by his son 'Ebna El-Hakīm, i.e. Menyelek I, but it is certain that such was not the case, for the first mention we have of the city (μητρόπολις των Αύξωμιτων) occurs in the Periplus (see Muller, Geographi graeci, tom. I) and the facts of history show that it was not founded until the 1st century of our Era. The truth is that the Abyssinians know nothing about the true history of their country in pre-Christian times. They have always had a passionate desire to be considered a very ancient nation, and the vivid imagination of their scribes has borrowed the traditions of historical facts preserved by the Semites, i.e. Yamanites, Himyarites, Hebrews, etc., and modified them to suit the aspirations of their fellowcountrymen. They possessed no lists of the pre-Christian kings of Abyssinia, because no Abyssinian "kingdom" existed before the time of Za-Hekle HATA: whose name probably appears in the Periplus under the form of Zoskales, Zworkans (Müller, Geographi graeci, tom. I. p. 26). And the first "King of the kings of Ethiopia" known to us is Yekūnō 'Amlāk (A.D. 1270-1285), who brought the whole country under his rule.

The history of Abyssinia during the Christian Era, as presented by chroniclers and scribes, until we come to the second half of the 13th century, is, to say the least of it, incomplete and, in some respects, is wholly untrustworthy. It is however only fair to say that this is due to the fact that whatever King Lists or chronological works may have existed at Aksum, and in the great monasteries in the south, were nearly all burnt or otherwise destroyed before Yekūnō 'Amlāk ascended the throne. During his reign literary activity began in Abyssinia, but it is the sad fact that no Ethiopic manuscript older than the 14th century is known to exist. It is possible that the six MSS. specially mentioned by Zotenberg in the "Avertissement" to his Catalogue des MSS. Éthiopiens, Paris, 1877, may belong to the 14th century, but Wright and others doubted it, and with good reason. The oldest dated Ethiopic MS. in England is in the British Museum (Oriental No. 719) and it contains the History of King Lālībalā Gabra Maskal. It was written by an admirer, or perhaps, disciple, of this king called 'Abbā 'Amhā, who intended it to be preserved in the monastery of Golgotha, and was subsequently given to the church there by King Zar'a Yā'kōb, or Constantine I, who began to reign in 1434. Nearly all the Ethiopic MSS. extant belong to the 17th, 18th and 19th centuries, and it is probable that the King Lists found in them and the misstatements of historical facts are derived from the works of Arab and Coptic Christian writers.

In the Chronicles and other native works we are told that Christianity was introduced into Abyssinia by the Apostle Thomas, and by Ferēmenāţōs (Frumentius) and his brother Aedesius who taught 'Ělā-'Azguāguā, the son of 'Ělā-'Alādā, and converted the Abyssinians, and 'Abrehā and 'Aṣbehā, are stated by many Abyssinian writers to have been the first two Christian kings of their country. Now the Apostle Matthew laboured in various places, but there is no evidence that he ever went to Abyssinia. In some form or other the story of Frumentius and Aedesius is probably true, but the extent and effect of their missionary labours are greatly exaggerated. The inscriptions discovered by Littmann prove, in my opinion, beyond all doubt, that the first king who adopted Christianity as the National Religion of Abyssinia was 'Ēzānā, a mighty warrior, and the greatest of all the kings of

Aksūm, who reigned in the second quarter of the 4th century. These inscriptions show that 'Ezānā abandoned the symbols of his pagan gods in his later inscriptions, and adopted the Cross, and became a worshipper of the One God of Heaven, Who had given him the victory and made him king of all the countries from Aksum to the Equator, and from the Nile to Arabia inclusive. He followed the example of Constantine and made Christianity the official religion of his country, because it was politically and commercially expedient. The arguments which Littmann has adduced in proof of this fact appear to me to be unansweiable. But when we turn to the native Chronicles we find no mention of this great and far-reaching act of 'Ezānā, and their writers repeat ad nauseam the names of 'Abrehā and 'Asbehā as the introducers of Christianity into Abyssinia. Further, in the Chronicle published by Basset we are told that these kings "builded Aksum," whilst other Chronicles claim that it was "builded" by Menyelek I, about fifteen hundred years earlier. Contradictions, anachronisms and confounding of the names of persons and places are common in works dealing with history and chronology, and prove that their authors and copyists lacked the ability to write history as we understand it. Much confusion has been caused by the mistakes made in copying by ignorant and sleepy and careless scribes, and the similarity of some of the letters which are used as numerals has given rise to many mistakes in making calculations. In a carelessly written manuscript it is often difficult to distinguish between 26 and 27 and between 28 and 220, and 260, and between a 30 and 19 40.

The reader who will take the trouble to examine the Manuscripts of the lists of kings given on pp. 204 f. of this book will see that it is impossible to reconcile their statements, and it seems to me that they represent the attempts made by ancient scribes to include in one list all the names of the "kings" of the great provinces of Abyssinia known to them. These lists have been the despair of every scholar who has tried to build up a scheme of Abyssinian chronology, and among those who have failed in their efforts to do this is my friend Mr C. F. Rey, the distinguished traveller in Abyssinia. When writing his recently published work (In the Country of the Blue Nile, London, 1927) he decided to give

in it a list of the "kings of Ethiopia," and he wrote to H. E. Rās Tafarī and asked him to supply him with one. His Highness caused a list of the "Ethiopian kings and the history of the Ethiopian Kings of kings (Emperors)" to be made, and forwarded to him, and a translation of it is given by Mr Rey in his Appendix A. Now as this list was drawn up by Rās Tafarī's orders we may fairly assume that the task of compilation was committed to the most competent scholars and scribes in Adīs Ababa, and we may be excused if we further assume that it represents the considered opinions of the Government officials in Abyssinia about the names of the kings, and the order of their succession, and the lengths of their reigns. In any case this King List must be briefly examined here, for it contains some startling statements. The list begins with A.M. 970 (B.C. 4530) and ends with 7279 = AD. 1787, and is divided into eleven sections, thus:

	Dynasty of	No. of kings A.M.	BC.
1.	Ori, or Aram	21 kings 970–2256	4530-3244
	The kings between the Flood and the Fall of the Tower of Babel	[not stated] 2256–2787	3244-2713
2.	Kam	25 kings 2787–3515	2713-1985
3.	Agdazyan (Joktan)	52 kings 3515–4518	1985-982
4.	Menyelek I	67 kings 4518–5500	982–A.D. 9
5.	?	35 kings 5500–5806	A.D. 9-306
6.	? [Christians]	32 kings 5806–5993	306-493
7.	Kalēb	27 kings 5993–6420	493-920
8.	Zāgwē	11 kings 6420–6753	920-1253
9.	Yekūnō 'Amlāk	23 kings 6753–7000	1253-1500
10.	Lebna Dengel	3 kings 7000–7055	15001555
II.	Gondar	18 kings 7055–7279	1555-1787
	Total	314 (not 312) kings in	
		the average le	-
		reigns being a	a little over

98 kings reigned over Ethiopia before Menyelek I. 165 kings reigned over Ethiopia before the birth of Christ.

20 years, which is too high.

231 (not 230) kings reigned over Ethiopia before the reign of Pazena Ezana. (No. 32 of Dynasty VI.)

About 20 kings ('Īyāsū Ba'āla Ṣegāb to Lidj 'Īyāsū) reigned over Ethiopia from 1787 to 1916, but these are not mentioned in the new King List.

I have compared the King List published by Mr Rey with the King Lists given in the manuscripts in the British Museum and in the Bodkian, and it differs greatly from them. We may note:

I. Adam is no longer claimed to have been the great ancestor of the kings of Ethiopia, and the first king whose name is given in it is ORI, who is identified with ARAM, the son of Shem (Genesis x. 22). Thus it is clear that the modern Abyssinians prefer to regard themselves as the descendants of Shem and not Ham, because "The Will of God decreed sovereignty for the seed of Shem, and slavery for the seed of Ham" (KEBRA NAGAST, Chap. 74).

II. The names of the kings who reigned during the period of 531 years between the Flood and the fall of the Tower of Babel are not given. The older King Lists and other works state that these kings were pagans and idolators and worshippers of the "serpent," and apparently they are not considered to be worthy of being mentioned by name.

III. Twenty-five of the kings who reigned after the fall of the Tower of Babel are said to have been of the "tribe of Kam"; now Kam is clearly the Egyptian Kam  $\longrightarrow \& @$ , *i.e.* Egypt, and many of the Kamite kings have names which are of Egyptian origin, *e.g.* Horkam = Her-kam, Amen, Ramenpahte = Men-pekhti-Ra.

IV. The 52 kings of the third group are said to be the descendants of Joktan (Yokțān), the son of Eber (Genesis x. 25), but judging by their names many of them were Egyptians!

V. The 35 kings who reigned during the first three centuries of our Era are said to have been "Christianized" by the Apostle Matthew. But, according to the *Gadla Hawaryât* Matthew never preached in Ethiopia, and he was beheaded in Parthia. (See also Lipsius, *Apostelgeschichte*, Vol. II, Pt. 2, p. 129.) In the next section of this King List it is distinctly stated that Christianity was introduced into Ethiopia by Abbā Salāmā, or Frumentius, A.D. 327. And the eunuch Djān Darabā, whom Philip baptized (Acts viii. 27),

if he taught at all, taught at Napata or Meroc. Thus the new King List contradicts itself.

A remarkable feature of the new King List is the inclusion in it of the names of kings of Mesopotamia, Egypt and Nubia. Thus in Section I we have the name Nimroud (No. XII), Seneferou and Assa. NIMROUD is, of course, Nimrod, SENEFEROU is Seneferu  $\iint \bigcirc \bigcirc$ , who raided the Sūdān, and ASSA is  $\iint \bigcirc \bigcirc \bigcirc$  (Vth Dynasty), whose officer Baurtet brought back to Egypt a pygmy from the Land of the Spirits. Among the kings descended from Joktan is AMEN ASRO, *i.e.* Asru-meri-Amen  $\iint \bigcirc \bigcirc \bigcirc \bigcirc \bigcirc$ , a name borne by four kings of the XIIth Dynasty, and the names of several of the HIGH PRIESTS OF AMEN, who styled themselves kings of all Egypt, viz.:

No. 43.	HERHOR	= Her-Her 🏯 🕅 🖄.
No. 45.	PINOTSEM I	= Pai-netchem $\mathcal{K} \setminus 0$ .
No. 46.		= Pai-netchem $\mathcal{K} = 1$
No. 47.	MASAIIERTA	= Masaharta 影中口 1.
No. 48.	Ramenkoperm	= Menkheperrā o
No. 52.	Makeda	= Maāt-ka-Rā $O$

Among the names of the descendants of Menyelek I we find AMEN HOTEP (Amen-hetep), RAMISSU (Rameses), SABAKA and SABAKON (Shabaka), ERDA AMEN (Rut-Amen), NUATMEAWN (Tanutamen), PIYANKIHI (Piānkhi), ASPURTA (Aspelta), HAR-SIATAW (Hersatef), NASTASSANAN (Nastasen), WUHA ABRA (Uaḥabrā), PSEMIT (Psammetichus), TARAKOS (Tirhāķāh), APRAS (Apries), and TUTIMHEB (Teḥuṭi-em-heb). None of these names of kings of Egypt and Napata appears in the King Lists which have been published from the Ethiopic MSS. in our Libraries, and it would be interesting to know why they were inserted in the new King List, and on what or whose authority. It seems to me that some of the native scribes have been reading a modern European

b

History of Egypt, and that they have incorporated in their King Lists the names of some of the kings of Egypt who laid Nubia and other parts of the Sūdān under tribute, and the names of the priest kings and Nubian kings of Napata and Meroe. The native name of every king of Abyssinia has a meaning, but if the names of the kings of Egypt which the scribes have taken from a European book were translated into Ethiopic letters they would be absolutely meaningless.

The new King List however emphasizes and proves one very important fact concerning the history of Abyssinia, viz. that no native king or Rās before Yekūnō 'Amlāk was able to call himself truthfully "King of the kings of Ethiopia." And before that date almost all the kings of Abyssinia were of Asiatic origin, and the descendants of Southern or Northern Semites. The facts of history show that the Abyssinians borrowed everything of importance from the nations round about them. Their oldest civilization they owed to the Himyarites and Yamanites, and their language is closely allied to that of the peoples in the south of the Arabian Peninsula. The Hebrews from Palestine taught them the arts of commerce and something of the Religion and Law of Jahweh. The Abyssinians proclaim passionately their relationship to the Hebrew Patriarch, and probably for centuries before the Birth of Christ, Jerusalem was a place of pilgrimage to them, as Mecca is to the Muslim. The KEBRA NAGAST describes the stealing of the Ark of the Covenant from Jerusalem by Menvelek I as a glorious and patriotic act, and the introduction of the Law and worship of Jahweh into Abyssinia as a blessing bestowed on the country by Almighty God. The Küshites (Nubians) passed on to the Abyssinians much which they themselves had learned from their Egyptian conquerors, and in the early centuries of the Christian Era the Greek merchants who traded with the merchants of Aksum by way of Adulis taught them how to increase their wealth, and to raise their standard of living. But after 'Ezana had made Christianity the official religion of his country, the Abyssinians were unable to found a Church for themselves, and it was to the Jacobite Church of Alexandria that they looked for their Abūna or spiritual head, and their dogmas, liturgies, church equipment, etc. The wonderful rock-hewn churches of Lalībalā were the work not of Abyssinians,

but of Egyptian and Syrian artificers which he brought from Egypt and Jerusalem. The old bridge over the Blue Nile at Agam Deldi was built by the Portuguese, as were many important forts, churches and palaces throughout the country. There is no native art, no sculpture, no painting, for sculptured figures are not allowed in churches; and the paintings of the Virgin and Saints which are hung on the walls are debased copies of those which were made by the monk artist Branca Leone. And practically speaking there is no native literature, for the greater part of it consists of translations of Arabic and Coptic works. Even the syllabary is derived from the Himyaritic alphabet, and the numerals are letters of the Greek alphabet. The debt which the Abyssinians owe to the Jesuit Fathers, whom they persecuted and murdered or expelled, has never been adequately recognized. These able and devoted men taught them not only the Way of Christ, but morals and manners. A true and full account of their labours has not, as far as I know, ever been published, and I regret that exigencies of space have prevented my giving in this book summaries of the documents in Spanish, Portuguese and Italian which Beccari has printed in the fifteen volumes of his great work, Rerum aethiopicarum scriptores inediti. Rome, 1905-1914.

A word or two may now be said about the present work. The idea of writing it was first suggested to me by His Highness Rās Makonnen, or Makuannen, nephew of Menyelek II, in 1905, when one Sunday in July he came with his suite, accompanied by Sir John Harrington, H.B.M.'s Consul-General in Abyssinia, to inspect the Ethiopic manuscripts and the Egyptian antiquities preserved in the museum of Sir Henry Bruce Meux, Bart., and Lady Meux at Theobald's Park, Waltham Cross. He examined with the greatest interest the facsimile editions of Ethiopic MSS. which Lady Meux had printed at her private expense, and then he suggested to me as the editor and translator of the Meux MSS. that I should write a History of Ethiopia from the time of Adam to the present day. Sir John Harrington acted as interpreter, and through him the Ras told me that he would pay for printing the work, provided that he could have an unlimited number of copies of it in Abyssinia. He said that he intended to establish a printing press at Adis Ababa, and that he would print editions of all the

xvii

works used in the churches and monasteries of his country. Before leaving Theobald's Park he begged Lady Meux to publish the *Life and Muracles of Takla Hāymānöt*, the premier saint of Abyssinia, and stablisher, or perhaps more correctly, the founder of the so-called "Solomonic line of kings" of that country; she promised to do so, and in due course the work appeared<sup>1</sup>, and was dedicated to him. His plans for the revival of literary activity in Abyssinia did not materialize for he died in March 1906.

In this book I have attempted to give the principal facts of the history of Abyssinia, both legendary and real, as they are found in the native legends and in chronicles and chronological compilations, the texts of many of which have been published by European scholars. Real history begins with the founding of the kingdom of Aksūm, either in the first century B.C. or the first century A.D. For the history of the first four centuries of our Era the volumes of the official Report of the Deutsche Aksum-Expedition by Littmann and T. von Lupke are invaluable. The new texts are very important, and Littmann's deductions from them throw an entirely new light on the manner in which Christianity was introduced into Abyssinia. And thanks to von Lupke we now have, for the first time, accurate drawings of the monoliths of Aksum, A cloud, more or less dense, obscures the history of Abyssinia for several centuries, and comparatively little is known of the Zāgwē who were the rulers of the country from the beginning of the 10th to the end of the first half of the 13th century. From that time to the present day, thanks to the Chronicles which we possess, the acts of the individual kings of the kings of Ethiopia are tolerably well known. I have made the summaries of the reigns given herein chiefly from the editions of the texts published by Guidi, the veteran scholar, whose knowledge of Ethiopic and Amharic is unrivalled, by Conti Rossini, who has travelled extensively in Abyssinia and is our first authority on the dialects of the country, both ancient and modern, by Littmann, Director of the German

<sup>1</sup> The Life and Muracles of Takla Hāymānōt in the version of Dabra Lībānōs, and The Book of the Riches of Kungs, the Ethiopic texts edited from Brit. Muss Orient. No. 728 with English translations, to which is added an English translation of the Waldebbān version, by E. A. Wallis Budge. With 165 coloured plates. Privately printed for Lady Meux. 2 vols. folio. London, 1906.

ŧ

Expedition to Aksūm, by Weld Blundell, editor and translator of a section of the Royal Chronicle, by Basset, Perruchon, Conzelman, Pereira and others My narrative stops at 1916, the year of the accession to the throne of Queen Zawādītu.

The inclusion of a section on the history of Nubia seemed to me to be very necessary, for the Egyptian hieroglyphic inscriptions show that the Nubrans traded with the countries of Southern Abyssinia in the time of the Old Kingdom of Egypt, and the Nubian inscriptions of a later date throw much light on the trade which was carried on between Egypt and Nubia and the countries round about the Blue Nile and the countries to the south and south-east. The excavations made by Garstang at Merce, and by Griffith at Marawi and Faras, and by the Americans at Karmah and on the pyramid fields of Napata and Merce have yielded very important results, and supplied much new information about the later native kingdoms of Napata and Meroe, and the famous Candace Queens. I have dispensed with footnotes throughout the book, because frequent references to the same book or books become tedious and distract the reader's attention. But I have mentioned all "key" texts and authorities within parentheses in the narrative, and in respect of the others, the Bibliography on pp. 631-644 will assist the reader.

The Abyssinians are as ignorant about the names and order of their early kings as they are about their early history, and I have found it impossible to harmonize the lists given in the various manuscripts, for they differ seriously, even about the forms of their names. It is clear that they are incomplete, and that the scribes who compiled them had no authentic lists from which to copy. And the list recently made, which Mr Rey has published, only adds to our difficulties.

The study of Abyssinian history from the time of Yekūnō 'Amlāk to the present day shows that the Kings of the kings of Abyssinia never made any attempt to create a continuous and settled form of government. The acts of each king were dictated by the necessities of the moment and by his personal wishes. The heads of the various provinces of the country fought and plundered each other's territory with impunity, and they only yielded complete obedience to the king when they were convinced that his army was

strong enough to crush them. Thus it came about that no uniform system of taxation existed in the country, and the improvement of commerce, and the education of the people generally, were things never contemplated seriously by the king's government. Kings were content to let the ancient customs of the country prevail. and they made no attempt to control them or change them, unless it suited their personal convenience. But the kings of Abyssinia were never apathetic in the matter of their religion, and with very few exceptions they were whole-hearted and loyal supporters of their National Church, the creed and dogmas and liturgies of which are derived from those of the ancient Jacobite Church of Alexandria. The tenacity with which the Abyssinians have clung to Christianity. in spite of invasions, wars with Arabs, Turks and the Negroid peoples, intertribal wars, famine and plague, and hostile external and internal influences, for nearly sixteen hundred years, must evoke our admiration. I do not suggest that "black magic," witchcraft and demonology, and the practices connected with the cult of superstitious rites and ceremonics have ceased to exist in Abyssinia, far from it l but it is certain that they do not hold the dominant positions in the minds of all the natives which they held formerly.

In this book I have made no attempt to discuss the character of the Abyssinian, and the future of his country politically. These matters can only be dealt with satisfactorily by those who have travelled in the country, and by those representatives of the Great Powers who have resided in Abyssinia for several years. But I may say that I have met many Abyssinians, priests and others, in Cairo, Palestine and Syria, and have found them courteous and kindly and even quixotic in their ideas and in the treatment of their neighbours. The Abyssinian has only been studied satisfactorily by those who, like Mr Weld Blundell and Mr C. F. Rey, have travelled for months at a time through his country. My own small experience showed me that the Abyssinian has a good conceit of himself, and that he considers himself in no wise inferior to the European! Did not King John IV "smash" the Egyptians in 1875 and 1876, and did not Menyelek II destroy four Italian armies at Adua in 1896? "Give us guns," one said to me, "and we will take India, and kill all the heathen dogs in that devil-ridden country."

3

The Abyssinians are brave and fearless, and they make better soldiers than tradesmen; they love fighting both with lethal weapons, and with their tongues-in the Law Courts ! A man will spend money on litigation, and starve himself to be able to do so. The Abyssinian is slow to trust the European, and he is wholly suspicious of him, but is that to be wondered at when he looks about him and sees how much of his country has been annexed by the Great Powers, which have always professed the greatest friendship for him and interest in his welfare? The truth is that the ancestors of the Abyssinian, both pagan and Christian, lived by fighting and the pillaging of caravans for many centuries, and he is more fitted, both physically and mentally, for a soldier than for any other profession. Though kind to his wife and family, and generous to those in want, he is callous to the sufferings of both animals and men. The sight of the butcheries and atrocities committed by the victorious Abyssinians at Matammah in 1875, and the tortures inflicted on the wounded when the town fell into their hands. horrified even the Negroes who were in their train. It was the butcheries which went on daily under his very eyes that drove Bruce out of Abyssinia.

The future position of Abyssinia no thoughtful writer would dare to predict. The country is exceedingly fertile, and its natural resources are great. All that is required to make her prosperous is a strong, honest government in the capital, and money. But where is the money to come from ? The Abyssinian will never allow the foreigner to be master in his country, for independence is more to him than life itself. It was only when Theodore realized that General Napier intended to restrain his liberty, and to make him a prisoner, that he destroyed himself. The Abyssinians cannot find money enough to build railways and make roads, and do all the things that are absolutely necessary for the development of commercial enterprises on an adequate scale as things now are, and if England or France or Italy offered money for these purposes, the offer would be at once regarded as an attempt to buy the country from its legitimate owners. The shy and suspicious native has no belief in the promises and pledges that have been so often made by European Powers that they will respect the independence of the country, for he has seen far too many of them broken. And he

cannot get the necessary moneys from commercial syndicates, for they would demand securities which the Abyssinians are unable to give. The real remedy lies with the Abyssinians themselves, for if the taxes were assessed justly, and collected honestly and paid into the Exchequer, and the Customs dues were treated in the same way, competent authorities state that the revenue would be amply sufficient to inaugurate and carry out all the reforms necessary for the commercial, intellectual and spiritual development of the high-spirited and brave people which the Abyssinians certainly are. One thing is certain. Abyssinia can never maintain her independence, and take her rightful place among the civilized nations of the East, unless her rulers adopt the methods of government and the systems of administration which are in use among neighbouring nations. Her enlightened Regent Ras Tafarī is well aware of this fact, and all true friends of Abyssinia must hope that the reforms which he is contemplating may one day be effected in their entirety and that his constant efforts to increase the prosperity and well-being of his people may be ultimately crowned with success.

In connection with the illustrations given in this work my thanks are due to the Trustees of the British Museum for permission to photograph a number of vignettes in certain Ethiopic MSS. and to reproduce the scenes in the temple of Rameses II at Bet al-Wali in Nubia; to the Right Hon. the Earl of Elgin, C.M.G., for a photograph of the portrait of James Bruce of Kinnaird, preserved at Broomhall; to Major-General, the Lord Edward Gleichen, K.C.V.O., for permission to reproduce plates in his book With the Mission to Menelik, 1897, London, 1898; to General Sir Francis Wingate, Bart., for permission to reproduce the scene of the funeral of King John IV from the native picture in his possession; to Mr C. F. Rey, F.R.G.S., for permission to reproduce plates from his book Unconquered Abyssinia, London, 1923; to the Proprietors of the Illustrated London News for permission to reproduce some of the drawings of Mr William Simpson, the artist who accompanied the British Expedition to Abyssinia; to Mr E. R. D. Maclagan, C.B.E., Director of the Victoria and Albert Museum, for a photograph of the gold chalice presented to the Church of Kueskuām by Īyāsū I and his Queen Berhān Mogasa;

to Dr G. F. Hill, Keeper of Coins and Medals in the British Museum, for a set of casts of the moneys coined by Menyelek II; and to H. H. Rās Makonnen, Dr Dillmann, Dr Wright and Prof. Dr Ignazio Guidi for the photographs from which the reproductions given in this book were made. I am further indebted to the official Report of the *Deutsche Aksum-Expedition* by Littmann and von Lupke for drawings of the monoliths at Aksūm, etc., and the complete texts of the great trilingual inscription of 'Ēzānā, which had been inadequately published by Bent and D. H. Muller. The drawings of the rock-hewn churches of Lālībalā made by Raffray fifty years ago are still the best presentment of these wonderful works available, and I have reproduced several of them from his publications on Abyssinia.

My thanks are due too to the proof-readers of the Cambridge University Press, whose eyes are like those of the god who presided over the Scales of Judgement in the Hall of Osiris, for they travel over the written sheets and detect unerringly the mistake which the writer has made "with his finger," from the misplaced or wronglyturned comma to the false concord and omitted word. The variations in the spelling of proper names observable here and there in this book are due to no oversight on their part, but to the authorities whom I have been obliged to quote because the native texts were not available. The alphabetical arrangement of the 8500 slips of the Index I owe to the kindness of Miss Evelyn Reed. It is hoped that the appearance of this History may lead to an increased study of Abyssinia, and of the religion, and manner and customs of one of the oldest Christian nations in the East.

E. A. WALLIS BUDGE

London 48 Bloomsbury Street Bedford Square

May 12, 1928

•

\*

# CONTENTS

# NUBIA

						PAGE
Preface ,	•				•	vii
History of Nubia under the Pharaohs	•					r
The Nubian Conquest of Egypt .	•	•		•	•	27
The Dynasty of Nubian Kings in Eg	ypt	•	•		•	33
The later Nubian Kings of Napata	•	•		•	•	39
The Stele of Sameriamen Hersatef		•		•	•	45
The Stele of Pānkh Aluru	•	•		,	•	48
The Stele of Nastasen	•	•	•	•	•	48
Nubia in the Ptolemarc Period .	•	٠	•	•		52
The Kingdom of Meroe	•	•	•	•	,	56
Classical writers on Nubia and Meroe	•	•	•	•	•	62
Nubian and the Merortic Writings.	•	•	٠	•	•	78
The Excavations of Meroë	•	٠	•	•	•	79
Meroitic Religion	•	•	•	•	•	82
Nubia under the Romans	•	•	•	•	•	99
Nubia under the Arabs	•	•	•	•	•	103
Christianity in Nubia	٠	٠	•	•	•	111
The Inscription of Silco	•	•	•	•	•	114
ABYSSIN	IIA					
Habesh, Habashat			•	•		120
The Country		•				122
The Area	•	•				122
Divisions of Abyssinia						123
Configuration of the Country	•	•		•		125
The Lakes of Abyssinia	•			•	•	128
Population and the Pcople	•					129
Trees and Vegetation, Wild animals	•		•			132
Birds, Crops, Reptiles and Insects .		•	•	•	•	133
Railways and Trade		•	•	•		134
Money	•		•	•	•	135
t XXV						

XXV

# CONTENTS

									PAGE
The Abyssinian Calenda	ar	•	•	•		•	•	•	138
Climate	•	•	•	•		•	•	•	141
The Religions of the Ab	oyssin	ians	•	•		•	•	•	142
The Rock-hewn Church	es of	Lālīb	alā I	I (or	III ?)	•	•	•	164
The History of Abyssin	ia; G	enera	i Rei	marks	8			•	178
Antediluvian Period	•	•	•	•	•	•	•	•	187
Patriarchal Period .		•	•	•	•	•		•	190
The Visit of the Queen	of Sh	eba t	o Sol	omor	1	•			194
The Abyssinian King L	ists	•		•		•	••		204
The Zāgwē	•	•	•			•	•		213
The Legendary History	of A	byssi	nia						220
How 'Ebna Hakim stole				e Cov	enant	:.			224
The Reign of 'Ĕbna Ḥa	kīm	•	•			•			227
Greek Inscription of Pto	olemy	III	•	•		•			233
The Kings from Bazen	to 'Al	orehā	and	'Aşbē	ehā.				234
Stele of Adulis									240
Ézānā of Halēn 🛛 .	•	•		•					242
Inscriptions of 'Ēzānā	•	•		•	•	•			245
'Al-'Āmēdā	•	•		•					259
'Ella 'Aşbehā		•	•		•	•			261
Bēta 'Esrā'ēl	•	•	•			•	•		264
Gabra Maskal .	•		•	•					265
The Period from about	A.D. 6	00-9	70				•	•	269
The Reign of 'Armāh			•	•					270
The Zagwe Kings .									277
The Reign of Lalībala									279
Na'akueto La'ab .	•				•				283
Yekūnō 'Amlāk .									285
Yagbe'ā Şeyōn and his	five s	ons							287
Wedem 'Ar'ād		,							287
'Āmda Şeyōn I .	•	•				•			288
Newāya Krestōs Sayfa	'Ar'ed	1.					•		298
Newāya Māryām Wede			•	•			•		299
Dāwīt (David) I					•		,		300
Tewoderos (Theodore)	I	•	•			•	•		301
Yeshak (Isaac)		•	•	•					301
'Endreyās (Andreas)				•			•		303
								•	2-2

xxvi

# CONTENTS

							PAGE
Takla Māryām (Hezba Nāñ) .	•						303
Sarwē Īyāsūs (Meḥreka Nāfi).	•	•	•		•	•	303
'Āmda Īyāsūs (Badel-Nāň) .	•	•	•	•			303
Zar'a Yā'ķōb (Constantine I) .	•	•	•	•	•	•	304
Ba'eda Māryām (Cyriacus) 🔒 .		•	•	•			312
'Eskender (Constantine II)	•			•		•	320
'Āmda Ṣeyōn II	٠	•					323
Nā'ōd 'Anbasā Bazar .		•	•			•	323
Lebna Dengel Dāwīt (David) II			•	•	•		325

# LIST OF ILLUSTRATIONS

## PLATES

Her Imperial Majesty Zawadītū. (Reproduced by permission	
from Rey, Unconquered Abyssinia, London, 1923) Frontis	piece
Facing	r page
The Painted bas-reliefs at Bet al-Wali—Rameses II charging	
the Nubians and receiving tribute	24
Ruins of a mud-brick temple of Tirhākāh at Samna	34
A typical village in Southern Abyssinia	б4
View of the village of Kassām near Fāzôglī. (Reproduced	
from Russegger, Ressen, Plate 20)	64
The Foitress of Kasala	74
The smaller Egypto-Romano temple at Nagaa	74
Ptolemy's map of Egypt and Ethiopia	120
Abyssinian mountains with "Ambās" near Adua	122
View of the flat-topped mountains of Şaka and Ambās in the	
country of the 'Agāw	122
A native of the Eastern Desert drawing water from a well .	126
The reed-raft used by the Abyssinians on Lake Sana	128
An Abyssinian warrior armed for the fight	132
Coins of Menyelek II	136
St Luke painting the portraits of Chuist and the Virgin Mary	148
The Lord Christ	150
The Temptation of Christ in the Desert ,	154
The Annunciation	154
John the Baptist baptizing our Lord in the Jordan	156
Taking down the body of our Lord from the Cross	156
St Michael the Archangel, the "Angel of the Face"	158
The Coptic Church at ADUA	160
The Church at Aksūm, commonly called the "Cathedral" .	160
Exterior of the monolithic Church dedicated to the Saviour	
of the World	168
Exterior of the monolithic Church dedicated to the Lord	
Emmanuel,	168
xxviii	

# LIST OF ILLUSTRATIONS

F	acing	g page
Bas-relief in the monolithic Church dedicated to St Michael	el	
and Golgotha		172
Exterior of the monolithic Church dedicated to St George		174
Exterior of the monolithic Church dedicated to Abb	a	
Lībānōs		174
TAAKHA MĀRVĀM as seen from the higher ground .		176
Abba Gregory, the Abyssinian, the teacher of Ludolf .		180
Hiob Ludolf, the Father of Ethiopic studies in Europe .		182
James Bruce of Kinnaird, the great African traveller .		184
Christian Friedrich August Dillmann	•	186
A service held outside a Church in Abyssinia on a day	of	
festival		242

# ILLUSTRATIONS IN THE TEXT

				PAGE
Granite Ram, sacred to Amen. Found at Jabal E	Bar	kal	•	21
Stele of King Aspelta				42
Sepulchral Stele of a prince of Meroe, with an in	sci	iption	in	
the Merostic character	•		•	76
Tablet for offerings, with an inscription in the	he	Meron	tic	
character				77
Scene from the large temple at Nagaa				85
A priest offering incense to Arkenkherel, a king of	of ]	Meroe		86
Amani-Shakhatē, Queen of Meroe		•		87
Portrait of Amani-Shakhatë, Queen of Meroe	•			88
Gold armlet from a pyramid at Meroe				89
Gold hinged-armlet from a pyramid at Meroe				90
Head of Dionysos	•			90
A king of Meroe (Neb-maāt-Rā)				93
A god worshipped at Nagaa (Jupiter Sarapis?)	•	•		94
A king of Meroe adoring a hawk-headed crocodi	le		•	95
The ram-headed god Khnemu		•	•	97
Winged hawk-headed lion			•	97
A lion-headed god	•		•	97
Rā(?) riding upon a winged, woman-headed lion				98
xxix				

# LIST OF ILLUSTRATIONS

					Page
The Vulture-goddess tearing an enemy .		•			98
The king riding an elephant		•			98
The god Bes playing a harp before a lion		•	•		99
A king of Merce receiving a bow and arrow	from	a go	d		101
The tomb of the Mahdī at Ummdurmān					III
Drawings from the TOPOGRAPHIA of Cosm	nas, a	n Eg	yptia	n	
monk					I 24
Plan of the monolithic Church of the Saviou					169

4

# A HISTORY OF ETHIOPIA

## NUBIA

THOUGH the country of Ethiopia is frequently mentioned by classical writers, Homer, Herodotus, Strabo, Diodorus, Pliny and others, and though each speaks as if its situation were well known, none of the information which they supply enables us to describe its extent or to say exactly where its boundaries began and where they ended. Homer speaks (*Odyssey*, I. 23) of

The Ethiopians, utmost of mankind, These eastward situate, those towards the west<sup>1</sup>,

and he tells us (Iliad, 1. 423) that

For to the banks of the Oceanus, Where Ethiopia holds a feast to Jove, He journey'd yesterday<sup>2</sup>.

These extracts only show that Homer thought that there were eastern and western Ethiopians, that they were a "blameless" people, and that their country lay near the Ocean, and presumably far to the south of the land of the Greeks. Herodotus (B.C. 484-425?) says (III. 114) that the country called "Ethiopia,"  $\dot{\eta}$  Aldumia, lies "where the south declines towards the setting sun," and that it is "the last inhabited land in that direction." He goes on to say that there is much gold there, and many elephants, and all sorts of wild trees and ebony, and that the men are taller, handsomer, and longer lived than anywhere else. Elsewhere he speaks of (III. 97) "the Ethiopians bordering upon Egypt, who were reduced by Cambyses when he made war on the long-lived Ethiopians," and it is clear that he thought that the country of Ethiopia was in Libya, near Egypt, though he considered it to be a part of India, i.e. Asia. The geographer Strabo describes Ethiopia as a part of Egypt (XVI. 4, § 8 ff.), but places it to the south of Egypt, and Pliny (Hist. Nat., VI. 35) makes the distance of the first region of Ethiopia, which is the country of the Evonymitae, to be 54 + 72 + 120, i.e. 246 miles to the south of Syene. From these various statements we may conclude that Homer and Herodotus call all the peoples of

> Δίθιοπας, τοὶ διχθὰ δεδαίαται ἔσχατοι ἀνδρῶν.
>  Ζεὺς γὰρ ἐς ὑΩκεανὸν μετ' ἀμύμονας Αἰθιοπῆας χθιζὸς ἕβη.

# ETHIOPIA AND THE ETHIOPIANS

the Sūdān, Egypt, Arabia, Palestine and Western Asia and India "Ethiopians," and that Strabo and Pliny restrict the use of that term to the peoples who lived in the northern and southern parts of the Valley of the Nile. Beyond the Evonymitae, to the south, lay the kingdom of Merce, and Pliny says that the whole of this country bore the names, first of Aetheria, then of Atlantia, and then of Aethiopia, and he derives the last name of the country from that of Aethiops, the son of Vulcan (VI, 30). But it is clear that the natives of that part of the Nile Valley which Pliny calls "Ethiopia" had a name for their country, and it is equally clear that it was not derived from the name of the son of Vulcan. Pliny, apparently, did not know that name, and if he did he preferred to use "Ethiopia," and to give it a derivation which seemed to him to harmonize with the climate of the country and the physical characteristics of the people in it. It is hardly likely that Homer invented the names Ethiopia and Ethiopians, and we may assume that both were in existence when he wrote, and that he only used them as well-known appellations of a country and people of whom neither he nor his contemporaries had any exact knowledge. As Herodotus, Strabo and Pliny connect Ethiopia with Egypt, it might be thought that the original form of the name of Ethiopia would be found in some of the Egyptian hieroglyphic inscriptions which describe raids made by the Egyptians in the regions to the east and south of them, but nothing of the kind has ever been identified. Therefore it is clear that both  $Ai\theta lo\psi$ , "an Ethiopian," and  $Al\theta low ia$ , the name of his country, are of Greek origin, the former name meaning "burnt face," and the latter the country of burnt faced men (Albiomnes). And there is no doubt that the earliest classical writers considered to be "Ethiopians" all the peoples who were swarthy or brown-skinned or black-skinned (including the negroes), and the country in which they lived, whether the Sūdān or Western Asia or India, to be "Ethiopia." This being so we need not be surprised that the earliest classical writers do not assign geographical limits to "Ethiopia."

Semitic writers had a far better knowledge of the situation of the "land of the burnt faces" than the Greeks, and one and all identified it with some portion of the Valley of the Nile, which was correct. And they called it by the name which the "burnt faces"

who lived there knew it, viz. "Kashi," "Kasha," "Kaashshe," "Kaashshi," "Kasi," and perhaps "Kush." The first five variant forms of the name are found in the Tall al-'Amārnah tablets which were written in the 14th century B.C. (see Knudtzon, Die el-Amarna-Tafeln, Leipzig, 1915, Bd. II. p. 1576), and the sixth is the Hebrew Kush, 2) (Isaiah xi. 11, Ezekiel xxix. 10). The prophet Ezekiel includes the country in Egypt, which was to be laid waste "from the tower of Sewēneh (Syene, the modern Aswān) even unto the border of Ethiopia" (Kūsh). The Assyrian king Ashurbanipal (B.C. 668-626) also grouped Kush with Egypt, and in his Annals the name is written matu Ku-u-si, Y E = WE = M. The kings he fought against were Tırhākāh and Tanutamen, who, as we know from the Egyptian inscriptions, reigned at Napata, which was at that time the capital of Kush. Thus it is clear that in the 7th century B.C. "Ethiopia" represented the country to the north of the Fourth Cataract Kush formed a province of the great Empire of Darius I Hystaspes, and its name is mentioned in the list of the countries subject to him inscribed behind the figure of the king at Naksh-i-Rustam under the forms "Ku-shi-ya" and "Ku-u-shu" (see Weissbach, Die Keilinschriften der Achameniden, Leipzig, 1912, p. 88).

But in spite of all this exact knowledge about the situation of the "land of the burnt faces," the name given to it by the Greeks became general, and although we do not include India in Ethiopia, many post-Christian writers did, and many mediaeval and modern writers make it include Abyssinia, and use "Ethiopian" and "Abyssinian" as synonymous terms. Curiously enough the early Abyssinian scribes adopted the name of Ethiopia under the form አ. ትዮጵያ .. 'Iteyopeya, and they called an Ethiopian ኢ. ትዮጵዊ ... 'Iteyopāwi, or h. trage, 'Iteyopeyawi. They even gave to their national language the name of "tongue of Ethiopia," Antih. traff:, and we ourselves speak of it as "Ethiopic." But the people generally had other names for their country and language, and among these the commonest are "Behera Ge'ez," ALL 1011. literally "the country of migration," or "Behera 'Age azi," 1162: **X7911**:, "the country of the migrated (i.e. free) man," and "Lesana Gerez," Adh. 9011. "the tongue of the Gerez" (i.e. migration). In practice "Gé'éz" means Abyssinia, i.e. the land to which the "burnt

3

I-2

## ETHIOPIA AND THE ETHIOPIANS

faces" migrated from Arabia, the Abyssinian himself, and his language. The Gč'ez language is commonly called "Ethiopic" by us, and is to be carefully distinguished from the common language of Abyssinia at the present time which is known as "Amharic." Gĕ'ĕz was one of the many dialects of the Arabic-African branch of Semitic languages, and it, owing to the influence of Aksūm and the people of Tigray, became the principal language of the whole country. The Bible, and the works of many of the Christian Fathers, and the Liturgy, and important works in Greek, Hebrew and Arabic, were translated into it, and it was the language of the Court and of the Church and of all the officials of the Government and of educated people generally. But as the power of the Aksum Government declined, that of the south-west province of Amhara increased, and in a comparatively short time the dialect of that region, i.e. Amharic, became the ordinary language of the Court and its officials. Geez, or Ethiopic, maintained its position as the literary language of the country from the middle of the 13th to the end of the 16th century, and copies of the Scriptures were written in it, and all documents of an official character, and many translations of Arabic and Coptic books. It held in Abyssinia the position which Latin held in Europe. Early in the 17th century the savage and barbarous Gallas began to overrun the country, and the old social order and civilization, and the Ethiopic language, practically disappeared under their attacks upon Church and State. But the Gallas failed to wipe out Ethiopic entirely, for it is still the ecclesiastical language of the country, and every here and there in Abyssinia a few priests are to be found who can read and understand the old language.

The works of Strabo, Diodorus and Pliny tell us much about the people of Ethiopia or Kūsh, but it is clear that all their statements refer to the kingdoms of the Island of Meroe and Napata, and they seem to have been ignorant concerning the ancient history of the country. All they reported in their books was obtained from hearsay, which was based upon the information current among the Greeks and the Roman officials in Egypt. As the ethnological table in Genesis (x. 6) couples Kūsh with Mizraim (Egypt), and as some classical writers place Kūsh either alongside of or to the south of Egypt, it is natural that we should turn to the Egyptian inscrip-

#### NUBIA

tions for information about the history of Kūsh, both early and late. When we examine these we find that they tell us a great deal about the raids which the Egyptians made in Kush, but from them we can learn nothing about the native history of the Küshites. They make it quite clear that they held the northern Kūshites to be a weak and cowardly people who were subject to them in some degree, but it is also clear that in some parts of Kush there lived men who were by nature fine soldiers and brave men, whom the Egyptians were glad to draft into their armies, which were usually composed of men who disliked military life and discipline. Among the Küshites too were the "Blacks" or Negroes, who had wool for hair, thick lips and prognathous chins, and were different in every way from the men who had black skins, straight black hair and orthognathous chins, like the ancient and modern Nubae. But before we begin to summarize the facts supplied by the Egyptian inscriptions we must introduce the modern name for the region which Homer, Herodotus and others called "Ethiopia," and that part of it which the Semites called Kashi, Kūsu and Kūsh. The country of the "burnt faces" is none other than the "Sūdān," , or more correctly Bilad es-Sudan, بأبودان, i.e. "the countries of the Blacks"; and strictly speaking "Kush" represents that particular region in the Land of the Blacks which the Egyptians called Kash , or Kesh , and the Copts edwg. But while the Land of the Blacks stretches right across Africa and includes a part of Abyssinia, the region called Kash was a specific portion of the Nile Valley, and the central part of it is probably represented to-day by the flourishing province of Dongola. Its chief town was situated somewhere near the modern town of Marawi (Sanam abu-Dom), which lies about 10 miles from the fort of the Fourth Cataract, and under the New Kingdom it was called Napata. Amenhetep III (B.C. 1410) says that the frontier of Egypt on the south was at Karui, or Karei refers to the region later called Napata. From time immemorial gold was brought into Egypt from the south by way of Kash or Kush, and the country was called Nubia, or the "land of gold," 

# ETHIOPIA AND THE ETHIOPIANS

which that portion of the Nile Valley is known to-day. All these facts show that Kūsh or Nubia, miscalled by travellers and others "Ethiopia," is not Abyssinia, and that both ethnographically and geographically, the two countries are in no way connected, though each is inhabited by peoples who have "burnt faces," *i.e.* who have swarthy brown or black skins.

Of the condition of the country of Nubia at the time which corresponds to the Neolithic Period in Egypt, say B.C. 10,000-5000, we know nothing, but in the light of modern investigations it is not difficult to imagine what it was like. The people were pagan savages, and they must have lived in constant terror, owing to their belief in evil spirits and demons of all kinds, and have been ruled by the grossest superstition. Like many of the Sūdānī peoples of the present time they worshipped stones, mountains, animals, trees and reptiles. The country was, no doubt, broken up into a series of small provinces or states, which cannot be called kingdoms, each of which was ruled by the equivalent of the modern Shekh, who governed his people in the usual African manner. Almost as important as the ruler was the "medicine man" or magician. Inter-tribal fights, wars, and raids on neighbouring tribes to get cattle and women, must have been common. When they fought, like their descendants, they fought to kill their focs, and when they conquered their enemy they seized everything that was his, and burnt his village. Their weapons were made of stone, and they hunted the animals in the desert, or snared or trapped them. In certain districts they lived on dates and on the crops and plants that grew in the river and its swamps, and in others, especially in Northern Nubia, they bartered gold, ivory, skins, ebony, semiprecious stones, etc. with the Egyptians for food and other necessaries. Their huts were round and made of palm branches and reeds, and they had pointed roofs; whether they made mud bricks cannot be decided. Men and women of position wore skins of animals, but ordinary folk went naked. There is no evidence that the neolithic Nubians possessed the art of writing, but like many other later African peoples, they must have had some system of numbers, which they used in their bartering transactions.

The graves of the neolithic Egyptians have yielded up objects made of ivory, and beads made of semi-precious stones, and these

#### NUBIA

indicate that the Nubians and the peoples who lived to the south of Nubia exchanged with each other the products of their respective Such exchanges must have begun long before the countries. dynastic kings began to reign in Egypt. And it seems to me that we are justified in assuming that trading caravans, the masters of which used asses as their beasts of burden, visited Nubia, and even Egypt, from such remote places in the south as those which we now call Dar Für and Kordofan, and from Fa-Zo'gli and Fa-Maka in the country of the Blue Nile. Such caravans naturally avoided the six Cataracts on the Nile, and caravans from Dar Für and Kordofan probably never saw the river until they reached Asyūt. Caravans from countries on the Blue Nile would, as in modern times, journey to Shendi, or Shindi, cross the Nile and then travel through the Bayūdah Desert northwards, either by recrossing the Nile at Marawi, and traversing the northern part of the Abu Hamad Desert, and so on to Aswan, or by one of the desert roads which avoided the Cataracts. Many of the caravans would not go as far as Egypt, but halt at places like Khartum, Shendi, Berber, Marawi, Sulb, Korosko, Aswān, Daraw, etc., where great markets have been held from time immemorial. The names of these market-places in early Nubian times are not known.

Of the relations which existed between the Nubian shëkhs and Nārmer and Āha, conquerors of Egypt, and its earliest dynastic kings, we know nothing, but that intercourse went on between Egypt and Nubia at this period for trading purposes is quite certain. There is a possibility that the people of Upper Egypt were descendants of settlers from the south-eastern parts of the Sūdān, and Naville and Maspero believed that the Egyptians and the people of Punt belonged to the same race. Punt was a country near Somaliland, and many dynastic Egyptians regarded it as their original home. The long plaited beards of the Egyptian gods resemble those worn by the men of Punt, and certain funerary ceremonies were of Puntite origin.

During the rule of the Ist and IInd Dynasties the relations which existed between the Egyptians and Nubians seem to have been of a friendly character, and we hear of no fighting until the reign of **Seneferu**, the last king of the IIIrd or first king of the

IVth Dynasty. For reasons of which we know nothing this king made a great 1aid in Nubia, which is thus described on the Stele of ~~~ ~~ ~~ §[] ŇΩ Palermo<sup>1</sup>: Digging up of the Land Nehes (i.e. Land The bringing in prisoners living of the Blacks or Negroes) စုစုစု စုစုစုစု X-A D D. The large ŝ cattle (and) sheep and goats 200,000 men (and) women 7000 number of cattle and sheep and goats suggests that Seneferu penetrated Nubia as far as the Fourth Cataract at least, and it is quite possible that he collected the men and women from the region between Abu Hamad and Khartum. He made no atlempt to occupy Kash or to rule the peoples there; it is clear that his object pure and simple was loot but, strange to say, the annalist makes no mention of the bringing back of gold or any other product of the Sūdān. The immediate successors of Seneferu were far too much occupied with the building of the pyramids at GIzah to make raids into Nubia, but it is possible that the Nubians sent gifts, which would be regarded as tribute, yearly to the kings of Egypt. The Stele of Palermo makes no mention of any country in the Sūdān until the 12th(?) year of the reign of Sahurā, a king of the Vth Dynasty, when a large quantity of copper ore was brought from Sinai (Mafkat ) and 80,000 pois of anti, i.e. quantity of tcham [], or "white gold." The kings of the XVIIIth Dynasty made the coverings of the pyramidions of their great obelisks of the metal tcham, and it is probable that Sahura decorated with it the Ben Stone, and other objects which he dedicated to Rā the Sun-god in his Sun-temple at Abusir. Thothmes I and his successors who set up obelisks state carefully that they covered the pyramidions with casings of tcham, a fact which suggests that in so doing they were following an ancient precedent.

The statements on the Stele of Palermo show that the Egyptians were able to obtain large quantities of the products of Nubia under the Vth Dynasty. And the inscription of Herkhuf  $\begin{cases} 2 & 0 \\ 2 & 0 \\ 2 & 0 \end{cases}$ 

<sup>1</sup> See Schafer, Em Bruchstuck altagyptischer Annalen, Berlin, 1902.

#### NUBIA

tells us that a keeper of the seal of the god  $\exists \mathfrak{G}$  called Ba-ur-tet made his way as far to the south as the Land of the Spirits(?) — 多》 前前前 in the reign of King Assa, and brought back a dwarf ieng who knew how to dance the dance of the god  $\int \int \frac{1}{2} \frac{1}{2}$ Pepi I (VIth Dynasty) the Egyptians made war on the Amu, ie. the peoples of the Eastern Desert "who lived on the sand" 회 회 회 ····· and Unā was appointed Commanderin-chief of the great army of tens of thousands of men from all parts of Egypt and Nubia that was despatched against the enemy. Among the Nubians or Sūdānī folk were Blacks from Arthet Blacks from Metcha Blacks from Amam Blacks from Uauat AA Blacks from Kaau and men from the land of Themeh(?) - - - h ~ h, i.e. Libyans<sup>2</sup>. With these troops Una conducted five successful campaigns against the "dwellers on the sand," and it seems that they won victory for him over the rebels in the country of Shert ... and southern Palestine. The bravery and prowess of the "Black Battalions" was as great in the days of Field-Marshal Lord Kitchener as in the days of Una. The successful use of black troops by Una drew the attention of the kings of Egypt to Nubia and its peoples, and when Una was an old man the young king Merenrā paid a visit to the First Cataract, and held a durbar, which was attended by the chiefs of Uauat, Arthet, Amam and Metcha, who did homage to him; and it was they who provided the timber

<sup>1</sup> For the text see Sethe, Urkunden, I. p. 128.

<sup>&</sup>lt;sup>9</sup> Ibid. p. 101,

for the lighters and barges which Una made to transport granite to Memphis. There is little doubt that Uauat was a part of Lower or Northern Nubia, but the positions of the other places mentioned above are not known.

Merenra's interest in Nubia being great, he sent Herkhuf to the south to open up the country. This distinguished man held many offices under the king, for being one of the feudal lords of Elephantine and Syene, and governor of the South, his authority over the Nubians was great. He was also a caravan master<sup>1</sup>, and it was through him that many of the products of Nubia entered Egypt under the VIth Dynasty; he was probably acquainted with the principal dialects of Nubia and the countries to the south of it, and could therefore deal with the nations without difficulty. He made four journeys of exploration to the south. On the first he took his father Ara I I with him, and as he was absent seven months it is clear that Amam lay at a considerable distance from Egypt. He speaks as if he had performed the journey very quickly. On the second journey he travelled through the countries of Arthet, Makher , Terres of and Artheth , and was absent about eight months. And he brought back more gifts than any other caravan master before him had done. On the third journey he set out by another road, starting at the zero on the road of the road of Uhat \$ 2. He found the chief of Amam setting out to smite the Libyans, but he succeeded in preventing a fight taking place. He started on his return journey with 300 asses laden with incense, ebony, skins, ivory, boomerangs, etc. When the chief of Arthet, Sethu ( and Uauat saw the size of his caravan, and its armed guards, he gave him bulls and sheep and goats, and provided him with guides to show him the way to the north. On the fourth journey Herkhuf succeeded in reaching the Land of the Spirits, which must have been near the region where the pygmies lived, for he brought back one of these, which the king (Pepi II) commanded should be sent to him at Memphis. From

the above facts it is clear that in the third millennium B.C. the caravans that were owned by the feudal lords of Elephantine traded with the peoples of the equatorial regions of Central Africa. These caravans had, no doubt, an official status, and it is very probable that kings and their officials had pecuniary interests in them.

With the collapse of the VIth Dynasty Egypt lost whatever power she had over Nubia, and there seems to be little doubt that after the death of Netagert a revolution of a serious character took place. With the fall of the central power in Egypt, all social order was destroyed, and a period of anarchy took place during which the temples of the Old Kingdom were thrown down, the priesthoods robbed and driven out of their temples, and might alone was right, Whilst the struggle for sovereignty went on between the descendants of the royal house of Memphis (VIIth Dynasty) and the usurpers and impostors who are spoken of as the VIIIth Dynasty, Nubia had nothing to fear from Egypt, and her chiefs were relieved from the payment of "tribute" to her. Meanwhile the feudal lords of Henesu, or Herakleopolis, gradually extended their authority and consolidated their power, and Khati I, Khati II, Tefaba and others of them became the kings of the IXth and Xth Dynasties. In their inscriptions they speak of chastising the "Lands of the South," but as we know that their authority was disputed by the feudal lords of Siut (Cynopolis) and Thebes, it is impossible for them to have had any authority in Nubia. So from them Nubia had nothing to fear, and her people were free to traffic in all parts of the Sūdān, and had no need to fear that they would be called upon to pay dues and taxes on their caravans. They carried on a very profitable trade with the natives of Upper Egypt, and little by little established their markets at Daraw on the east bank of the Nile, and at Edfū and Asnā (Esneh) on the west bank. The armed guards who travelled with the caravans that traded with the countries to the south and west of the White Nile, and with the districts along the Blue Nile and the Island of Meroe, formed a body of men who were accustomed to fight and were to all intents and purposes soldiers. With the caravans from the south came also, even as was the case fifty years ago, "blacks," some of whom were slaves and others would-be settlers in Egypt.

The struggle for supremacy between the feudal lords of

Herakleopolis and Siut, and the feudal lords of Thebes, was brought to an end by one Antefa, who broke the power of the northern lords, and became king of all Egypt. Several of his successors (XIth Dynasty) bore as the "Son-of-Rā" the name Menthuhetep, and one of the most powerful of these having forced his rule upon the country nearly as far as Momphis, turned his attention to the black peoples who lived between Thebes and Sunnu (Syene, Aswan), Naturally he wished to extend his dominions further to the south, and as naturally he was anxious to get possession of the trade routes and of all the markets in Lower Nubia. The Egyptian inscriptions suggest that the Nubian peoples whom we now know as "Barābarā" had taken possession of the Nile Valley between Syene and Thebes, i.e. had invaded Egyptian territory, and looted caravans in which the Government had an interest and also looted villages. Menthuhetep marched or sailed to the south, seized Syene, and started work in the granite quarries, and the inscriptions on the rocks there show that the Nubians acknowledged his overlordship. In a relief there the god Menu a very ancient god of the Nile Valley, is seen standing upon fifteen long Nubian bows, which represent the fifteen barbarian countries of Nubia which he has given into the king's hand. The Egyptians of the Old Kingdom called Nubia "Khent" (, a name which means the borderland on the south. A later name was "Kenset" , or , or , and the form , in which we have the bow - as a determinative, shows that the bow, petchet, was the representative weapon of the peoples of Nubia. Later still Nubia was called "Sti" j \_ or "Ta-sti" \_ j \_ , the "land of the bow," and the Nubians were "Stiu" for his i.e. "bowmen."

But though the Menthuheteps were masters of Nubia as far as the great market town now called Korosko, where caravans from all parts of Africa crossed the Nile, it seems that their authority did not extend very far to the south of this point. They needed the products of Punt, especially the famous aromatic gum called *ānti*, and probably because the ordinary desert route through the

Northern Sūdān was unsafe, one of the Menthuhetep's tried to open negotiations with that country by sea.

The kings of the XIIth Dynasty towards the close of the third millennium B.C. made many raids into Nubia, and "extended the borders" of Egypt on the south to the head of the Third Cataract, and established outposts in all important towns. The founder of the dynasty Amenemhat I went there to hunt lions and crocodiles. and during his journeys through the country he, no doubt, learned a great deal about the sources of the gold supply in the Eastern Desert, and the routes of the caravans, and the towns and places where caravans halted for bartering purposes. And he tells us in a papyrus in the British Museum that fierce Matchaiu Nubians, BIDHel & D. , and the warlike Satiu T. D. of the Eastern Desert, and the other tribes followed him like dogs. His son Usertsen I reduced to subjection a number of tribes Kas , and Shaāt 2 \_\_\_\_\_. In his reign Egyptian officials were sent into Nubia to superintend the working of the gold mines, but it is clear from their statements that the Nubians often attacked the workmen and tried to stop their work. The young Nubians were forced to dig out the ore from the mines, and the old ones crushed it and washed it out. The somewhat feeble hold which the Egyptians had at that time upon Nubia was strengthened by Usertsen III, who was the first Egyptian king to conquer the country. He marched up into the difficult country between Wādī Halfah and Sarras, and occupied the island in the Second Cataract now called Jazīrat al-Malik, in the eighth year of his reign. Here he built a very strong fort, and at the north-east corner of it a temple. In the sanctuary he placed a statue of the god Osiris and close by another of himself. Eight years later he set up a large granite stele on which he had cut in hieroglyphs an account of the conquest of the country, and a very unfavourable report concerning the mental and physical characteristics of the natives. A few miles further to the south he built two forts, one on each side of the great "gate" of the Cataract, and in each was a small temple. The neighbouring district, which

was then called Heh (i), marked the southern limit of Egypt, and here in the eighth year of his reign he set up a stele inscribed with an edict which prohibited any Nehes (i), *i.e.* "Black," from going down the river any further than this place, unless he was engaged in some authorized business. On the great frontier stelae which the king set up in the sixteenth year of his reign he says:

"I am the king, and what is said [by me] is done.

What my mind plans my heart carries out.

I seize like the crocodile, I crush mercilessly.

Words do not lie inactive in my heart.

- The coward stands among his flatterers, but the compassion of his enemies reaches him not.
- The king attacks his attacker; to him that is silent he is silent; his answer is in accordance with what has happened.
- Paying no heed to an attack only strengthens the courage of the foe; he must be attacked with the violent attack of the crocodile.
- He who runs away is vile and a poltroon; he who is defeated on his own land and reduced to slavery is not a man.
- Thus is the Black  $\sum_{k=1}^{\infty} \bigotimes_{k=1}^{\infty} \bigotimes_{k=1}^{\infty}$ , for he falls prostrate at the word of command, when attacked he jumps aside, when pursued he turns his back to the pursuer and runs away.

The Blacks lack bravery, they are timid and weak and cringing.

- My Majesty has seen them and has made no mistake about them.
- I seized their women, I carried off their servants(?), I came to their wells, I lassoed their bulls, I reaped their crops, I set fire to their houses. This I swear by my own life and that of my father. I speak the truth, there is no doubt about the matter, and that which comes forth from my mouth cannot be contradicted.
- The son of mine who maintaineth this boundary is indeed my son; the son who shall let it be set back, is not my son.
- I have had a statue of myself made and set up on this boundary, not only that you might benefit thereby, but that you might fight for it."

For the text see Lepsius, Denkmäler, Bd. II. Bl. 136, and Budge, Egyptian Sūdān, London, 1902, vol. 1. p. 546 f.

With the view of avoiding the necessity of making annual raids into Nubia Usertsen III built a series of strong forts which began at Elephantine and ended near the head of the Third Cataract; the garrisons in them were Nubians, but the officers were Egyptians. Some authorities hold the view that he raided a portion of the Island of Meroe, and as he was still in the Sūdān in the nineteenth year of his reign this may well be so. Under his successor Amenemhat III the gold mines in Akita in the Eastern Desert (the modern Wādī 'Ulākī) passed wholly into the hands of the Egyptians; the fort which this king built at Dakkah was intended to protect the caravans that brought the gold from the mines to the Nile, whence it was sent by boat to Memphis via Syene.

During the struggle for supremacy which went on between the royal princes and usurpers and impostors who are mentioned in the King Lists as the kings of the XIIIth and XIVth Dynasties, some of the legitimate claimants to the Egyptian throne maintained their hold upon Nubia, and it would seem increased their power and authority in that country. Among these were the princes of Theban origin who bore the name of Sebekhetep, the greatest of these was

Khā-nefer-Rā Sebekhetep 1 mm

Two grey granite statues of this king, each about 24 feet long, are still to be seen on the Island of Argo, which lies a little to the south of Karmah, at the head of the Third Cataract. These statues stood one on each side of the door of a temple which was about 260 feet long and 163 feet wide, and close by, on the river bank, was a very large town and two huge mounds which in the days of Lepsius were called "Karman" and Dafafah. In 1913-14 Reisner carried out extensive excavations for the Universities of Harvard and Boston, and discovered the remains of a Hyksos town and cemetery, and also the remains of an older cemetery which contained the tombs of the Egyptian officials who administered Nubia under the XIIth Dynasty. The large masses of Hyksos pottery which were unearthed prove that the town close by was a very large one, and show that it must have been one of the largest markets in the Sūdān. Thus it is clear that some of the Hyksos

kings who formed the XVth and XVIth Dynasties occupied the Nubian province of Kash and there is little doubt that they levied tax and tribute on the people of one of the richest portions of the Nile Valley. But the Hyksos must have found very soon that the Nubians were not an easy people to exploit, and it is probable that they were compelled by attacks made on them by the natives to withdraw to the Delta some considerable time before they were expelled from Egypt by the Egyptians. The Hyksos deteriorated in Egypt, and they did so also in Nubia, and whilst they were still ruling Egypt nominally, a "Black" king established himself in the Delta. This king called himself "King of the South and North" 25, and had his name written in a cartouche thus O(1) Nehsi Rā, *i.e.* "the Black of Rā." He was certainly a foreigner as is shown by the sign ) in his cartouche. Whether he was the son of a king of Egypt by a black woman or whether he was a pure "Black" is uncertain, but there is no doubt that he came from Nubia and established himself at Tanis in the Eastern Delta.

Whilst the struggle for supremacy was going on between the kings who ruled at Thebes and the Hyksos in Lower Egypt, Nubia regained its independence, and the Blacks forced their way into Upper Egypt and destroyed the "shrines of the gods of the South." As soon as Aāhmes (Amssis) I, the first king of the XVIIIth Dynasty, had expelled the Hyksos, he made a raid into Nubia, which he calls Khent-hen-nefer Kenset, who had rebelled against him, i.e. had refused to pay tribute. Where the Antiu Stiu 1 20 2 lived is not clear, but they appear to have been people who lived among the rocky fastnesses of the Second and Third Cataracts. The king slew a great many of them, collected much "tribute" and returned to Egypt "in peace," i.e. well content with his "military demonstration." Hardly had he done so when another rebellion broke out in Nubia, and he was obliged to go to the south a second time. The rebellion was led by one Aati(?)

to have led his men to the north and wrecked the temples which the kings of the XIIth Dynasty had built in their strong forts at Samnah, Kummah, Jazīrat al-Malik, Ma'tūkah, and perhaps Buhen (Wādī Halfah). The Egyptians captured him alive, but what they did with him is not known. The king's generals, Amasis son of Baba, and Amasis son of Pen-Nekheb, both of whom came from Al-kāb, received generous rewards, and grants of land in their native town. Almost immediately afterwards another rebellion, headed by one Tetaān  $\hat{}$ , broke out, but he and all his followers were slain.

Amenhetep I, the successor of Amasis I, was obliged to go to Nubia to put down another rebellion, and when this was done he seems to have explored Upper Nubia and to have visited the Island of Meroe, where a wooden tablet bearing his name was found. In addition to the usual Sūdānī products, he collected many cattle, which probably came from the district now occupied by the tribes of the Bakkarah, or "cattle keepers." Amenhetep I realized the importance of the trade of Nubia for Egypt, and seeing that it was too great to leave in the hands of local inspectors and governors, he appointed an Egyptian officer, whose title was "Prince of Kcsh" Nubia, which thus became a province of Egypt. The native Nubians and the wretched people who toiled in the gold mines were still dissatisfied, and when Amenhetep I died they rebelled and attempted to throw off the voke of Egypt. The new king, Thothmes I, set out for the south in the first year of his reign, and his fleet of boats met the boats of the rebels as they were dropping down stream. A fierce fight took place, and the old soldier Amasis manœuvred in such a way that his boats fouled those of the enemy, and they were capsized in mid-stream, and the Egyptians attacked the rebels whilst they were in the water. The king "raged like a lion," and fought with his sailors, and succeeded in spearing the leader of the rebels, who fell headlong before the king. Thothmes considered the strategy of his general Amasis of such value on this occasion that he created him "Chief of the Sailors," i.e. Admiral of the Fleet. The king sailed down to Thebes with many prisoners, and with the dead body of the Nubian chief tied

ΒI

2

to the bows of his boat. In the second year of his leign Thothmes caused an inscription of 18 lines to be cut on a rock on the Island of Tombos, at the head of the Third Catalact, to commemorate his raid and his travels in Nubia. (For the text sce Lepsius, Denkmaler, Bd. III. Bl. 5, and Sethe, Urkunden, IV. p. 82.) It is full of bombastic phrases and laudations of the king's might and power, but we need only refer to the parts of it which describe his operations in Nubia. This reads, "He has overthrown the chief of the Stiu  $\beta = \sum_{i=1}^{\infty} \sum_{j=1}^{\infty} \beta_{i} = \beta_{i}$  The Black  $\sum_{i=1}^{\infty} \beta_{i} = \beta_{i}$  has been brought low, and is powerless in his (the king's) grip. He has brought together the boundaries of the two sides of his land; there exists not even a beggar among the woolly-headed Qetu ~~~ ] - D. ... O who came against him, not a solitary man is left of them. The Antiu Stiu, *i.e.* the Tioglodytes of Sti, have fallen by his slaughter, and lie on their sides throughout their districts. The stinking exudations of their bodies flood their valleys; what pours out (?) from their mouths(?) is like unto the rain flood of a storm  $\frac{1}{1000}$ too many for the birds [to eat there], they snap them up and carry them off to another place." The rest of the inscription says that the king is irresistible, that he penetrated districts which his ancestors did not even know of, still less see, that his fame fills not only heaven and earth but hell, that the whole earth is under his feet, and that even the Islands of the Ocean which surrounds the earth are his. As a plain historical fact the fort which he built at Tombos marked the limit of his kingdom on the south. On the death of Thothmes I the Nubian tribes promptly revolted, and the tribes on the east and west banks of the Nile raided the settlers in the Nile Valley who lived under Egypt's protection, and carried off their cattle.

When Thothmes II heard of this he sent his troops into Nubia, where they killed oxen, burnt the houses and crops, and captured alive the son of the chief of Kash. Then the Nubians brought their gifts, "smelled the earth," *i.e.* did homage, and the Egyptians returned to their country and the Nubians waited for their next opportunity to revolt. Under Queen Hatshepsut the Nubians


recovered themselves, and there is no evidence that she raided their country; she preferred to send a mission to Punt, and to obtain the products of the Sūdān by peaceful means.

When her nephew and successor Thothmes III ascended the throne he found that all the countries who were tributaries to Egypt were in open revolt, and that the peaceful reign of Hatshepsut had made their peoples both bold and reckless. When the Nubians heard of the success of his arms in Western Asia, they did not wait for the king to come to their country to fetch their "tribute," but sent it of their own accord to Thebes As Rekhmarā ruled Egypt wisely and effectively during the absences of Thothmes III on his expeditions in Western Asia, so Nehi \$ 113, the "Prince of Kash" and governor of the lands of the south, ruled Nubia, and made the peoples bring gifts to him regularly for transmission to Egypt. The woolly-headed Genbetu The sent bulls, oxen, calves and boat loads of ebony, ivory, skins of beasts, etc., and other countries, according to their wealth, followed their example. The gold mines of the Eastern Desert were regularly worked, and a series of temple-fortiesses was built between Syene and Kash in connection with the gold trade from the south. Both Nubia and Egypt flourished as a result of the wise management of the trade routes and caravans during the reign of Thothmes III. Small revolts took place in "Kash the vile" from time to time, and of course caravans were pillaged at intervals, and then swift punishment was meted out by the Prince of Kash on the rebels and robbers. The policy followed by Thothmes III in Nubia seems to have been one of toleration of native religions and customs, and there is no doubt that all the various provinces in it enjoyed a considerable amount of independence. All that he asked the various chiefs and governors to do was to acknowledge his overlordship and to pay him tribute. In his reign the authority of Egypt was carried into the remotest parts of the Egyptian Sūdān, on the south and east, and if we may believe that his lists of tributary peoples and places are authentic the countries between the Atbarā and the Blue Nile recognized his power and the necessity of sending gifts to him. And he did more to civilize Nubia than any other king of Egypt. The Nubians saw

the worship of Egyptian gods being performed, and Egyptian workmen engaged on their crafts, they learned new customs and manners from the Egyptian officials and their households, and they became acquainted with higher standards of living. The more intelligent of the young men who were employed by the Egyptian officers and officials not only gained some knowledge of the "tongue of Egypt," but, in the case of some of them, probably studied the, to them, mysterious characters which they saw on the walls of the temples, and learned to read and understand them. The caravan men reported all they had seen and heard in connection with the Egyptians, and the information thus acquired by their friends would be passed on from man to man *ad infinitum*. The merchants whose caravans traded with Nubia and the countries to the south were really more effective than the soldier in Egyptianizing the Sūdān.

We have seen that a town of much importance existed at the head of the Third Cataract under the XII Dynasty near the modern town of Karmah, but there was another town of equal or greater importance near Jabal Barkal, near the foot of the Fourth Cataract. This town was called Nept is clearly that to which classical writers give the name of Napata. There was a Nubian settlement here from time immemorial, and under the XVIIIth Dynasty Nept was regarded as the capital of the district. Caravans from the Blue Nile that came via Shendi halted here, and the market of Nept was one of the largest in Nubia. In these days the market is held at Tangassi, about eight miles down stream from the modern town of Marawi. The importance of Nept under the XVIIIth Dynasty is emphasized by the fact that when Amenhetep II brought back to Egypt the dead bodies of the seven chiefs whom he had killed in Syria, he sent one of them to Nubia with instructions that it was to be exposed on the walls of the town so that all men might see it, and so understand what was the fate of those who rebelled against the king of Egypt. Amenhetep II "extended the frontiers" of Egypt further to the south and made them to include a portion of the Island of Meroë. It seems that he founded a temple at Wad Ba Nagaa, about 70 miles north of Khartum, for Lepsius found there the two kneeling

statues of this king which are now in the Berlin Museum. The king is represented offering two vases of wine, one in each hand, to some god, probably Amen. The statues are made of red Nubian limestone, and were therefore made by local sculptors.



The Ram, sacied to the god Amen, having on his head the solar disk and cobra; between the forelegs is a figure of Amen-hetep III. This ram was made by that king and was placed by him in IIet Khā-em-Maāt, *i.e.* the temple at Şūlb, in the Third Cataract. It was found at Jabal Barkal, near Marawi, whither it was carried probably by the later king Amen-asru. It is now in Berlin. From Lepsius, *Denkmäler*, Abth. iii. Bl. 91, and see the official *Verzeichniss* No. 7262.

The Egyptianizing of Nubia went on steadily under Thothmes IV, the successor of Amenhetep II, and it probably reached its maximum under his son Amenhetep III, the "Magnificent," B.C. 1412-1380. In the fifth year of his reign a rebellion broke out among the Nubians who lived to the south of Buhen (Wādī

Halfah), and he marched into the country, slew many rebels, cut off 312 hands, captured 740 prisoners, crushed the Antiu and returned with much spoil to Egypt. He claims in his inscriptions that the old Nubian gods Tetun and Aahu themselves helped him to win the victory over their peoplel But Amenhetep III was no lover of war, and he realized that it was better for the Egyptians to trade with the Nubians than to fight them. He therefore built a large and magnificent temple at Sūlb on the west bank of the Nile, near one of the caravan markets in the Third Cataract, with pylons, sphinxes, obclisks and colon-

nades. The temple was called Hct Khā-em-Maāt

was 578 feet long: it was dedicated to Amen and the king himself was worshipped in it as a god. It was not built to promulgate the cult of Amen among the Nubians, but to foster and encourage trade, and to provide a safe halting place for caravans as well as a market for their goods. At Saddenga, not very far from the tomb of the famous Muhammadan saint called "Gubbah (Kubbah) Salīm," Amenhetep III built a temple in honour of his chief wife Queen Ti, who was worshipped therein as a goddess. Under Amenhetep III Nubia prospered, and as long as he lived he did everything he could to promote the trade of the country. After his first fight with the Nubians in the early years of his reign we hear of no more wars or raids or "military demonstrations" by the Egyptians in their country. It is easy to understand how greatly the Nubians would appreciate a king who was a mighty hunter and a good sportsman, who was of a tolerant and generous disposition, and a lover of all the splendours and luxuries in which all the black and dark-skinned peoples of Africa take such intense delight.

The inscriptions show that the Nubians had many gods, e.g. Tețun, Aaḥu, Melul, who were honoured by the kings of Egypt, and they in turn were ready to honour and worship the Sun-god under the form of the ram-headed Amen. Great then must have been their surprise when the envoys of Amenhetep IV came into their country and tried to establish the cult of Aten in the temple of Gem-Aten, which they built in his honour, and preached the nothingness of Amen, in whose honour Amenhetep III had built


the great temple at Sûlb. As the name of Amenhetep IV is found at Sūlb it is probable that Gem-Aten stood somewhere near it, or perhaps even in its precincts, but all trace of the building has disappeared. A large steatite scarab bearing on its base an inscription of Amenhetep IV was found at or near Saddēnga a few years ago and is now in the British Museum. But the cult of Aten never found favour in Nubia, and its people continued to worship Amen as their chief god until the collapse of the dynasty of Nubian kings and queens, whose capital was Nept or Napata, about B.C. 200.

The quarrel between Amenhetep IV and the priests of Amen affected Nubia very little, for the Egyptian governors in their various towns collected the tribute in the usual way, and if we may believe the statements on the walls of some of the Theban tombs, despatched it to Egypt. The restorer of the cult of Amen in Egypt dedicated a granite lion to the temple of Sulb, or that of Jabal Barkal, and at one of these places built monuments to Amen-Rā, and a temple to Tem of Heliopolis and the Moon-god Aāh. The lion stating these facts is in the British Museum. Heremheb, the last king of the XVIIIth Dynasty, which ended about B.C. 1321, is credited with having chastised the "abominable" princes of Kesh, and is addressed as "Rā of the Nine Nations who fight with bow. Thy name is mighty in the land of Kesh, thy bellowings1 are in their houses, and thy strength, O beneficent governor, has turned the mountains of the South into pillars of Pharaoh (i.e. Great House)." A "king's scribe" would naturally write such words, but it is very doubtful if there is any historical fact to support them. The power and influence of Egypt in Nubia during the last 50 years of the XVIIIth Dynasty decreased greatly, and the Egyptians never again held the country so securely and successfully as they did under Thothmes III, the wise warrior, and Amenhetep III, the merchant-king and "god" of the country.

Under the XIXth Dynasty, which lasted from B.C. 1321 to B.C. 1215, the gold mines in the Eastern Desert and in the far south were worked steadily and both Seti I and Rameses II greatly protected and developed the trade between Egypt and the countries south and east of Kharțūm. In the bas-reliefs painted and sculptured

<sup>1</sup> Every king of Egypt was a "Mighty Bull"

during the reigns, these kings are represented slaying the "chiefs of the abominable Kesh," but this every king, from the time of the Ist Dynasty downwards, was supposed to do, and such representations formed part of the stock-scenes which every court painter and sculptor was expected to use. The reliefs and paintings in the little temple at Kalābshah illustrate the defeats of the Libyans and Nubians of Lower Nubia by Rameses II, and the great scenes found on the rock-hewn temple at Abu Simbel commemorate his triumphs at the Battle of Kadesh, but they supply us with very little information which is really historical. In the reign of Seti I the frontier town of Egypt on the south was Buhen (Wadi Halfah), a fact sufficiently indicated by the inscriptions cut on the walls of the temples which he built on the west side of the river. Beyond that point the rule of Egypt was not effective, and the temple of Rameses II at Abu Simbel emphasizes the fact. If Rameses had been really the master of Kash, he would have placed his temple of triumph further to the south. Under the XXth Dynasty which lasted about 75 years (B.C. 1205-1130), the Nubians suffered little from Egyptian raids, for the weak Pharaohs, Rameses III-XI, were chiefly occupied in maintaining themselves on their thrones. The military spirit which flourished in Egypt under the XVIIIth and XIXth Dynasties had died out, the "tribute" from Syria and Nubia was insufficient to meet the expenses of the Government and the demands of the priests of Amen-Rā, king of the gods, at Thebes. Under each new king the power of the pricsts increased, and before the end of the dynasty the high priest of Amen was de facto king of Egypt. When Rameses XI (or XII) died, Herher, high priest of Amen, usurped the throne and styled himself "King of the South and North"  $\mathcal{H}_{\mathbf{x}}$ , and called himself "son of Ra" and "son of Amen": he also assumed a Horus name, and a Nebti name, like a legitimate Pharaoh. His rule was not acknowledged in Lower Egypt, and whilst he and his descendants were ruling at Thebes, another series of kings was ruling at Bubastis in the Delta. The priest kings and the Bubastite kings formed the XXIst Dynasty. Whilst the Theban priests and the Bubastite kings were struggling for supremacy the Nubians once again became independent. Through the religious fanaticism of Amenhetep IV, who was for a



RAMESS II WLARING 71H CROWNS OF THE SOUTH AND THE NORTH, AND HOLDING THE SUDINI CITUE IN UIS TELL HAND, RECEIVING THE TRIBUTH OF THE NUME NUMBERN NATIONS

time high priest of Aten, Egypt lost her kingdom in Western Asia, and through the arrogance of the priests of Amen she lost Nubia, the Peninsula of Sinai and Palestine. The Egyptians and foreigners alike regarded the priests of Amen as usurpers, and ineffective usurpers at the best. The Thebaid became the scene of anarchy, which the priests of Amen could not put down, and as they could not maintain themselves and the service of the god Amen, and could not help the people, they withdrew from Thebes, and it is thought betook themselves to Kash, or Upper Nubia, where they appear to have settled down. The rule of the priest kings lasted for about 121 years (B.C. 1100-979).

The Nubians, who had been gradually encroaching on the territories of Egypt, began to invade the country between Buhen and Syene, and waited for an opportunity to advance further to the north. What exactly happened in Thebes when the rule of the priests of Amen came to an end is not known. About this time, *i.e.* in the first half of the 10th century B.C., a Libyan tribe, whose great chief was called Buiuwawa, began to invade Egypt from the west, and about B.C. 947 Shashanq, the Shishak of the Bible, a descendant of that chief, made himself king in the Delta, and it is probable that his kinsmen began to occupy the Nubian country on the west bank of the Nile. The priests of Amen knew that they could never do battle successfully with the Libyans, or gain possession of the Delta, and as they were surrounded by a disaffected people, the only course open to them was to leave Thebes. This they did, and though positive information about their movements is lacking, there is sufficient ground for thinking that they withdrew to the south and made their way to Napata, where as priests of Amen-Ra, the Sun-god, whose worship the Nubians had adopted, they were welcomed by the people. The veneer of Egyptian civilization which the great kings of the XVIIIth Dynasty had laid over Nubia was still sufficiently firm to make their presence acceptable. The priests of Amen were learned men, and their knowledge and ability very soon enabled them to make themselves not only the recognized exponents of the will of the god Amen of Napata, and the directors of his worship, but the administrators of things temporal as well as spiritual. They intermarried with the Nubians and so consolidated their position in Nubia. And we may be sure that they took every opportunity of encouraging the Nubians in thinking that the northern boundary of Nubia was at Siut, about 200 miles south of Memphis, and that Nubians ought to rule in the city, which was the original home of Amen of Napata, dweller in the "Holy Mountain" (Jabal Barkal).

Meanwhile the descendants of Shashanq I (XXIInd Dynasty) were reigning at Bubastis in the Eastern Delta and making their rule more or less effective in Upper Egypt, especially in Thebes. Their rule in the Delta was disputed by the princes of Saus (XXIIIrd Dynasty) some of whom proclaimed themselves king and adopted the rank and titles of the old Pharaohs. The history of the period of the rule of the kings of Bubastis and the princes of Saus is difficult, because many of the most necessary facts are wanting; but we know that it lasted for about two hundred years, say from B.C. 947, when Shashanq I became king, to about B.C. 730, by which time a period of anarchy had begun. In the first half of the 8th century B.C. a Nubian prince or chieftian called Kashta

married an Egyptian lady (who was perhaps a princess of the house of Shashang I) called Shepenupt, and established himself at Napata, whence he ruled Egypt for several years. His son Piānkhi lived and ruled at Napata, presumably under the guidance of the descendants of the priests of Amen who had migrated thither from Thebes. When Kashta died Piānkhi succeeded him, and it seems that many of the chiefs of towns, or kinglets, in the Delta and Middle Egypt acknowledged his rule. The name Pänkhi, or Piankhi, or Paiankhi, or Paankhi, 🛛 🕂 🛄, the first priest king, who himself became high priest of Amen , and it is possible that the son of Kashta was a descendant of his and was named after him. Be this as it may, Piānkhi of Napata regarded himself as king of Nubia and Egypt, and his soldiers were quartered in Egypt under the command of his generals, of whom the names of two are known, viz. Purema and Lamersekni.

#### THE NUBIAN CONQUEST OF EGYPT

The sole authority for the Nubian Conquest of Egypt is the hieroglyphic text of 159 lines which is found cut upon a massive block of basalt 5 feet 10 inches high, 6 feet wide, and 1 foot 4 inches thick, and was set up in the temple of Amen at Jabal Barkal by the Nubian king Piānkhi. On the obverse of the rounded top is sculptured a scene in which the king is represented receiving an address from Nemlet, the leader of the rebellion in Egypt, who is presenting to him a horse. At the feet of Piānkhi three kings are kneeling in submission, and behind the figures of Amen and the goddess Mut are five more kings, each with his name cut above him. The text opens with a statement by Piānkhi, who styles himself "King of the South and the North," and calls himself the beloved

of Amen  $H_{(1)}$  of Amen  $H_{(1)}$  of Amen  $H_{(1)}$ . He says that he is an emanation of the god, the living counterpart of Tem, and the son of Rā, and the work of the hands of this god. The stele is dated in the first month of the season Akhet (August or September) of the 21st year of the reign of Piānkhi, and having called upon his people to hearken to his narrative of the deeds which he has done more than his predecessors, he goes on to say that a messenger came [to Napata] and reported that Tafnekht, governor of Sais, had crushed the opposition of all the monarchs in the Delta, and was master of the country as far as Memphis. He had sailed up the Nile with his army, and town after town had submitted to him. The whole country was in a state of rebellion. The monarch of Herakleopolis had refused to submit to him, whereupon Tafnekht invested the town so closely that no one could either come out from it or go into it. When Piānkhi heard these things he smiled and his heart was glad, and he thought that there was no need for him to interfere because there were Nubian troops in Egypt, and two generals to direct operations. Therefore he did nothing.

Meanwhile the people in Egypt were getting more and more terrified, for it was clear that Tafnekht intended to sail up to Thebes and make himself king of all Egypt, and they sent messenger after messenger to Napata entreating Piānkhi not to 'keep silent," *i.e.* remain inactive. At length one brought the news

that prince Nemlet had thrown in his lot with Tafnekht, and that they were levying tribute from the people. On this Piānkhi sent instructions to his generals Purema and Lamersekni to call up their troops, and to seize all the people, and cattle, and boats and to invest the Hermopolite nome so that the rebels' progress might be stopped. The generals carried out their instructions and reported the fact. Then Piānkhi sent an army down the river with detailed directions as to the methods of fighting and tactics that were to be adopted. He told them to remember that they were sent forth to fight by Amen, and that when they arrived in Thebes they were to bathe, array themselves in their finest apparel, and to sprinkle themselves with holy water and to bow down their heads to the ground before him. And they were to pray to him, saying.

We beseech thee to open up the way for us (i.e. go before us),

Let us fight under the shadow of thy sword.

If a babe were to be sent forth by thee

He would in striking his blow vanquish multitudes.

The soldiers returned a suitable answer and set out on their way.

Having worshipped Amen according to their orders, they reembarked, and as they were sailing down the river they met a fleet of war boats sailing up, and as these were filled with the soldiers of Tafnekht a fierce fight took place in mid-stream. The Nubians were victorious, and they killed many of the enemy, and captured their boats and barges. A little later the Nubians attacked another body of Tafnekht's troops, and utterly defeated them and captured more boats, but several of the enemy managed to reach the west bank and escaped. On the following day at dawn the Nubians attacked another body of the enemy, and slew a large number of them and seized their horses, but again many managed to escape and they fled to the north. Nemlet, however, sailed up to Hermopolis where he took shelter, but the soldiers of Piānkhi who were encamped opposite to the city closed in upon it on all four sides, according to the instructions which they had received from Piankhi. Then the Nubian generals sent a report to their king and expected him to be pleased, but so far from this being the case he "growled like a panther" over the report because his men had allowed some of the enemy to escape. This was too much for him to bear, and he took an oath by Amen that he would go to Egypt and destroy Tafnekht and all his works. Meanwhile the Nubians besieged and

captured Oxyrhynchus, but still Piānkhi was not satisfied with them. They next attacked Ta-Tehen, which was strongly fortified and filled with soldiers. They built a battering ram and breached the walls of this city, and killed most of the people in it, and though Tafnekht's son was among the slain the king was not satisfied. And when Het-Benu was taken he was still dissatisfied.

On the ninth day of the first month of the season of Akhet Piānkhi sailed down the river to Thebes, and worshipped in the temple of Amen and celebrated the great Festival of the Apt, and then he went down to Hermopolis and besieged it. He drove to the camp in his chariot, and roundly cursed his soldiers for not having utterly destroyed the enemy. He threw up mounds of earth about the city, built stages for the slingers, and in three days the city capitulated. The chiefs of the city collected rich gifts of every kind and sent them out to Piānkhi with supplications for mercy, and the queen and all the royal ladies went in a body to Piānkhi's harim and entreated his wives to make intercession with their lord on behalf of Nemlet and his city. Nemlet himself came to the king with tribute of gold and silver and lapis lazuli, and in one hand he led a splendid horse and in the other he held a sistrum  $\overline{a}$  made of gold and lapis lazuli. Nemlet showed his astuteness in bringing a horse as his personal offering, for Piānkhi loved a fine horse, and he was so pleased with this particular horse that he had a figure of it led by Nemlet cut upon his memorial stele.

Piānkhi paid no heed to the beautiful women of Nemlet's *harīm*, but went on to inspect his stables, and when he learned that the brood mares and foals had been kept short of food, he became angry and told Nemlet that in starving his horses he had committed the worst possible offence, and that had he known this fact he would never have forgiven him. Piānkhi took possession of Nemlet's property and dedicated his granaries to Amen. The governor of Herakleopolis then submitted, and brought to the king gold and silver and a number of very fine horses. He did homage to Piānkhi, saying that he had been in hell, buried in the darkness, but now that the light of the king had fallen upon him his darkness was dissipated. Continuing his journey northwards, the towns of Lahūn, Mēdūm and Thettaui submitted to him, and being thus master of the Fayyūm he went on without further opposition to Memphis. This city kept its gates closed, and continued to do so even after Piānkhi issued a proclamation to its people in which he promised, if they would let him sacrifice to Ptah and Seker, he would leave them unharmed and continue his journey northwards. This promise they did not believe, and finding a few of Piānkhi's soldiers who were examining the walls of the city, they fell upon them and slew them to a man. The citizens of Memphis were encouraged to resist the Nubians by Tafnekht who had fled there, but having pointed out that their walls were able to protect them, instead of staying there to help them he mounted his horse and rode away.

Piānkhi discussed the situation with his generals who wished to throw up mounds and breach the walls with battering rams, but he decided to use other means for the reduction of Memphis, and the defeat of its 8000 soldiers. As it was the time of high Nile, and the waters of the river had reached to the walls of the city, he ordered his sailors to dash in with their boats among the ships that were moored to the quay, and to get as close to the walls as possible. When the Nubians did this they found that the bows of their boats projected over the walls into the city; from these the soldiers leaped down into the city and captured it forthwith. Piänkhi took care to protect the temples, and having performed ceremonies of purification, he offered up sacrifices to Ptah and Seker. At this time various rebel chiefs tendered their submission. which was accepted. Piankhi then crossed the Nile to Kher-aha, which stood near the modern Arab town of Fustat, and sacrificed to Temu, and then he went on to Anu (Heliopolis) to worship Rā and his company of the gods who were there. He first bathed his face in the famous Sun-Well, 'Ain ash-shems, which still exists at Matariyah, and offered up a sacrifice of white oxen. He then went into the House of Ra, where he was received by the high priest, and he prayed many prayers there, and the high priest made supplications to the gods on his behalf. Piankhi then purified himself with sprinklings of holy water and the burning of incense, and taking a bunch of flowers and a vessel of perfume in his hand, he mounted the steps of the shrine to look upon the face of the god, who was enclosed in a sort of tabernacle behind bolted doors. He

drew the bolts, opened the folding doors, and saw Rā face to face; the god in permitting himself to be seen showed that he acknowledged Piānkhi to be the king of Egypt. Having adored the Morning and Evening Boats of Rā, he closed the doors of the tabernacle, and sealed them, and ordered the priests to admit no other king into the sanctuary. Peta-Bast and fifteen other princes, dukes and governors submitted when they saw that Piānkhi was acknowledged king by Rā, and were granted amnesty.

Meanwhile Tafnekht, the arch-sebel, was at large, and Piānkhi gave his men instructions to find him. When Tafnekht learned this fact, he threw down his forts, set fire to his house and treasury, and taking his soldiers with him fled to the town of Mest, the situation of which is unknown. Thither Piankhi sent his soldiers led by the general Peta-Ast, and they killed every man they found there. As usual Tainekht escaped, and it seems that he fled to some village among the marshes of the Delta near the sea; he must have found his position to be hopeless, for from his hiding place he sent a message to Piānkhi bearing his submission, and addressed the king thus: "I have not seen thy face during the days of shame, I cannot resist thy flame, the terror of thee hath overcome me. Thou art the War-god Nubt, and the War-god Menthu; mighty is thy arm. Thou hast not found me in any place where thy face was, and now I am among the Swamps of the Great Green Sea (i.e. Mediterranean) I am afraid of thy soul, for it works enmity against me. Has not thy heart been cooled by what thou hast done to me? Behold, I am a wretched man. Punish me not according to my evil deeds, weigh them not as in a scale with weights. Thrice hast thou punished me heavily. Leave the seed thou hast planted and thou wilt find it again, dig not up the plant when it is about to shoot. The terror of thy Ka is in my body, and the fear of thee is in my bones. I sit not in the beer house, no man brings me a harp [to play on], I only eat because I am hungry, and I only drink because I am thirsty. I have been in a state of misery ever since my name was heard by thee, and my head has lost its hair. My dress is rags, and thou hast brought the deepest misery upon me. Turn thy face to me, for behold during the past year even my Ka (i.e. spiritual double, or guardian angel) hath forsaken me. Purge thy servant of his rebellion, and accept my

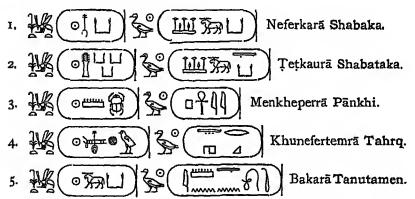
possessions, gold, precious stones, my fine horses, and regard them as my indemnity. Send speedily a messenger to remove fear from my heart. I will go with him to the temple, and having purged myself of my rebellion will swear an oath of allegiance to thee by the God." In answer to this appeal Piankhi sent his general Purema to the place where Tafnekht was, and when he had taken from him gold, and silver, and precious stones, and raiment, he went with him to the House of the God. There Tafnekht abjured his sin, and swore a solemn oath by the God that he would never disobey the king's commands, or oppose his instructions, or attack any of his officials, or refuse to do his bidding. Piānkhi knew that it was impossible for him to pursue Tafnekht among the Delta swamps, and he accepted his submission and granted him amnesty. Immediately after this other great monarchs in the Delta submitted, and Piankhi was now master of all Egypt. The governors of lesser towns came to submit to him in person, but as they were uncircumcised and were fish eaters they were not admitted into the royal tent; "they stood in awe outside it, and their legs trembled like those of women." The Nubian kingdom now extended from Napata to the Mediterranean. Piänkhi never attempted to rule at Thebes, but having seen his boats loaded up with a vast quantity of spoil of all kinds, he sailed up the river and returned to Napata with a glad heart and much content. He rebuilt or enlarged the great temple of Amen-Rā of the "Holy Mountain," and the ruins of it show that it was over 500 feet long, and about 135 feet wide. No remains of any building by him have been found in Egypt. Of the rest of the acts of Piankhi we know nothing, but it is probable that he devoted the last years of his life to extending his dominions in the south, and was content to let his son, or brother, Shabaka rule in Egypt. It is thought that Piankhi reigned about 30 years; the name of his queen was Kenensat, and it was written

in a cartouche, Fiankhi was buried in a pyramid tomb on the east bank of the Nile at Kurru, which is nearly opposite. Tangassi, and is about 7 miles from the modern town of Marawi. The site chosen for his pyramid was a part of an ancient cemetery, in which some fifteen tombs were found, and Reisner, who excavated them, thinks that those who were buried in them

were Piānkhi's ancestors. He is also of the opinion that Kashta, the founder of the family, was of Libyan origin. Near the tombs of the kings were those of several queens, in a group apart, and a number of tombs of horses. Each horse was buried in an upright position, and his head was turned towards the South.

#### THE DYNASTY OF NUBIAN KINGS IN EGYPT

Manetho says that the XXVth Dynasty consisted of three Ethiopian kings, viz. Sabbakon (8 years), Sevechus, his son (14 years), and Tarkos, or Tarakos (18 years); but the Egyptian inscriptions give the names of five Nubians who may be regarded as kings of Egypt, and these were:




Shabaka was, according to some, the son or brother of Piānkhi, and according to others the son of a certain Kashta, who usurped the throne at Thebes after Piānkhi had returned to Napata. Shabaka seems to have served in the army in the Delta for several years before he became king, and he was on friendly terms with Hoshea, king of Israel about B.C. 725. In 2 Kings xvii. 4 he is called "So." He incurred the displeasure of Sargon, king of Assyria (B.C. 722-705), who refers to him in his inscriptions as "Sib'i, the Tur-dan (*i.e.* commander-in-chief) of Pharaoh of Egypt." He sent rich gifts to Sargon, and so probably deferred the invasion of Egypt by the Assyrians. When he became king and was ruling at Thebes, he discovered that Bakenrenef, the son of Tafnekht of Sais, was corresponding with the king of Assyria, he sailed down to the Delta and seized him and burnt him alive. Bakenrenef was the only king of the XXIVth Dynasty according to Manetho. He mixed himself up in the rebellion of Hezekiah and other kings in Palestine, and sent an army against the Assyrians on their behalf; but Tirhākāh, the Egyptian general, and his troops were destroyed by Sennacherib (B.C. 705-681) at the battle of Eltekeh. The sister of Shabaka, Amenartas, was high priestess of Amen, an arrangement which was effected by Piānkhi. Shabaka reigned about 15 years (B.C. 715-700) and was buried in a pyramid tomb at Kurru, near that of Piānkhi.

Shabataka's reign of about 10 years was unimportant and his name is not mentioned in the inscriptions in Nubia. He seems to have had dealings with the disaffected kings in Palestine, and to have wished to send an army to help them against the Assyrians. Whilst he ruled at Thebes, Taharq, the Tirhākāh of the Bible, ruled at Napata. For some reason unknown to us, Taharq was dissatisfied with Shabataka's methods in Egypt, and when he heard that the Assyrians had defeated him, he set out with an army from Napata for Egypt, and when he arrived in the Delta he seized Shabataka and put him to death. The body of Shabataka was taken to Nubia and buried in a pyramid tomb at Kurru.

Of the short and unimportant reign of Menkheperrä Pänkhi nothing is known, but from a stele of his in Paris it is clear that he claimed to be the son of Amen and Mut and that he drew up for himself a full titulary like the old Pharaohs.

Taharq succeeded to the throne of Napata because his mother Akaluka was a kinswoman of some of the descendants of the priest kings of Thebes. He was crowned king both at Tanis and Thebes about B.C. 689, and he had his mother brought from Napata to witness the coronation ceremonies; he reigned about 26 years. He built a temple with a rock-hewn sanctuary at Jabal Barkal, and repaired or rebuilt some of the older temples in the "Holy Mountain." At Thebes he repaired the temple of Mut, and built a temple to Osiris Ptah, and a pylon at Madīnat Habū; at Tanis also he built a small temple. His relations with the kings of Palestine were friendly, and for the first eight or nine years of his reign the Assyrians caused him no trouble, for Sennacherib, king of Assyria (B.C. 705-681), did not attempt to invade Egypt, although he knew that Taharq was more or less in sympathy with their rebellion.



RUINS OF A MUD BRICK TEMPLE BUILT BY TIRHÅKÅH AT SAMNA IN THE SECOND CATARACT. THE TEMPLE WAS RECTANGULAR AND WAS 75 FEET LONG AND 41 FEET WIDE. IT CONSISTED OF A COURT WITH SIX NUBIAN.SANDSTONE PILLARS, AND A HALL IN THE CENTRE OF WHICH WAS THE SANCTUARY CONTAINING THE ALTAR. THE TEMPLE HAD ONLY ONE DOOR AND WAS ENTERED AT THE NORTHERN END. THE ABOVE ILLUSTRATION SHOWS A FORTION OF THE VAULTED ROOF. THE REMAINS OF A PILLAR, THE ALTAR, AND THE STONE DOOR JAMES

Almost as soon as Esarhaddon became king (B.C. 681-668), he besieged Tyre, and a year or two later set out to invade Egypt. But he failed in his first attempt, for his army, like the army of Cambyses, was destroyed by a mighty sand-storm (habūb) in the desert. His second attempt succeeded, and he defeated without difficulty the army which Taharq had collected on his north-east frontier to resist Esarhaddon's progress. Taharq fled to Memphis with the remnant of his army, and fortified it to the best of his ability. The Assyrians pursued him, and took Memphis and put its garrison to the sword. Taharq escaped and fled to the South. but Esarhaddon did not pursue him. The monarchs of the principal cities in the Delta made submission to him; and he appointed twenty of them to rule as his vassals, each in his own city. This done, he returned to Assyria, where he stayed for a year, and then set out on another expedition to Egypt; but he fell sick and died on the way (B.C. 608).

Thereupon Taharg reappeared in the Delta and expelled all the governors who had been appointed by Esarhaddon, and killed the little Assyrian garrisons that he had left in the twenty towns, and then went to Memphis where he declared himself to be king of all Egypt. The news of these high-handed and foolish proceedings was quickly carried to Ashurbanipal (B.C. 668-626), the son and successor of Esarhaddon, and when he learned the extent of the "sin" of Taharq (in Assyrian TARKŪ | 🐆 😂 🕬 , his "liver became hot," and he was filled with fury. He collected his army rapidly and set out for Egypt. He marched into Syria and the twenty-two kings on the sea-coast submitted to him, and he marched quickly to Karbaniti, where Taharq had drawn up his army in battle array. The Egyptians were routed with great slaughter, and when Taharq, who had remained in Memphis, heard this, he fled to Thebes. Ashurbanipal summoned the governors whom his father had appointed to his presence, and reappointed several of them to the cities which they had formerly ruled; in a few cases he appointed men selected by himself. Ashurbanipal returned to Nineveh with great spoil. After he had left the country Sharru-ludari an Assyrian of Tanis, Pakruru of Pa-Sept, and Nekau of Sais, sent despatches to Taharq inviting him to make a pact with them and help them to destroy the Assyrians who had been left in

3-2

Egypt. But some of the Assyrian governors managed to intercept the despatches, and the conspiracy was discovered, and reported in Nineveh. Ashurbanipal sent a large army to Egypt, and the rebellion was put down with an iron hand. Nekau and Sharruludari were bound in fetters and sent to Nineveh; the latter was burned alive and the former was loaded with gifts and sent back to Egypt, and his son, to whom the Assyrian name of Nabushezib-anni was given, was appointed governor of Athribis. Of the subsequent career of Taharq we know nothing, but the Assyrian annalist wrote. "Tarkū fled to Kūsh. The terror of the soldiers of Ashur, my lord, overwhelmed him, and he went to his dark doom." Taharq was buried in a pyramid tomb at Nūri, which was excavated by the Boston-Harvard Expedition in 1917; specimens of his gigantic ushabtiu figures are to be seen in the British Museum. In his inscriptions he claims to have conquered the land of the Kheta (Hittites) and Assyria, and the Eastern Deserts, and it is probably by such false statements that Strabo was deceived, and so declared that "Tearko, the Ethiopian," was a great traveller (I. 3. 21), and that he had visited Europe (XV. 1. 6). He had of course seen the Mediterranean, but there is no proof extant that he crossed it.

During the last few years of his reign, Taharq associated in the rule of the kingdom with a Nubian prince called Tanutamen, a devotee of Amen. According to the text on a stele found at Jabal Barkal, this prince had a dream one night in which he saw two snakes, or cobras, one on his right hand and one on his left. He applied for an interpretation of the dream to a magician who told him that the cobras symbolized the lands of the South and the North, of which he was to become the king, and that he should bind these symbols of sovereignty on his brow. He accepted this interpretation, and went forth and was proclaimed king by 1,100,000 men. Having made an offering of 26 oxen, 40 measures of beer, and 100 ostrich feathers to the temple of Napata, he set out for the North. He made offerings to Khnemu-Ra and Hapi, the Nile-god, at Syene, and he was acknowledged king at Thebes. At Memphis his reception was of a mixed character, for some greeted him joyfully, and others resisted his entry into the city. At length he killed all those who opposed him, and entered the city and made offerings to Ptah and Seker. The people who

resisted his entry into Memphis were probably soldiers from the Assyrian garrisons in the Delta. But having propitiated the priesthood of Ptah, and assumed the kingship of the country, he set out to fight and crush the "governors of the North." These, however, were not inclined to engage in battles in the open with forces of unknown strength, and they withdrew into their garrisons, which Tanutamen seems to have regarded as impregnable. At any rate he made no attempt to throw up mounds around them, and to breach their walls with battering rams, but sat down outside the garrison cities and waited "many days" for their occupants to come out and fight. When he saw that they had no intention of doing this he returned to Memphis and sat down in his palace and tried to think out a plan for dislodging the governors of the Delta from their strongholds by means of the Nubian archers whom he had brought with him. After a time, Paqrer 😹 🚔 (i.e. the Frog), governor of Pa-Sept, or Phacusa, who was one of the leaders of the conspiracy which the Assyrians had crushed a few years earlier, appeared with some other governors from the Eastern Delta, and discussed matters with him, and came to some sort of an understanding with him. What exactly this was is not known, but it seems as if they proposed to bribe him to return to his own country. For after they had been generously entertained with "bread and beer and all good things," they returned to their towns and came back to Memphis with the gifts, which they had offered him. Tanutamen accepted these and then, presumably, departed to the South and returned to Napata.

Such is the story which Tanutamen caused to be cut on his memorial stele, but in the Annals of Ashurbanipal we find a very different account. Having said that Taharq went to his "dark doom," Ashurbanipal goes on to say that "Tandamanie Y IF  $E[Y] \in [T] \in [Y]$ , which is the Assyrian form of the name of Tanutamen, the son of Taharq's sister sat on his throne and ruled the country. He fortified Thebes, and collected his troops to fight against my army, and he brought out his munitions of war, and set out on the road [to the North]. In my second campaign I set out on the road to Egypt and Kūsh. Tandamanie heard of the progress of my expedition, and that I had invaded the frontiers of Egypt.

He left Memphis and to save his life fled to Thebes. The kings, and prefects and governors whom I had established in Egypt, came into my presence and kissed my feet. I set out to pursue Tandamanie, and marched to the fortified city of Thebes; he saw that my mighty army was advancing and he left Thebes and fled to Kipkip, - : !! (티 네 / : Through my trust in Ashur and Ishtar, my hands captured all Thebes." Ashurbanipal looted the city in characteristic fashion, and collected an indescribable amount of spoil among which were two gold, richly carved pillars, or obelisks, which weighed about two and a half tons and would be worth over  $\pounds$  300,000 of our money. All this he took to Nineveh, where he arrived safely. Another version given on tablet K 2675 says that the Assyrians overtheew Tandamanie on the battlefield and routed his army, and that he was obliged to flee by himself to his capital Thebes. The march to Thebes, a distance of about 450 miles, occupied the Assyrian army 40 days, for the going being difficult, the soldiers only travelled about 12 miles per day. In this version of the pursuit of Tandamanie no mention is made of the gold pillars or obelisks. The circumstances of the death of Tandamanie are unknown, but he was buried in a pyramid tomb, in the old cemetery at Kurru in which Piānkhi, Shabaka, and Shabataka were buried. The sacking of Thebes took place about B.C. 661, and it was the most serious calamity that had ever befallen the city. It says much for the tact and diplomacy of Mentemhat, the governor of Thebes, that Ashurbanipal did not raze all the temples to the ground. The destruction of Thebes was due to the evil counsels of the priests of Amen at Napata. Their ancestors had reduced Thebes and all Upper Egypt to poverty and misery because they insisted that the high priest of Amen was the rightful ruler of Egypt. Shashang I made his kinsman high priest of Amen, but the Nubians did better, and substituted a high priestess for the high priest. The Nubians might have ruled Egypt undisturbed if they had not been so unwise as to interfere in the affairs of Palestine and Syria, whereby they brought upon themselves the wrath of the kings of Assyria. The Assyrians swept away the Nubian soldiers before them as if they were chaff, and in every battle their kings were defeated. Shabaka ran away from Sargon, Taharq ran away from Esarhaddon and Ashurbanipal, and

Tanutamen ran away from Ashurbanipal. It was reserved for the Nubian converts and dupes of the priests of Amen to bring upon Thebes such wholesale destruction, and ruin so awful that the prophet Nahum held it up as an example of the calamity which he prophesied would come upon Assyria, and which actually did come when Nineveh fell B.C. 612.

#### THE LATER NUBIAN KINGS OF NAPATA

The next king of Egypt was Psemthek, or Psammetichus I, the founder of the XXVIth Dynasty, which lasted from B.C. 663 to the Persian conquest of the country BC. 525. He was the son of Nekau, the monarch or governor of Sais, and was appointed governor of Athribis by Ashurbanipal, who gave him the name of "Nabū-shezib-anni," and named his city "Limir-Patesi-Ashur." After the flight of Tanutamen Psemthek extended his authority over the Delta, and afterwards, little by little, to Thebes, where he reigned as King of all Egypt. As the policy of himself and his successors was to employ Greek and other mercenaries, he had no need to import Nubians into his army, and thus the kings of Napata were left to follow their own devices. We do not know what took place in that city after the death of Tanutamen, or who succeeded him. The names of several kings who must have reigned over Nubia after him have been collected from the ruins of the temples at Jabal Barkal and other monuments, but at present these cannot be placed in chronological order. The Egyptians in the later times regarded Nubia as a nome, Ta-stitt , which they divided into thirteen districts called :

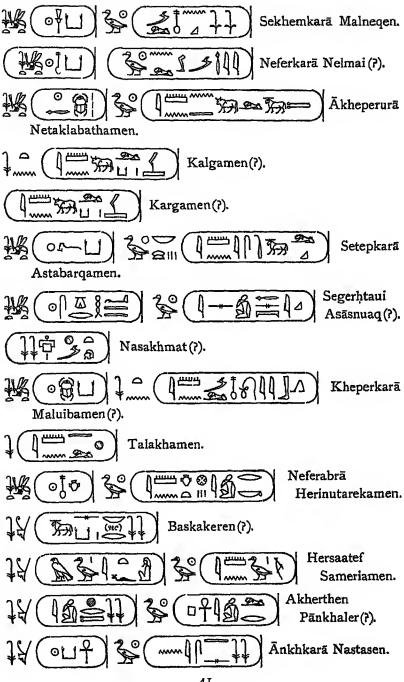
1. Peh-Qennes  $\mathcal{O}^{\mathcal{O}^{\ast}}$ , *i.e.* the southern end of the Island of Meroe.

2. Marau 
$$\mathbf{A}$$
, *i.e.* Meroc, Mepón.  
3. Nap  $\mathbf{A}$ , *i.e.* Napata, Náπara.  
4. Petenher  $\mathbf{A}$ , *i.e.* Napata, Náπara.  
6. Tauatch  $\mathbf{A}$ ,  $\mathbf{A}$ ,  $\mathbf{A}$  Behen  $\mathbf{A}$ ,  $\mathbf{A}$ ,  $\mathbf{B}$ ,  $\mathbf{A}$ ,  $\mathbf{B}$ ,  $\mathbf{A}$ ,  $\mathbf{B}$ ,  $\mathbf{A}$ ,  $\mathbf{$ 

 10. Mehi
 Image: Mail of the second seco

This division of the country was probably very ancient, but whether it was preserved under the late Nubian kings is doubtful.

In 1915-17 Reisner, Director of the Harvard-Boston Expedition into Nubia, excavated several of the pyramid fields at Napata and in the neighbourhood, and at Nūii he found the tombs of Taharq and about nineteen other Nubian kings. From the objects which he found in the tombs he was able to draw up a list of the names and titles of these kings, and these he has published in what he believes to be chronological order. Some of these names were known to Egyptologists before he made his discovery, but many were not, and as all are instructive they are reproduced below : but it must be remembered that the sequence is tentative. Most of the kings arrogated to themselves the old Egyptian titles, *e.g.* King of the South and the North,  $\int_{1}^{2}$  strictly speaking "King of the South,"  $\longrightarrow$  Lord of the Two Lands (*i.e.* Egypt),  $\longrightarrow$ , and nearly every one had a prenomen as well as a nomen.



The names of Atlenersa and Senkaamenseken are found on altars which Lepsius discovered at Jabal Barkal (see *Denkmäler*,



Stele inscribed with an account of the dedication of gifts to the temple of Amen-Rã at Napata by King Aspelta. Found at Jabal Barkal.

v. 15 a and b), and a statue from the same place gives us the prenomen and nomen of Amtleq. Nothing is known of the deeds

of these kings, but their inscriptions suggest that they reigned soon after Taharq. The principal monuments of the reign of Merkarā Aspelta are two stelae which describe the coronation of this king and the dedication of gifts to the temple of Amen-Rā of Napata by his mother. The "Coronation Stele" is in the Egyptian Museum in Cairo, and the stele of the dedication of gifts in the Louvre. Both were found at Jabal Barkal. In the sculptured relief on the Coronation Stele the king is seen kneeling at the feet of the ramheaded Amen, who tells the king that he has established his sovereignty as firmly as heaven on its four pillars. Behind the god stands the goddess Mut, and in front of the king stands his mother Nselra holding a sistrum in each hand. The names of the king and his mother have been obliterated, but they can be restored from the stele of dedication. The text says that the soldiers were assembled in the Holy Mountain of Tetun, an ancient god of Nubia, together with twenty-four officers of state, viz. six captains of the army, six priests who carried seals, six scribes, and six chancellors of the palace. They had assembled to elect a king, but who was to be that king they knew not; in their difficulty they decided to lay the matter before Rā, to whose temple they went. There they found the prophets and priests waiting for them. The priests sprinkled the people with holy water, and burnt incense, and then prayed to Amen to choose a king for them. The princes were paraded before the god, but he selected none of them; but when Aspelta was brought before him the god indicated that he was to be king. His mother was queen of Kash, his grandmother was a priestess of Amen-Rã. When Amen had chosen all present fell on their bellies and did homage to Aspelta as the son of Amen-Rā and their king. Then Aspelta prayed to Amen for strength and guidance. And when Amen had promised to give the king both, Aspelta put on the royal crown, and took the sceptre in his hand, and prayed again and went out to the people who greeted him with cries of joy. Aspelta made offerings to the gods, and decreed that a number of festivals were to be celebrated annually, and gave 140 vessels of beer to the god and his priests.

In the relief on the Stele of Dedication the king is seen presenting a figure of the goddess Maāt (*i.e.* Truth)  $\underbrace{4}$  to Amen,

who is in the form of a man wearing the solar disk and plumes. Behind the god stands Mut and Khensu, the second and third members of his triad, and behind the king stand his mother, his wife and his sister, each of whom is pouring out a libation from a vase in her right hand, and holding a sistrum in her left. Each of the ladies is steatopygous, and their figures resemble those of the queens who are represented on the walls of the Chapels at Bagrawir on the Island of Meroe. The text states that on the 24th day of the fourth month of the season Akhet in the third year of the reign of Aspelta, his queen came to the temple of Amen of Napata, and in the presence of certain scribes, chancellors and overseers, eleven officials in all, she contracted with the god to give him 15 loaves, 10 of one sort and 5 of another, daily, and 15 vessels of beer every month, and 3 oxen every year, and on festival days she promised to give 3 vessels of beer. The queen undertook to maintain this endowment during her lifetime, and her children and grandchildren were to do so after her death. Every descendant of hers who carried out her wishes would have a son to succeed him, but anyone who diminished the endowment would be smitten by the sword of Amen and the fire of the terrible goddess of the desert Sekhmit. There were present to accept the endowment on behalf of the god, the 2nd, 3rd and 4th prophets of Amen, the scribe of Amen, seven libationer priests, three directors and the scribe of the temple.

It seems certain that as the direct descendants of the priests of Amen who migrated from Thebes to Nubia in the 9th century B.C. became fewer and fewer, the officers of the temple of Amen were recruited from the families of purely Nubian chiefs. Such men would naturally see no reason why they should not observe their native manners and customs, even though they might not be in accordance with the rule of life prescribed by the priests of Amen. A large stele which was found at Jabal Barkal and is now in the Egyptian Museum in Cairo, shows that certain people in Napata, who were supported by a section of the priesthood of the temple of Amen, tried to introduce a new element into the worship of the god, and that Amen was called upon to give a ruling in the matter. According to Maspero and others, an attempt was made to abolish the custom of eating burnt offerings, for certain men wished to eat them raw. That it has always been the custom of some of the

peoples in the Eastern Sūdān is well known. The king, who was probably Aspelta, found out that certain of the priesthood of Amen were in favour of this view, and in the second year of his reign he issued an edict declaring that the practice was an abomination of Amen. Dr Schafer thought that the text on the stele could not be made to bear this meaning, and in it he sees nothing but a statement to the effect that certain members of the priesthood had joined in an attempt to murder a man in the temple of Amen. Because these men, whose names are given in the hieroglyphs TEM PESIU PER TET KHAIU, had tried to do a thing which would have defiled the temple of Amen, and which the god had not commanded to be done, the king decreed that they should not be allowed to enter the temple again. He further warned every servant and libationer of the god that if they committed any offence whatsoever in the temple, the god would smite them, and would not allow them to walk on the earth, and would not permit their heirs to live. For discussions on both views the reader is referred to Revue Arch., N.S. tom. II. p. 329 ff., Paris, 1871; Bibl. Egyptologique, tom. VII. p 71; and Kluo, Bd. VI. p. 287 ff. A careful copy of the hieroglyphic text and an English translation will be found in Sethe, Urkunden, III. p. 108 ff., and Budge, Annals of Nubian Kings, London, 1912, p. ciff.

The leigns of the kings whose names follow after the name of Aspelta in the list given above seem to have been unimportant, and nothing is known about them. If these kings made monuments recording their wars, etc they have been destroyed, and no records of them remain except those which are found on the funerary objects in their tomb whence their names are taken. Of the last three kings in the list monuments exist, and these may now be described.

#### THE STELE OF SAMERIAMEN HERSATEF

This stele was found at Jabal Barkal and is now in the Egyptian Museum in Cairo; there is a cast of it in the British Museum (No. 815 [1125]). On the upper rounded part of the obverse is a sculptural relief in which the king is seen presenting a necklace and a pectoral to each of the two forms of Amen-Rā, who as the great

god of Thebes had the head of a man and as the god of the Holy Mountain the head of the Nubian ram with horns curling down by his face. The king wears a close fitting cap, with a fillet, and the uraei of the South and North  $\begin{bmatrix} 1 \\ 1 \\ 1 \end{bmatrix}$  are fastened over his forehead. His tunic is held in position by a belt from which hangs an animal's tail. Behind one figure of the king stands "the royal mother, royal sister, Queen of Kash,  $\begin{bmatrix} 1 \\ 1 \\ 1 \end{bmatrix}$  Thesmaru, or Thesmaneferru (?)"; and behind the other stands "the royal sister, great wife Behtalis(?)"  $\begin{bmatrix} 1 \\ 1 \end{bmatrix}$   $\begin{bmatrix}$ 

The royal mother wears a close fitting cap sumounted by the uraeus of royalty, and the "great wife" wears the vulture headdress, with the disk, horns and plumes. Each lady holds a sistrum in one hand and pours out a libation with the other. The god says, "I give unto thee life and all serenity, all stability, all health, and all joy of heart. I give unto thee the years of Eternity and Everlastingness." The stele is dated in the 33rd year of the king's reign, and it is clear that Hersatef was a strong king, that his soldiers rejoiced in his numerous expeditions, and that the spoil which he brought back from them and shared with Amen-Ra made the priesthood of that god content. In respect of the number of his raids, and the area of his conquests he may well be compared with the great warrior Pharaohs, and styled the Thothmes III of Nubia and the Sūdān. The text, after enumerating the king's names and titles, goes on to say that before Hersatef became king a vision was given to him. In it he saw Amen of Napata come to him, and look at him with kindly eyes, and bind the crown of Nubia on his head, and tell him to go into his temple in Napata. Hersatef was afraid, and asked a sage to interpret the dream, and the old man told him, "Let thy hands be active; build and build strongly." They (the text does not say who) took him into the presence of Amen, and told him "to ask the god for the crown of the Land of the Blacks." The god replied, saying: "The crown has been given to thee. I will give thee the Four Quarters of the earth, good water, the sky and abundant rains. I will put thine enemies under thy sandals, no king shall march against thee. He who

comes to attack thee I see his arm and legs drowned in the Great Nile." The king adds that Amen gave him these things. He then journeyed to the temples of Amen in Gem-Aten and Per-Nebes, what Amen of Napata had said. This means that Hersatef went to the three other provinces of Nubia to be recognized as king by their priesthoods. He rebuilt a temple in Tara of the South, and decorated the temple of Amen of Napata with gold, and built a new sanctuary (?) of acacia wood which he had brought from Arkaret, and overlaid them with gold. He then made gold rings for Amen, and figures of gods, rams' heads, beads, etc. For the sanctuary he made vessels of silver and bronze, lampstands, censers, shovels, etc., and he gave to the god much myrrh, incense and honey. He rebuilt the "temple of one thousand years"  $\begin{bmatrix} 1 \\ 1 \end{bmatrix}$  $\int_{0}^{\infty}$ , with a colonnade, a byre for cattle, and to Amen he gave 500 oxen, and 100 slaves, fifty men and fifty women, and he said to the god, "Could a list be made of the things that I gave thee? I gave thee whatever I was asked to give; they gave me the order [and I gave]." The expeditions of the king were as follows:

Year 3. Raid on Mett , great slaughter of the enemy.

Year 5. Second raid on Mett, and fight at the city of Neruar  $\mathcal{A} = \mathcal{A} = \mathcal{$ 

Year 6. Third raid on Mett, and capture of bulls, cows, asses, sheep, goats, slaves male and female, and gold. The prince sent his submission, saying, "Thou art my god, I am thy servant, I am a woman." Gift of cattle to Amen.

Year II. Raid on Aqna ('A $\kappa u \eta$ ?) and capture of the city, whose chiefs Barga and Sa-Amen had fled to Syene. Kasau the Nubian general slew both fugitives and killed many men.

Year 16. Raid on Mekheti (?), with horsemen and bowmen; defeat of the enemy after a great fight, and looting of cattle.

Year 18. Raid on Barua (Meroe)  $\begin{array}{c} & & & \\ & & \\ & & \\ \end{array}$ ; utter defeat of its chief Kherua  $\begin{array}{c} & & \\ & & \\ \end{array}$ , and great slaughter of the enemy. Year 23. Second raid on Rehrehsa, and slaughter of Arua  $\begin{array}{c} & & \\ & & \\ \end{array}$ , chief of the district of Meroe. Defeat of Shaikaru  $\begin{array}{c} & & \\ & & \\ \end{array}$ , with whom Hersatef had made a treaty.

Year 35. Second raid on Mekheti. The enemy were killed to a man, and the Nubians carried off everything in the city.

The text ends with an account of further building operations of the king, and a list of the festivals at which Osiris, Isis, Horus, and Anher appeared in the cities of Merce, Mertet, Karr, Sehrara, Karatet, Meshat, Artenait, Napata, Nehanat, Per-Kem and Per-Nebes. The positions of these cities, with the exception of Merce, are unknown, but they were probably all on the Island of Merce. It seems that Hersatef was attempting to seize all the region between Abu Hamad and Khartūm, and to gain possession of all the caravan routes from Abyssinia into Egypt.

#### THE STELE OF PANKH ALURU

He was an ancestor, if not the father or grandfather, of Nastasen, whose stele is described in the next paragraph; he was born at Taheh raised, the position of which is unknown.

#### THE STELE OF NASTASEN

The stele of this king was found at Jabal Barkal and is now in the Egyptian Museum in Berlin. He was a native of Meroe and was called by Amen to come to Napata and rule Nubia. He set out forthwith, and reached the town of Asțmursa in one day, and passing through Taḥeḥ and the vineyard planted by Pānkh Aluru arrived at Napata, from which city he sent a messenger to Dongola (Tengul  $\longrightarrow$   $\square$   $\square$   $\square$  to announce his arrival. He went into the

temple of Amen, and the god gave him the crown of Hersatef and the might of Pānkh Aluru. He also gave him sovereignty over the land of Kenset, *i.e.* from Napata to Philae, and the land of Alu 1000, *i.e.* all the land as far south as Kharṭūm, and the Nine Nations who fight with the bow, and the lands on both sides of the Nile, and the Four Quarters of the earth. Nastasen thanked the god with his whole heart, and acknowledged that it was he alone who had made him king. Having danced before Rā 10000 he slew two oxen and offered them up as a sacrifice, and went and sat on the Golden Throne 10000 in the Golden Apt under a parasol, or umbrella 10000 f, and received the acclamations of the people, who said "He shall reign as king, and dwell with us in Barua (Meroe)."

The coronation ceremonies being ended, he sailed down the river to Per-Gem, a town near the head of the Third Cataract, where he worshipped the local Amen, who confirmed him in his sovereignty, and with gracious words acknowledged him to be king of Nubia. There too Nastasen went up and sat on the Golden Throne. He then proceeded to Per-Nebes, a town probably near Wādī Halfah, and worshipped the local Amen, who appeared to him and gave him his own leather-bound club(?) = 0, and after holding converse with the god he went up and sat on the Golden Throne. On his return to Napata he reported to Rā the gracious words which Amen of Per-Gem and Amen of Per-Nebes had spoken to him, and once again he danced before Rā and slew two oxen as sacrifices. Yet another deity remained to be visited, and he went to Tart (position unknown), and appeared before his "beautiful mother" Bast, who took him to her bosom, gave him her left breast, and put into his hands her staff, promising him as she did so old age and happiness.

On his return to Napata Nastasen endowed Amen with four gardens and 36 slaves to tend them, vessels of incense and honey, three measures of myrrh, gold figures of Amen of Gem-Aten and Horus, 13 vessels of *tchām*, or white gold, copper vessels, oxen, cows, etc. The record of Nastasen's fights now begins. The first

ΒI

4

foe to attack him was the chief Kambasuten f(x) = f(x), who was believed by some Egyptologists to be the Persian king Cambyses, who as we know attempted to invade Nubia about B.C. 525 or 524, but failed to advance far into the country because nearly his whole army died of starvation. Nastasen says that he sent out his bowmen against him from Tchart, that he utterly defeated and routed the enemy, and captured his arms, and boats, and cattle, and laid waste his lands. This statement seems to show that whoever Kambasuten was he was not Cambyses, but the arguments for and against the view that he was are well set forth by Schafer in *Regierungsbericht des Konigs Nastasen*, Leipzig, 1901, pp. 9, 10. From the spoil Nastasen gave gifts of cattle to various cities, and to Amen 12 pectorals, a lamp, 300 cattle, 300 sheep, and 200 men (slaves), and 110 slaves, both male and female, whom he had captured in Retheq, Upes, and other districts.

His next expedition was against Aikhentkat, chief of the country of Mekhsentgenn. He utterly defeated the enemy, captured the chief, slew a large number of men, and carried off all the women, a large quantity of gold, 209,659 cattle, 505,349 cows, calves, sheep and goats, 2236 women, and 322 aqit  $\Box \Box \Box \Box$  of the town of Katalti  $\square \square \square \square \square \square$ , and left the remnant nothing to eat except the scrub which grew on the river banks. Of the spoil he dedicated to Amen a lamp, 12 aqit, 2 copper lamp stands, and 6 pectorals, and he opened the doors of the temple of the Gold Ox  $\mathbb{R}$ which was the image (?) of Amen of Napata "his good father." His third expedition was against the lands of Rebal and Akalkar such a large quantity of gold that it could not be counted, 203,216 cattle, 603,107 cows, calves, sheep and goats, and all the women, and "everything" which could be used as food. His fourth expedition was against Arersa of Masha and carried him off with much gold, 22,120 cattle, 55,200 cows and calves, sheep and goats, and gave them all to Amen of

Napata. In his fifth expedition he invaded Mekhsherkhert and captured its chief and great numbers of cattle. In his sixth and last expedition he captured the chief of Maikhentkat (?) and all his women, and cattle—35,330 oxen and bulls, and 55,526 cows and sheep—and a large quantity of cattle. Nastasen's great raids were made on the districts on the east side of the Nile, and the later ones on the large cattle-owning tribes on the west bank, the modern Bakkārah.

When Nastasen returned to Napata messengers were sent to him who reported that certain offerings which had been made to the temple of Gem-Aten by Aspelta had been carried off by raiders who had come from the district of Meti people of Gem-Aten asked that soldiers might be sent to recover it, and to punish the enemy. Whether Nastasen sent soldiers to seek for the stolen treasure is not clear, but there is no doubt that the thieves got away with their spoil At length Nastasen made good the loss to the temple of Gem-Aten, saying, "It was Amen of Napata who gave these things to me, and I give them back to Amen of Gem-Aten." And when the temple of Bast of Thert was raided by the men of Meti, and gifts made by Aspelta were carried off by them, Nastasen made good the loss. In return for these acts Amen of Gem-Aten gave him his bow, and Bast gave him an amulet (?) called ennu n his life should be long. The king ends his inscription with the words, "O Amen of Napata, my good Father, thou hast performed all these things for me. Thou hast made my riches great, thine arm is strong. Verily, O Amen of Napata, my good Father, the words which thou utterest with thy mouth cannot come to nought. Verily when thou closest thy mouth no man beneath the heavens hath the wherewithal to feed himself." It is unfortunately impossible to assign a date to the reign of Nastasen, but judging by the style of the language of his inscription, he must have been one of the last of the kings of Napata who were descended from Piankhi the Great, or one of the first of a new line. Some authorities place his reign as late as the beginning of the second century B.C., but this I believe to be too late, unless Southern and Northern Nubia had become two separate kingdoms.

4-2

### NUBIA IN THE PTOLEMAIC PERIOD

There is no evidence that the Ptolemies waged war against the Nubians, or raided their country, although they were fully aware that slaves, gold, ebony and ivory came from the regions south of Philae, but it seems that they endeavoured to obtain possession of the wealth of the Sūdān by means of "peaceful penetration." Diodorus says (xx. 58 ff.) that Eumachus the general made an expedition into "higher Africa." He passed over a high mountain 200 stadia in length, which was full of cats, and entered a country which was full of apes; the apes lived in the houses and were worshipped by the people of Pithecussae. The country he reached cannot be identified, but it was situated in some part of the Sūdān where apes (baboons) abounded. The same writer tells us that Ergamenes, the king of Nubia, was brought up at the court of Ptolemy II at Alexandria, and that he was trained in the Grecian discipline and philosophy. How Ergamenes came to be there is not known, but there is little doubt that through him Ptolemy hoped to gain dominion over Nubia, or at least over the gold mines in the Wadī Ulāki in the Eastern Desert. The king called Ergamenes by Diodorus has been identified with the builder of the little temple of Dakkah in Lower Nubia, on the walls of which his name appears thus :

#### Tet-ānkh-Amen, emanation of Rā, Rā, Arq-Amen, everliving beloved of Isis.

Whether as a result of this intercourse with the Greeks, or whether it was due to his natural independence is not clear, but he set a precedent in the history of his country which is remarkable. The priests of Amen at Meroè (Napata?) had supreme power, and whenever they came to the conclusion that their kings had reigned long enough, they had been in the habit of sending messengers to them commanding them to put themselves to death. They expected such commands to be regarded as expressing the will of the god Amen, and to be obeyed forthwith. When Arq-Amen was king the priests -ent him in the usual way a command to kill himself, but instead of obeying them, he collected a considerable number of

soldiers, and marched with them to the Golden Temple (*i.e.* Per-nub , the House of Gold), and cut the throats of all the priests, and so put an end to the custom and the absolutism of the priests once and for all. In the temple of Arq-Amen at Dakkah the king is seen making offerings to Osiris, Isis, Horus, Amen-Rā, Mut, Khensu, Thoth and Tefnut, but he was a devotee of the god Ariḥesnefer, and the reliefs which he contributed to the temple of Ptolemy IV at Philae have figures of this god sculptured upon them.

The policy of Ptolemy II in respect of Nubia and the Sūdān is well illustrated by the inscription on a stele of this king which was discovered at Per-Tem (*i.e.* Pithom, in the Wādī Tūmīlāt) by Naville in 1884. (See The Store-city of Pithom, London, 1885; and Brugsch, Aeg. Zeit., 1894, p. 74; and Sethe, Urkunden, G.-R. Zeit., Leipzig, 1904, II. 81.) He sent a fleet of ships to what in the early texts is called the "land of Punt" (he calls it Khemtithet  $\left( \left( \begin{array}{c} \begin{array}{c} \begin{array}{c} \end{array} \right) \\ \begin{array}{c} \end{array} \right) \\ \begin{array}{c} \end{array} \end{array} \right)$  and the captain of these sailed to the "uttermost part of the Land of the Blacks" \_\_\_\_\_\_ [] \_\_\_\_, i.e. Sūdān, and brought back products of that region which were beloved of the king and Queen Arsinoë. He likewise founded the city of Ptolemais Epithēras, not far from the modern Sawākin, and from the "hinterland" he brought large numbers of elephants which were shipped to Egypt. The scribe who wrote the text is correct in saying that "the like of this was never before done for any king in all the earth." The inscription ends with the statement that Ptolemy holds Egypt in his grasp, and all the lands of the South bow before his will, and all the Nine Nations [of Nubia] who fight with the bow are beneath his sandals. All this was undoubtedly true, and Ptolemy had brought about his conquest not by means of raids and wholesale pillage and slaughter, but by merchant caravans and the encouragement of trade.

The portion of Northern Nubia that was of special interest to the Ptolemies was the Dodekaschoinos; this contained twelve Schoinoi  $\int \sum \Lambda_{11}^{n}$  or one hundred and twenty stadia, and it probably represented some ancient division of the country made in

very early times. Originally the Dodekaschoinos represented the tract of land which the kings of Egypt set apart for the maintenance of the temples on the Island of Philae. It is difficult to describe exactly the extent of this tract of land, but its length was probably between ninety and one hundred miles. The principal towns in it were : Parembole (Dābūd); Taphis, with Contra-Taphis (Tāfah); Talmis, with Contra-Talmis (Kalābshah); Tutzis (Garf Husēn); Pselcis (Dakkah); Contra-Pselcis (Kubbān); Tachampso (Kūrtah); and Hierasykaminos (Miharrakah). The last-named town marked the southern limit of the Dodekaschoinos.

Ptolemy IV went on elephant-hunting expeditions in the Sūdān, and apparently developed a trade in elephants. He did not attempt to reach the region where elephants abounded by way of the Nile, for his expeditions started from forts on the west coast of the Red Sea and worked their way inland from them A limestone slab inscribed in Greek with a dedication to Ares by Alexandros, general of the elephant-hunts in the reign of Ptolemy IV (B.C. 222-205), was found on the Island of Meroe and is now in the British Museum (No. 958). It was first published by Hall (Classical Review, vol. XII. 1898, p. 274). Ptolemy IV built a chapel in front of the temple of Arg-Amen at Dakkah, Ptolemy IX built the pronaos, and the other portions of the temple as it now stands were built by a Roman emperor, probably Augustus or Tiberius. The temple is dedicated to Thoth and is oriented due south. Another Nubian king who flourished in the time of the Ptolemies was "King of the South and North, Taaenrā-setepenneteru, Son of Rā, Atchakharamen, the everliving, beloved of Isis," whose cartouches are found on the walls of the temple of Dabud, written thus:

Though it is impossible to assign exact dates to the beginning and end of the Nubian kingdom at Napata, a general idea of the period of its existence may be gained by considering the evidence which has been collected by the members of the Boston-Harvard Expedition to the Sūdān. Its leader Dr Reisner and his assistants have excavated the pyramid fields of Kurru (or Kuraw), and Nūri near Jabal Barkal, and the three pyramid fields on the Island of Meroë near Bagrawīr, or Bagrawīyah, and as a result have obtained

much information of great importance for the study of Nubian chronology in the first millennium before Christ. The oldest pyramid field at Napata is at Kurru, where they found the pyramids of all the kings of the XXVth Nubian Dynasty of Egypt, except that of Tirhākāh, and some 15 other tombs. The pyramids were those of Piānkhi the Great, Shabaka, Shabataka and Tanutamen, Among the 15 other tombs was probably that of Kashta, the father of Piānkhi, and the last pyramid tomb built at Kurru was that of Tanutamen. The next oldest pyramid field at Napata is Nūri where the Expedition discovered the pyramid tomb of Tirhākāh, the largest in Nubia, and the pyramids of 19 other kings, including the pyramid of Nastasen, who was buried at Nüri though he reigned in Meroe. Piānkhi was reigning at the beginning of the second half of the eighth century B.C., and we know that Tanutamen fied from Egypt before the advance of the Assyrians and their king Ashurbanipal about B.C. 661 or 660. We may say then that the first six kings of the dynasty founded by Kashta, ie. the Ist Dynasty of Napata, lasted for about 100 years, i.e. from 750 B.C.-650 B.C., the average length of their reigns being 161 years. Taking the same average for the 19 kings buried at Nūri we may say that the total length of their reigns was about 314 years; therefore the rule of the kings of Napata came to an end about B.C. 336. Reisner makes the average reign to be 17 years, and thinks that the 26 kings reigned for 442 years; his approximate dates are as follows :

1.	Kashta	B.C.	750.	14.	Netaklatathamen	B.C.	533.
2.	Piānkhi	,,	744.	15.	Kargamen (?)	>3	513.
3.	Shabaka	"	710.	1б,	Astabarqamen	"	503.
4.	Shabataka	33	700.	17.	Asäsheraq (?)	,,	478.
5.	Taharq	,,	688.	18,	Nasakhmat (?)	37	458.
б.	Tanutamen	23	663.	19.	Maluibamen (?)		453-
7.	Atlenersa	.,,	653.	20.	Talakhamen	,,	423.
8.	Senkamenseken	53	б43.	21.	Herinutarekamen	33	418.
9.	Anlamen		623.	22.	Bagkakeren		398.
10.	Aspelta	,,	593.	23.	Hersaatef	,,	327.
<b>11.</b>	Amtleg		568.	24.	Pankhaler (?)	21	362.
I 2.	Malnegen	33	553.	25.	Akhratan	22	342.
13.	Nelmai	1)	538.	2б,	Nastasen		328.

For Reisner's views on Nubian Chronology see his Report in Harvard African Studies, vol. II. pp. 1-64; the Boston Bulletin, Nos. 97 and 112; Sudan Notes, vol. II. p. 237 ff.; Jul. Eg. Arch., vol. IX. p. 34 ff.

We may therefore assume that the line of kings founded by Kashta at Napata came to an end about the middle of the 4th century B.C. and that the sovereignty passed into the hands of the kings of Meroë then or soon afterwards. From the time of Piānkhi the Great the northern part of the Island of Meroë was ruled either by the son of the king of Napata or by some nominee of his who had Meroë for the seat of his government. The prince of Kash who was appointed by the kings of Egypt most probably had a deputy there who collected the "tribute" and taxes on caravans which had to be forwarded to Thebes, but when Piānkhi conquered Egypt he obtained the right to make his son or some official his deputy in Meroë. As the power of the kings of Napata declined, their deputies at Meroë arrogated to themselves new authority, and at the end of the 4th century B.C. were strong enough to declare their independence and ultimately to establish themselves as kings of Napata.

#### THE KINGDOM OF MEROË

The successor of Nastasen (about B.C. 328-308) reigned at Meroë, and was buried at Napata (Jabal Barkal), but the greater number of the Merortic kings reigned at Meroë and were buried in pyramid tombs about two miles from the town. According to the table published by Reisner (Inl. Eg. Arch., vol. IX. p. 35) 33 kings and 12 queens were buried at Meroë and seven kings and eight queens at Jabal Barkal, and there are five other royal tombs at Meroë and three at Jabal Barkal. For chronological purposes the tombs of the kings are the most important, but it seems clear, in view of the tradition that queens reigned at Meroë, that their tombs must also be taken into condition. If we assign to the reigns of the 40 kings an average length of 15 years, and assume that the first of these began to reign early in the 3rd century B.C., the last of them will have reigned at the end of the 3rd or beginning of the 4th century A.D., i.e. the series of 40 kings reigned about 600 years. Reisner gives a higher average, namely 17 years and about six months, and

he thinks the rule of the kings of Napata and the kings of Meroë 62 in all, lasted for 1105 years, viz. from B.C. 750 to A.D. 335. As the whole of the material collected by the Harvard-Boston Expedition has not yet been published it is possible that when this has been done some modifications of the figures will have to be made, but on the whole the available evidence suggests that the figures quoted above are approximately correct. At all events they form a useful base for the purpose of making deductions as to the chronology of one of the most difficult periods of Nubian History.

The kings of Meroë, like the kings of Napata, adopted the titles of the Pharaohs, called themselves sons of Rā and wrote their prenomens and nomens in cartouches. Thus the first Meroïtic 20 king of Napata was called ៰៱៰ "King of the South and the North KHNEM-AB-RA, son of Ra, ARKEKAMEN." He was succeeded by 0410 King of S. and N., Lord of the Two Lands, NEFERABRAANKH; Son of Rā, Lord of Crowns, KALTALA, which was probably a Nubian name. Several kings adopted the 081 KHEPERKARA I to same prenomen, and thus we find ⊙ ∽ [] Merkarā I and II, and ( 011-Nebma-IV. ātrā I and II. Copies of many of the cartouches from Napata and Meroë will be found in Lepsius, Denkmäler, Abth. v, and in his Königsbuch; for a corrected and complete list we must wait until all the material collected from the excavations made in Northern Nubia and at the pyramid fields of Napata and Meroë has been published. For the excavations see Garstang, Meroë, the city of the Ethiopians, Oxford, 1911; Interim Report, Liverpool, 1910-14; Reisner, in Sudan Notes, vol. 5, p. 173 ff., and Jul. Eg. Arch., vol. IX. p. 34 ff.; and Budge, Egyptian Sūdān, vol. I. p. 337 ff. For the Meroïtic inscriptions see Brugsch, Aeg. Zeit., Leipzig, 1887, p. 75 ff.; Griffith, Jnl. Eg. Arch., vol. 111. p. 25 ff., vol. IV. pp. 21-27

and p. 159 f.; *Merostic Inscriptions*, Parts I and II, London, 1911-12. For copies of the reliefs on the funerary chapels of the pyramids of Meroe and general views of the pyramids see Cailliaud, *Voyage à Méroé*, Paris, 1826-28; Lepsius, *Denkmaler*, Abth. V.; and Hoskins, *Travels in Ethiopia...history of the ancient kingdom of Meroë*, London, 1835.

On the death of Cleopatra Egypt became a Province of the Roman Empire, and the Emperor Augustus appointed Cornelius Gallus Prefect of his new dominion, B.C. 30. A list of the Prefects of Egypt from Cornelius Gallus (B.C. 30-27) to Lucius Julius Vestinus (A.D. 59-62) will be found in Chaine, La Chronologie de Temps Chrétiens de l'Égypte et de l'Éthiopie, Paris, 1925, p. 238. A revolt had broken out in Upper Egypt, and Cornelius Gallus advanced to Coptos and Thebes, the headquarters of the rebels, and suppressed the rising with little difficulty. The Thebans had been supported by the Nubians who, having enjoyed peace during the reigns of the Ptolemies, greatly resented the claim which Rome made to the sovereignty of their country. Cornelius Gallus next proceeded to Syene, where he summoned the Nubian chiefs of the district called "Triakontaschoinoi," which extended from Philae to the foot of the Second Cataract, and came to an understanding with them. He granted to them their independence, but made it quite clear to them that the right of Rome to their country was paramount. (See Strabo XVII. I. § 53; Dion Cassius, LI. 9. 17.) A trilingual inscription in hieroglyphs, Greek and Latin, found at Philae by Col. H. G. Lyons, records the suppression by the Romans of a revolt B.C. 29, and the agreement which the Prefect made with the Nubians must date from this or the following year (Lyons, Report on Philae, p. 29). Cornelius Gallus ruled Egypt for four years, and was deposed by Augustus and committed suicide B.C. 26. He was succeeded by Gaius, Aelius Gallus, who quelled a revolt in Alexandria, and Petronius, who spent 18 months in trying to subjugate Arabia Felix. Whilst he was thus engaged the Nubians seized their opportunity and attacked the Roman garrison at Syene, captured the town and Elephantine and Philae, and then advanced northwards and invaded the Thebard. They overthrew the statues of Caesar, and enslaved the inhabitants and extorted from them heavy payment of produce of all kinds.

When the extent and seriousness of the revolt were understood in Rome, Petronius, the successor of Aelius Gallus, was despatched with 10,000 infantry and 800 cavalry to crush the rebels, whose army was reported to contain 30,000 men. The Nubians either fled or were driven to the south by Petronius, and they assembled their forces in Pselchis, the modern Dakkah. Thither Petronius followed them and opened a parley with them, and demanded the restitution of the things they had carried off from Egypt, and a declaration of their reasons for revolt. When they complained of the oppression of the monarchs, Petronius told them that they were not the lords of the country of which Caesar was the overlord and sovereign, The Nubians asked for a truce of three days in which to think matters over, but as at the end of this time they had made no suggestion of submission Petronius attacked them, and forced them to fight. There could only be one result of the fight, viz. victory for Petronius. The bows and arrows, skin shields, clubs and spears, availed the natives little, and the Nubians, undisciplined and poorly armed, were utterly defeated. Those who escaped with their lives fled to the desert, or swam to an island in the river, or hid themselves in the houses of the town. Among the fugitives were the generals of Candace, a Meroitic queen of Napata, who probably had been sent by their mistress to direct the revolt. Petronius pursued those who fled by river in boats and rafts and, having captured them all, despatched them to Alexandria. He then attacked the town of Pselchis, and captured it about B.C. 20, and either killed or made captives its inhabitants. Strabo says that Petronius next went to Premnis, a strong city, "travelling over the hills of sand, beneath which the army of Cambyses was overwhelmed by the setting in of a whirlwind." Now Ptolemy and Pliny both call this place "Primis" and Primis has been identified with the ruined fort of Kasr Ibrim, i.e. the Fortress of Ibrīm, which stands on a high rock on the last bank of the Nile about 120 miles to the south of Aswan. This Petronius could easily have reached by boat, and therefore the mention of "hills of sand" by Strabo is difficult to explain. The monuments and inscription found near the village and fortress of Ibrim show that the site was occupied by the troops of Thothmes III, Amenhetep II, Seti I and Rameses II, all of whom

recognized its strategical value and importance. The Romans built a fort there, as also did Lord Kitchener. Petronius captured Premnis, or Primis, and then advanced to Napata, "the royal seat of Candace" whom Strabo describes as ανδρική τις γυνή πεπηρωμένη τὸν ἕτερον τῶν ὀφθαλμῶν, "a masculine woman who had lost an eye." We are not told what route he followed in going to Napata, but, as hills of sand are mentioned, it is possible that he followed one of the caravan routes on the east bank and, passing through a part of the great desert between Wadi Halfah and Abu Hamad, came to the Nile either at Dongola or at Marawi, quite near to Napata. Candace had retired to some stronghold in the neighbourhood, leaving her son in charge of Napata. She sent envoys to Petronius to treat for peace, and offered to give up the prisoners she had taken at Syene, and to restore Caesar's statues. Her proposals appear to have exasperated Petronius, who proceeded to attack Napata forthwith, and the capital of Nubia fell into his hands. Candace's son fled during the attack, and nothing more is known of him. Petronius made prisoners of the inhabitants, and then, deeming it unwise or impracticable to advance to the town of Meroë on the Island of Meroë, about which he must certainly have obtained a considerable amount of information, he collected the spoil from Napata, and destroyed the temples and other buildings, and returned to Primis. He fortified Primis and placed a garrison there, with supplies sufficient to maintain four hundred men for two years. He sent one thousand of the prisoners to Caesar as slaves, and the rest were sold by public auction. Many of the prisoners died of privation and diseases. The Nubians then repeated the tactics which they had practised for three thousand years or more. As soon as Petronius left Candace appeared from the stronghold where she had hidden herself on the advance of the Romans, and having collected an army of several thousands of men she came down the river with them and attacked the Roman garrison at Primis. Petronius heard of their coming and went to the assistance of the garrison, and managed to get into the fortress before the arrival of the Nubians from the south. Candace sent envoys with renewed suggestions for peace, but he refused to treat with them and referred them to Caesar. When they replied that they did not know who Caesar was, or where he was, he appointed

men to conduct them to Caesar, who was then at Samos. When they arrived, and were taken into the presence of the emperor, they pleaded Candace's cause to such good purpose that he granted them all their petitions and remitted the tribute due from them.

In his description of the work done by the Harvard-Boston Expedition at Jabal Barkal, Reisner states that he found traces of the restoration of two parts of the temple of Amen, which was practically built by Piankhi the Great, and was partially destroyed by Petronius between B.C. 23-20. The restoration of the inner 00 walls of one part bear the prenomen Kheper-ka-Rā, and that of another part gives the name of a king whose prenomen Ankh-ka-Rā. A restoration of the sanctuary also was 0 gives the son-of-Ra name of a king whose prenomen Reisner reads Nd-ka-mn. All these restorations were made about the same time. Whilst clearing one of the pylons an inscription was found on which were inscribed the prenomen of a king and parts of his Nebti and Golden Horus names, and Reisner thinks that the son-of-Rā name of this king was Nd-ka-mn, or Nud-ka-men. Now, there are no less than four Nubian kings whose prenomen was , but only one of their nomens resembles Nud-ka-men, Nut-kamen, or Nut-gamen. viz. thought to be the Egyptian and this is equivalent of Nithkamni, or Nutkamen. Thus there is little doubt that the king who restored one part of the temple of Amen at Napata after the destruction wrought by Petronius was Netekamen, and if this be so he must have reigned at Napata after B.C. 23-20. Another part of the temple was restored by the crowntitit prince, called in Meroitic Sharkrer ; he was a son of Netekamen, whose prenomen was and thus the two restorations must have been carried out within a

few years of each other. Of the acts of Netekamen nothing is known; according to Reisner he reigned from B.C. 15 to A.D. 15, and for a part of this time in conjunction with Mantari in Egyptian , whose prenomen was Merkarā

The recent excavations at Napata and Meroë have supplied no information about the "masculine woman who had lost an eye," who dared to try conclusions with the might of Rome by attacking the garrison at Primis. Strabo calls her by her title "Candace," and not by her name, and as all the queens of Napata and Meroë bore this title it is not easy to identify her. Of the meaning of this title and its origin, nothing is known, but it is certainly very old. and was probably the official designation of the head of some great tribe in southern Nubia. The Candace mentioned by Strabo seems to have been a widow, at all events there is no talk of any husband. and to have ruled independently at Napata and not at Meroë. Her power was broken by the Romans, but of her doings after her defeat nothing is known. She is said to have been the last ruler of Napata who was buried at Napata, and pyramid No. X is supposed to have been her tomb (see Inl. Eg. Arch., vol. IX. p. 63). After her death the kings of Meroë were the overlords of all Nubia and the Island of Meroë.

#### CLASSICAL WRITERS ON NUBIA AND MEROË

According to Herodotus (II. 29) Meroë was a journey of 56 days from Syene; 4 days to Tachompso, 40 days by land from Tachompso and 12 days by boat to Meroë, "which is said to be the capital of the Ethiopians." The only gods worshipped there are Jupiter (*i.e.* Amen or Amen-Rā) and Bacchus (*i.e.* Osiris). Another journey of 56 days brought the traveller to the country of the Automoli, or descendants of the 240,000 soldiers who deserted from Psammetichus, who were called ' $A\sigma\mu d\chi$ . This country must have been situated in some part of western Abyssinia. In Ethiopia there is much gold, elephants abound, and the country produces trees of all kinds and ebony. The men are taller, handsomer, and longer lived than anywhere else (II. 114). Cambyses sent spies into

Ethiopia to find out if the "table of the Sun" really existed in that country (III. 17). This table of the Sun was a meadow in the skirts of the city of the "long-lived Ethiopians," who dwell in that part of Libya which borders upon the Southern sea. It is full of the boiled flesh of all manner of beasts, which the magistrates are careful to store with meat every night, and where whoever likes may come and eat during the day. The people of the land say that the earth itself brings forth the food. Cambyses sent to Elephantine for some of the Ichthyophagi who knew the Ethiopian language, and when they arrived he told them what to say; he despatched them into Ethiopia with the following gifts : a purple robe (robe of honour?), a gold necklace, armlets, an alabaster flask of myrrh and a cask of palm wine. The Ichthyophagi duly delivered the message of Cambyses, and presented his gifts to the king of the Ethiopians, who was not deceived as to the real intent of Cambyses. The dye of the purple robe suggested to him deceit, the neckchain and armlets he regarded as fetters and said they had much stronger ones, the myrrh, like the purple dye, suggested to him deceit, but having drunk a draught of wine he was greatly delighted. In answer to his questions the Ichthyophagi told him that the king ate bread made of wheat, and that no Persian lived longer than 80 years. In answer to the questions of the Ichthyophagi the king said that most of his men lived to be 120 years old, and some even more, and that they ate boiled flesh and drank nothing but milk. They owed their long life to the water of a certain fountain in which they washed, and the water thereof made their skins glossy and sleek as if they had bathed in oil, and the odour that rose from the water was like the perfume of violets. The king then led the spies into his prison where they saw that all the prisoners were bound in fetters of gold, for copper was the rarest of all the metals and the most valuable. The spies were then shown the "table of the Sun," and the coffins of the Ethiopians, which were made of crystal and were cylindrical in shape. The dried bodies of the dead were covered with lime plaster, on which was painted portraits of the deceased persons, and then inserted into the crystal cylinders, through which they were plainly visible. Each body was kept in the house of the next of kin for one year, and first fruits and sacrifices were offered to it. When the year is

ended, the crystal coffin with its contents is removed from the house and set up on a piece of ground near the town. Before the spies left the king gave them a bow for them to carry to Cambuses. and he told them to tell him that when the Persians could pull a bow of the stiength of this easily their king might come with an army of superior strength against the king of the Ethiops. Meanwhile let him thank the gods that they have not put it into the heart of the sons of the Ethiops to covet countries which do not belong to them (III. 18-21). When the spice returned to Egypt and delivered the message of the king of Ethiopia, Cambyses was filled with wrath, and set out with a portion of his forces to invade Ethiopia. Before they had marched one-fifth of the way their supply of provisions failed. They first killed and ate their beasts of burden, and then lived for a short time on grass and herbs. which came to an end as soon as they reached the sandy deserts. Here they were reduced to eating each other. When Cambyses heard that cannibalism had broken out among his troops, he abandoned his invasion of Ethiopia, and retreated to Memphis by way of Thebes, having lost the greater part of his army.

Herodotus mentions (II. 104) that the Ethiopians are blackskinned and have woolly hair, and that they practise circumcision.

According to Strabo (I. 2. § 25) Ethiopia runs in the same direction as Egypt, and resembles it both in its position with respect to the Nile, and in its other geographical circumstances. It is narrow, long, and subject to inundation; beyond the reach of this inundation it is desolate and parched, and unfitted for the habitation of man; some districts lying to the east and some to the west [of the river]. For the mode of life [of the Ethiopians] is wretched; they are for the most part naked, and wander from place to place with their flocks. Their flocks, herds and dogs are small. The story of the Pygmies arose from the diminutive size of these people (XVI. 4 2. § 1 ff.). They live on millet and barley, from which a dink is prepared They use butter and fat instead of oil. There is no fruit except that grown in the royal gardens. They eat grass, small twigs of trees, the lotus and roots of reeds. They live also upon the flesh and blood of animals, milk and cheese. They worship their kings, who are secluded in their palaces as gods. Their largest royal seat is the city of Meroe, of the same



A TYPICAL VILLAGE IN SOUTHERN APASSINIA



VITW OF THE VILLAGE OF KASSAM NEAR I VOID IN 1537 PROVISESSES PROVISES THAT PO

name as the island, the shape of which is said to be that of a shield. Its length is about 3000 stadia, and its breadth 1000 stadia; but its size is perhaps exaggerated. It is very mountainous and contains great forests. The inhabitants are nomads, who are partly hunters and partly husbandmen. It contains mines of copper, iron, gold, and precious stones of various kinds. On the Libyan side there are great hills of sand, and on the Arabian side continuous precipices. There are the rivers Astaboras (the Atbara), Astapus (Blue Nile) and Astasobas. The houses are made of palm trunks split longitudinally and palm branches, and bricks, Rock salt is found there as in Arabia. The palm, persea, ebony and carob trees abound. The animals hunted are elephants, lions and panthers. There are also serpents which will fight elephants, and many kinds of wild animals which flee for shelter from the hot, waste districts to the marshes. Above Meroë is the large lake Psebo (i.e. Sana), in which is a well-inhabited island. The Libyans and Ethiopians contend with each other for the possession of the islands and the banks of the river, the former occupying the left bank and the latter the right. The Ethiopians use bows made of fire-hardened wood four cubits long, the women are also armed and wear copper rings in their noses. Some wear sheep-skins, and some go naked, or wear loin-girdles made of sheep-skins or plaited hair. They believe in an immortal God who created the universe, and a nameless mortal god, whose nature is undefined. Kings and royal personages are regarded as gods, and men from whom benefits have been received. It is thought that some who dwell in the hot regions have no god at all; they curse the sun when he rises, and abuse him because he burns their bodies, and they hide in the marshes. The Meroites worship Hercules, Pan and Isis, and another barbaric god (Jupiter?). Some tribes throw the dead into the river: others keep them in cases of hyalus in their houses or in mud coffins. Their most solemn oaths are sworn by the dead. Kings are chosen for their personal beauty, or bravery, or riches, or breeding of cattle. The priests are all powerful and sometimes order their king to commit suicide, and appoint a successor. One of their kings refused to do this, and, taking his soldiers, went to the temple and slew the priests. If the king be mutilated in any way his bodyguards mutilate themselves so as to resemble him; and if necessary they will die with him.

ΒI

5

The information about "Ethiopia" supplied by Diodorus (Bk. III) may be thus summarized: The Ethiopians say that they were the first men in the world, and they may be regarded as Autochthones. They were the first to establish religious worship and to make offerings to the gods. The Egyptians were settlers from Ethiopia, and Egypt itself is a land built up by the slime and mud which the Nile brought down from Ethiopia. Most of the Egyptian laws are of Ethiopian origin, and Egyptian customs, e.g. the deification of kings and funerary ceremonies, were derived from Ethiopia. In both countries the priests are shaven and wear the same kind of vestments. The king is chosen by the god, and rules according to the ancient laws of the country. A criminal is compelled to commit suicide, and the priests command the king who is displeasing to them to commit suicide, saying that it is the will of the gods. The first to break through this custom was Agamenes, who went to the temple and cut the throats of the priests. When a king dies his domestic servants are put to death, and such a death is considered honourable. These laws are observed by the Meroites, and the people of the country near to Egypt. But there are other Ethiopians, some on the east and west banks of the Nile, some on the islands, and some live near Arabia and some in the heart of Africa. The greater number of these, especially the riverain folk, are blacks, with flat faces and curly hair; they are very fierce and cruel, have the manners of the beasts, and skilfully devise wickedness. Their personal habits are filthy and nasty, their nails are like the claws of beasts, and they have high shrill voices. They have shields made of raw ox-hide, short lances, and darts with forked heads. Their bows are four cubits long, and when shooting their arrows they use their feet to bend their bows; when their arrows are exhausted they fight with clubs. Their women bear arms, and some have a brass ring attached to their lips. Some go naked all their lives. Some wear the tails of sheep to hide their shame, others wear skins, and some have loin-cloths made of their own hair, for the sheep have no fleeces. They eat fruit branches of trees, young reeds, lotus plants and sesame (millet?), archers eat game, and some of them live on their cattle, milk and cheese. The peoples south of Meroë believe in the existence of gods who are eternal and incorruptible, e.g. the sun and moon, and in gods who

were originally mortal men. These gods are Isis, Pan, Hercules and Jupiter; some believe there are no gods. The Ethiopians and Africans are always fighting for the possession of the best lands. Herds of elephants come down to the rich lands and swamps for food. Some say that in the deserts there are serpents large enough to kill elephants. This is all that need be said about Western Ethiopia [*i.e.* the region on the west bank of the Nile from Egypt to Lado].

We will now speak of the country cast of the Nile, between the Nile and the Red Sea. Here there is a place full of rich gold mines. The mines are worked by criminals, prisoners of war, and men who have incurred the king's wrath; their families are sent with them. The miners are bound in fetters and work day and night, and escape is impossible. Savage and barbarian soldiers are the gangers, who wield their whips incessantly. The rock containing the metal is heated and the quartz is worked out by hand and crushed with hammers. Men that are strong are set to work with picks, and they follow the lie of the quartzite formation. In the underground passages the miners carry lamps attached to their foreheads. Boys follow the hewers and bring the lumps of ore to the surface, where it is brayed in mortars and then ground into dust in mills worked by women. The miners are naked, and they are made to work, whether sick, or lame, incessantly; neither age nor infirmity of either man or woman is considered. Beaten with sticks or whips and exhausted with unremitting toil they often drop down dead. The powdered ore is washed on a sloping board, with the result that the useless matter is separated from the gold which remains behind. The gold dust is washed several times and is then put into earthen jars sealed with mud, which are placed in a furnace for five days and nights. When cooled the jars are opened and are found to contain lumps of pure gold. The following are the peoples who live in Troglodyta along the coast of the Red Sea.

The Ichthyophages, who live on the sea-coasts. They live like the beasts, go naked and have no perception of good or evil. They trap fish among the rocks, spear them with horns of goats and kill them by beating them with stones. They expose the fish in pots to the sun, separate the flesh from the bones and boil it with the seed of *Paliurus* until it becomes like a paste which is laid out on

5-2

stones and dried; after this each person eats as much as he thinks fit. Sometimes they catch large shell-fish, some weighing as much as four minas, and having smashed the shells with stones they eat the fish inside, which much resemble oysters. When the fishpaste and shell-fish cannot be had, they collect fish bones, break them in pieces and bruise them with stones and eat them. They fish for four days at a time, eating, drinking and companying with their wives, and on the fifth day they retreat to the springs at the foot of the hills and drink water immoderately. Ptolemy III sent his friend Simia to visit these people, and Agatharcides of Cnidus says that they are emotionless. They cannot talk to strangers and remain unmoved at the sight of them. Even if struck with swords, or wounded or hurt in any way they show no resentment. They show neither anger nor pity when their wives and children are killed before their eyes. Though they dwell on or near the sea shore they have no knowledge of ships. Some of the fish-eaters live in shelters formed by the interlaced branches of trees, and some in natural caves in the most difficult and inaccessible mountains.

The Chelonophages live on the islands and take the seatortoises, as they lie asleep in the sun; some of these creatures are as large as a small fishing boat, and the natives use the shells as boats and as coverings for their houses.

The Cetivores, who feed upon the whales cast up by the sea.

The Rizophages, or Root-eaters, who live on the roots of reeds pounded and dried in the sun; they suffer much from the attacks of lions.

The Hylophages climb trees and feed upon the buds and tender branches. They are of slender build and spring from tree to tree, and if they fall they suffer no injury. They go naked and have their wives in common. They are armed with clubs with which they beat their enemies to a pulp. Many go blind and die of starvation because they cannot see to climb the trees and so obtain food.

The Spermatophages live upon fruits, and a sweet herb which has a stalk like a turnip.

The Hylogones, who sleep in trees, and hide in thickets and kill the wild beasts when they come down to the pools to drink;

their arms are clubs, stones and darts. Their boys are taught to practise the casting of darts, and if they fail to hit the target they are kept without food.

In the west of Ethiopia live the Elephantophages who live in forests and hamstring elephants and eat them.

The Simoes, who attack the Struthophages.

The Struthophages, or Ostrich-eaters, who arm themselves with the horns of oryxes.

The Aeridophages, who live on the borders of the deserts. They are small, lean and meagre, and are quite black. They live upon locusts which they kill by smoke, and then salt and store for food. They are short lived, and they die of a disease caused by lice breeding in their bodies.

The Cynomones or Cynomolges, who wear long beards, and live upon the flesh of the animals which their fierce hunting dogs kill for them. "The nations that lie farthest south live the lives of beasts under the shapes of men."

The Troglodytes or Nomades, are a number of shepherd tribes who live under the rule of a king; they have their wives in common. They live on their cattle, and blood and milk boiled together, and drink a decoction of the plant Paliurus. They wear skins about their loins, and are circumcised like the Egyptians; deformed persons are mutilated in their infancy. Those of them who are called Megabareans carry round ox-hide shields, and are armed with iron-bound clubs and bows and arrows. They tie twigs round the necks and feet of their dead and carry them up to the top of a hill, where they cast stones upon them until they are covered over; on the top of each heap they set up the horn of a goat. When a man becomes too old to follow the herds, he either commits suicide or is strangled by a friend; all maimed or diseased persons are put to death. In the country of the Troglodytes the sun is so hot at midday that two men standing side by side cannot see each other because of the thickness of the air. And if meat and water be put into a brass pot and set in the sun, the meat is straightway cooked by the heat of the sun.

The animals in Ethiopia are: the Rhinoceros, a hard-skinned animal, with a flat horn growing out a little above his nostrils. He kills elephants by goring them, when they bleed to death. The

Sphinx, which is a docile animal, and can be trained by man. The Cynocephalus, or dog-headed ape, is like an ugly-faced man. The Cepus, which has the face of a lion, but otherwise resembles a panther. He is as fierce as a wild bull, and feeds upon flesh: he is as swift as a horse, has a very wide mouth, and is red in colour. He can move his horns as he moves his ears, and his hair stands on end; his skin is impenetrable, and no one has ever succeeded in killing him. The Croent, a beast part dog and part wolf. Serpents of very large size exist in the country, and one, thirty cubits in length, was captured by hunters in a net and brought to Alexandria and presented by them to Ptolemy II.

Pliny's account of Ethiopia (VI. 35) may be thus summarized: Leaving Syene we find on the Arabian side the Catadupi, the Syenitae, and the towns of Tacompsos (Thatice), Aramasos, Sesamos, Sanduma, Masindomacam, Arabeta and Boggia, Leupitorga, Tantarcne, Mecindata, Noa, Gloploa, Gystate, Megada, Lea, Renni, Nups, Direa, Patiga, Bacata, Dumana, Rhadata, where a gold cat was worshipped, Boron in the interior, and Mallos, near Meroë; this is the account given by Bion. But Juba says that there is a city on Mount Megatichos, which lies between Egypt and Ethiopia, by the Arabians known as Myrson, after which come Tacompsos, Aramus, Sesamos, Pide, Mamuda, Orambis, situate near a stream of bitumen, Amodita, Prosda, Parenta, Mama, Tesatta, Gallas, Zoton, Graucome, Emeus, the Pidibotae, the Hebdamecontacometae, Nomades, who dwell in tents, Cyste, Macadagale, Proaprimis, Nups, Detrelis, Patis, the Gambreves, the Magasnei, Segasmala, Crandala, Denna, Cadeuma, Thena, Batta, Alana, Mascoa, the Scamni, Hora, situate on an island, and then Abala, Androgalis, Sesecre, the Malli and Agole.

On the African side there are Tacompsos, and after it Maggore, Saea, Edos, Plenariae, Pinnis, Magassa, Buma, Linthuma, Spintum, Sydop, the Censi, Pindicitora, Acug, Orsum, Sansa, Maumarum, Urbim, the town of Molum, by the Greeks called Hypaton, Pagoarca, Zmanes, at which points elephants begin to be found, the Mambli, Berressa, and Acetuma; there was formerly a town also called Epis, over against Meroë, which had, however, been destroyed before Bion wrote. These are the names of places given as far as Meroë; but hardly any of them now exist. At all events, the praetorian

troops that were sent by the Emperor Nero, under the command of a tribune, for the purposes of enquiry, when, among his other wars, he was contemplating an expedition against Ethiopia, brought back word that they had met with nothing but deserts on their route. The Roman arms penetrated into these regions in the time of the late Emperor Augustus, under the command of P. (or Caius?) Petronius, a man of Equestrian rank and Prefect of Egypt. That general took the following cities, the only ones we now find mentioned there, in the following order: Pselcis, Primis, Abuncis, Phthuris, Cambusis, Atteva, and Stadasis, where the river Nile, as it thunders down the precipices, has quite deprived the inhabitants of the power of hearing; he also sacked the town of Napata. The extreme distance to which he penetrated beyond Syene was 970 miles; it was not the Roman arms that rendered these regions a desert. Ethiopia, gaining in its turn the mastery, and then again reduced to servitude, was at last worn out by its continual wars with Egypt, having been a famous and powerful country even at the time of the Trojan war, when Memnon was its king. It is evident from the fabulous stories about Andromeda, that it ruled over Syria in the time of King Cepheus, and that its sway extended as far as the shore of our sea.

The extent of the country has been the subject of conflicting accounts; first by Dalion, who travelled a considerable distance beyond Meroe, and after him by Aristocreon and Basilis, as well as the younger Simonides, who made a stay of five years at Meroe, when he wrote his account of Ethiopia. Timosthenes, admiral of the fleets of Philadelphus, says that Meroe is 60 days' journey from Syene; while Eratosthenes states that the distance is 625 miles, and Artemidorus says it is 600. Sebosus says that from the extreme point of Egypt, the distance to Meroe is 1675 miles, while the other writers last mentioned make it 1250 miles. The envoys sent by Nero reported that the distance from Syene to Meroë was 871 miles, the following being the items: From Syene to Hiera Sycaminos 54 miles; from thence to Tama 72 miles; to the country of the Evonymitae, the first region of Ethiopia, 120 miles; to Acina 54 miles; to Pittara 25 miles; and to Tergedus 106 miles. They stated also that the island of Gagaudes is half-way between Syene and Meroë; here the bird called "parrot" was first seen; at

the island of Articula the animal called "sphingium" [a kind of ape] was first discovered by them, and after passing Tergedus the dog-headed ape. The distance from thence to Napata is 80 miles; this little town is the only one of all that now survives. From thence to the island of Meroë is 360 miles. The grass near Meroë is greener and fresher, and there are rudimentary forests, and traces of the rhinocerus and elephant. Meroe is 70 miles from the entrance to the Island of Meroe, and close to it is another island called Tadu, which forms a harbour facing those who enter the right-hand channel of the river. The buildings in the city, the envoys reported, were few, and the district was ruled by a woman called "Candace"; queen after queen for many years had borne this name. There was a temple of Jupiter Hammon there, which was greatly venerated, and there were smaller shrines of this god throughout the country. The Island of Meroë was famous in the days of the Ethiopian dominion, and it had a standing army of 200,000 armed men, and 4000 artisans dwelt in it. There are 45 kings in Ethiopia. The names of the country have been Aetheria. Atlantia, and Ethiopia, from Ethiops, the son of Vulcan. Owing to the great heat of the country, men and animals assume monstrous forms, and it is said that in the eastern part of the interior there is a people who have no noses, the whole face presenting a flat surface; others have no upper lip, others have no tongues, and others have only one nostril. In others the mouth has grown together, and they breathe through one nostril, and absorb their drink through the hollow stalk of the oat. Some nations use movements of the head and limbs in the place of speech. Others were unacquainted with the use of fire until the time of Ptolemy Lathyrus. The Pygmies live in the marshes in which the Nile takes its rise. On the coast of Ethiopia is a range of mountains, of red colour, and they seem to be always burning.

After passing Meroë the country is bounded by the Troglodytae and the Red Sea, which is a journey of three days from Napata to that sea; here rain-water is stored, and in the district there is much gold. In the parts beyond dwell the Adabuli, an Ethiopian people. Over against Meroë are the Megabarri (Adiabari); some dwell in the city of Apollo, and some are Nomades, living on the flesh of elephants. Opposite, on the African side, are the Macrobii, and


beyond the Megabarri are the Memnones and the Dabeli, and 20 days further on are the Critensi. Beyond these are the Dochi, and then the Gymnetes, who always go naked; then come the Andetae, the Mothitae, the Mesaches, and the Ipsodorae, who are black in colour and stain their bodies with red ochre. On the African side are the Medimni, and a nation of Nomades, who live on the milk of the dog-headed ape, and the Aladi and the Syrbotae, who are said to be eight cubits high in stature.

Aristocreon says that 5 days' journey from Meroë, on the Libyan side, is the town of Tolles; 12 days' journey further on is Esar, a town founded by the Egyptians who fled from Psammetichus; they dwelt there for 300 years. Opposite on the Arabian side is a town of theirs called "Daron." Esar is called by Bion "Sape," and he says the name means "strangers"; their capital, situated on an island, is Sembolitis, and a third place of theirs is Sinat in Arabia. Between the mountains and the Nile are the Simbarri and the Palugges; and on the mountains are the numerous tribes of the Asachae; they are five days from the sea, and live on the flesh of the clephants which they hunt. An island in the Nile, belonging to the Semberritae, is ruled by a queen. Eight days further on are the Ethiopian Nubei; their town Tenupsis is on the Nile. Among the Sesambri, none of the quadrupeds, including the elephants, have ears. On the African side are the Tonobari, and the Ptoenphae, who have a dog for their king, and they divine his commands from his movements, the Auruspi, whose town is far from the Nile, and then come the Archisarmi, the Phaliges, the Marigerri, and the Casmari. From Sembolitis to Meroë is a journey of 20 days. Other islands with towns are: Asara, Darde, Medoë, with its town Asel, Garodes, with a town of the same name. Along the banks of the Nile are: Navi, Modunda, Andatis, Secundum, Colligat, Secande, Navectabe, Cumi, Agrospi, Aegipa, Candrogari, Araba and Summara. Beyond, at Sirbitum, the mountains end; some say that the maritime Ethiopians, the Nisacaethae, and the Nisyti, i.e. "men with three or four eyes," dwelt here; they are thus called because of their unerring aim when shooting arrows. Southwards along the Nile, beyond the Greater Quicksands, are the Cisori, who use rain-water only. The other nations are the Longompori, five days from the Oecalices, the


Usibalci, the Isbeli, the Perusii, the Ballii, the Cispii; all the rest of the country is desert inhabited by fabulous people only. To the west are the Nigroae, whose king has only one eye, and that in the forchead, the Agriophagi, who live chiefly on the flesh of panthers and lions, the Pamphagi, who will eat anything, the Anthropophagi, who live on human flesh, the Cynamolgi, a people with the heads of dogs, the Artabatitae, who have four feet, and wander about after the manner of wild beasts; and after them the Hesperiae and the Perorsi, who dwell on the confines of Mauretania. Some Ethiopian tribes live on nothing but locusts salted and dried, but these people do not live beyond their fortieth year.

M. Agrippa thought that the total length of Ethiopia, including the Red Sea, was 2170 miles, and that its breadth, including Upper Egypt, was 1297 miles. Some authors divide its length thus: from Meroe to Sirbitum, 11 days' sail; from Sirbitum to the Dabelli 15 days; and from them to the Ethiopian Ocean, 6 days' journey. It is generally agreed that the distance from the ocean to Meroe is 625 miles, and from Meroe to Syene, what we have already stated. Ethiopia lies from south-east to south-west. Forests of ebony trees are to be seen in it, and in the midst of it is a mountain, of immense height, which overhangs the sea and emits a perpetual flame. The Greeks call it "Theon Ochema," i.e. "chariot of the gods," and at a distance of four days' sail from it is the promontory of Hesperu Ceras, upon the confines of Africa, and close to the Hesperiae, an Ethiopian nation. Some assert that there are in this region hills of a moderate height, which afford a pleasant shade from the groves with which they are clad, and are the haunts of Aegipans and Satyrs.

Turning from the vague and oft-times misleading remarks of the ancient writers quoted above, we may refer briefly to the writings of modern travellers in the Island of Meroë, and their descriptions of it. James Bruce towards the close of the 18th century was the first to estimate truly the extent of the Island, which he found to be a region having about the same area as Ireland, bounded by the Atbarā, the Nile, the Blue Nile and its tributaries. In October 1772 travelling northwards from Shendi he came to the beginning of the Island of Kurgos, and close to the mountain called Gabbainy, he lighted upon the ruins of a large town. He found broken




THE FORTRESS OF KASNIA



THE SMALLER EGYPTO-ROMANO TEMPLE AT NAGAA THE OUISIDE OF THE WEST END

pedestals of statues, parts of an obelisk with hieroglyphic inscriptions, and the Arabs told him of the existence of statues of men in black stone. He found it impossible not to guess that the remains before him were the ruins of the ancient city of Meroc (see his Travels, London and Edinburgh (7 vols.), 1813, vol. VI. p. 453). In the neighbourhood of Shendi, J. L. Burckhardt (1784-1817) saw the runs of houses, etc., but he tells us nothing about Meroe (see his Travels in Nubra, London, 1818). The identification of the ruins at Kabushīyah with Meroe is due to Cailliaud (1787-1869), who went to Egypt in 1813 and entered the service of Muhammad 'Alī Pāshā, who sent him to various sites on the Red Sea and to the Oases in the Western Desert to collect information for him. He was permitted to accompany Isma'il's expedition to the Sūdān, and whilst there he succeeded in making a number of valuable discoveries. He made a plan of the town of Merce, and measured the pyramids, and at Soba on the Blue Nile he discovered the famous stone ram which was in the grounds of the palace at Khartūm. He made plans of the temples at Nagaa, and he visited and described the ruins at Wad Ba Nagaa. He discovered the ruins at Maşawwarat, and the temple of Wādī-al-Banāt. He published a full account of his researches in 1819-22 in his Voyage à Meroe, Paris, 1826-28. G. A. Hoskins visited Meroe and Masawwarat, and published drawings and descriptions of the monuments and pyramids (Travels in Ethiopia, London, 1835), but was unable to go to Nagaa. G. Feilini opened some of the pyramids of Meroc and obtained some wonderful Meroitic jewellery (see Budge, The Egyptian Sūdān, London, 1907, vol. I. p. 285 ff.), but his sole object in excavating was to obtain buried treasure (see his Relation historique des Fouilles opérées dans la Nubie, Rome, 1838). In 1844 R. Lepsius visited Merce, and he and his assistants made plans of the pyramid fields, and copies of the incriptions, etc. on the walls of the chapels of the pyramids. He contented himself with describing the rites which Cailliaud had discovered, and copying the inscriptions on the monuments found there. His descriptions are published in his Briefe aus Aegypten, Aethiopen und der Halbinsel des Sinai, Berlin, 1852 (English translation by Horner, London, 1853), and the inscriptions in the Denkmäler, Berlin, 1849. In 1903-8 Mr J. W. Crowfoot explored



Sepulchral stele of a prince of Meroë with an inscription in the Meroïtic character. In the centre is seated Osiris, who wears the Atef Crown and holds in his hands a whip and a scimitar (?). On the side of his throne is the symbol of the Union of the South and the North. Above him is the solar disk, with a pair of cobras and three pairs of wings, symbolizing Horus of Behuşt (Edfū). Behind Osiris stands Isis. From the Fourth Pyramid Field at Meroë. From Lepslus, Denkmäler, Abth, vi. No. to.

several parts of the Island of Meroë, and visited and described Basa, and the ruins of its temple<sup>1</sup>, and reservoir, the Hawad, Umm Soda and its reservoirs, Gebel Geili, and Murabbaa. His descriptions of these places and his views about the history of the



Tablet for offerings, or altar slab, with an inscription in the Merolitic character. The scene on it represents the goddess Isis and Anubis (?) filling the four libation vases with celestial wine. The original is in Berlin (No. 2254). From Lepsius, Denkmäler, Abth. VI. Bl. 9.

Meroïtic kingdom will be found in *The Island of Meroë*, London, 1911, Part I, Chaps. I and II.

<sup>1</sup> The crystalline limestone sundial which he found there is now in the Museum at Kharţüm.

#### NUBIAN AND THE MEROÏTIC WRITINGS

In the Vth Abtheilung of his Denkmäler Lepsius published a number of inscriptions from temples and other monuments found in the Nile Valley between Aswan and Wadi Halfah, which were written in a character unknown to the early Egyptologists. In the same section of his great work he published the scenes which are cut on the walls of the chapels of the pyramids of Meroe, and their accompanying inscriptions; the inscriptions of the former class are written in a character resembling Demotic, but the latter are in hieroglyphs. Thus it is clear that the kings and queens of Meroë adopted the Egyptian hieroglyphic system of writing, but a short examination of the royal names showed that to some of the hieroglyphs phonetic values different from those which they had in Egyptian had been given by the Merortes. Thanks to the researches of Prof. F. Ll. Griffith it has been shown that both classes of inscriptions are written in the same language, a fact which Griffith has shown by the equations of texts which he has published. The Meroitic alphabet has therefore two principal forms, hieroglyphic in which each sign is a picture of some object, and Demotic in which the signs are conventionalized. As all the signs except one are written separately, the script cannot be called cursive. Meroitic hieroglyphic inscriptions are written from right to left, like the Demotic, and they must be read in the direction towards which the figures face. From the names written in Egyptian hieroglyphs the following phonetic values of signs have been deduced:

I. I pand [	= A.	11. 🛱 1, 🗍 and [], 🛶	– = S.
2. 99	= Y,	12. [1]1] and	= SH.
3. 8 1 and 8	= W.	13. 🖾 🚡 and 🤝	= K.
4. 3 and	= B.	14. $\triangle$ and $\triangle$	= Q.
5. K and []	= P.	15. 🛄1	= K.
6. 3 and	= M.	16. ] and <b></b>	= T.
7. 22, and	~ = N,	17. ====	= TH.
		78	

8.	<u>مح</u> د ا	and	0	= R, L	. 18,	<del>्रिन्न</del> े ,	A0	= D, DY (?).
9.		a a	nd 🗖	= H.	19. •	$\frown$		= T.
10.		and	•	= Ĥ.		8 = H	does not a	occur.
	The	Mere	oitic alp	habet for	nulated	by G	riffith is as	follows:
	Ι.	SP I	initial	A or 🗙.		13.		= L.
	2.	ß		= E  or  Y	E.	14.	(), <b>(</b> )	= Ĥ.
	3.	¥		= Ê.		15.	୪	= <u>H</u> .
	4.	Å		= I  or  YI	•	16.	<b>†</b> ‡	= S.
	5.	44		= Y.		17.	10101	= SH.
	6.	ମ		= W.		18.	3 3	•) = K.
	7.	<b>%</b>		= B.		19.	△ (⊿)	= Q.
	8.	œ		= P.		20.	$\supset$ (=	$\Rightarrow) = T (I).$
	9.	A		= M.		21.	~~~~~~~~~~~~~~~~~~~~~~~~~~~~~~~~~~~~~~	= TE.
	10.	~~~~~~~~~~~~~~~~~~~~~~~~~~~~~~~~~~~~~~~	~~~~~~~~~~~~~~~~~~~~~~~~~~~~~~~~~~~~~~	= N.		22.		$= T \hat{E},$
	<b>11</b> .	ĴĴ		$=$ $\tilde{N}$ .		23.	R	= Z(?).
	12.		a, 💳	$= \mathbb{R}.$				

For discussions on these alphabets, and on Meroïtic inscriptions generally, texts and translations, etc., see Griffith, Karandg, Philadelphia, 1911; Meroitic Inscriptions, 2 vols., London, 1911-12; Meroitic Inscriptions from Faras, Paris, 1922; Aeg. Zeit., Leipzig, 1911, Bd. 48, p. 67; and Jnl. Eg. Arch., London, 1916-17, vols. 111 and IV.

#### THE EXCAVATIONS OF MEROË

Neither Cailliaud nor Lepsius made any serious excavations at Meroë, and except for the little work there which was done by Ferlini and Stefani in 1832-34 nothing was done to clear the site of the town in the 19th century. In 1898-99 the writer went

over the ruins with the map of Erbkam published by Lepsius, and had the sand cleared away from the rams of the temple of Amen. and parts of a wall, intending to excavate a part of the site. But when he tried to get men together to do the digging and clearing, there were no men in the neighbourhood, for Wad an-Nagumi had reduced the district along the east bank of the Nile to a desert. Every house had been deserted, and in some of them the stone corn-grinders had been left with the grain lying unground upon them. On the approach of the Khalifah's troops the inhabitants had fled en masse, taking nothing they could help with them. All hope of making excavations at this time had to be abandoned. About 1904 the natives of Merce who had escaped slaughter by the Dervishes began to wander back to the villages in the neighbourhood, and they cleared away the "bush" with which the river bank was covered. In 1906-8 the natives began to dig for "anticas" in the ruins at the instigation of professional dealers in Egypt.

In 1909 Prof. J. Garstang and Prof. Sayce began to excavate the site systematically. They found that the temple of Amen lay about half a mile from the river, on the east bank, between the villages of Bagrawiyah and Keyek. In front of it stood a kiosk, about 14 metres long and 111 metres wide; it was built of stone and had rounded corners. There was a doorway in the west wall of it. In the interior of the building were three pairs of brick pedestals with stone columns upon them, and on the tops of these there probably stood figures of gods in stone or copper. The sides and ends of the kiosk were open. To the west of it, at a distance of about 21 metres, were the remains of the great pylon of the temple. The first hall contained 24 round pillars, and was 64 metres long and 20 metres broad; the south side was splayed out towards the west end. In the centre of this hall was a small shrine or chapel, dating apparently from the time of Netekamen and Tarifamen. The second hall or court contained eight columns which stood on brick bases; the third hall contained six columns, and the fourth four columns, two on each side of the pathway. By the side of each of the two columns on the left was a square altar. The sanctuary lay due west of the fourth hall, and in it stood a square stone altar 3 ft. 6 ins. high. By its side lay two votive tablets, and a stone stele sculptured with magical figures, with inscriptions of a magical

character, similar to those which are found on the Metternich Stele and other Cippi of Horus. The chamber on the north side of the sanctuary, with door jambs decorated with reliefs and paintings. On the south side of the sanctuary was a second sanctuary with a chamber 12 metres long and 5 metres broad; in the latter were eight round pillars, an altar on the south side, and a flight of steps leading up to a sort of dais. Behind the shrines were three small chambers, which may have been used for the performance of funerary ceremonies. Beyond these were a corridor and a long chamber which was approached by a flight of steps. The temple was built of brick, was about 450 feet long, and enclosed by a temenos wall.

In 1912-13 Professor Garstang continued his excavations, and cleared out a large part of the town which existed in the 1st and and centuries A.D. He discovered the runs of another temple and of several buildings that were perhaps used as palaces or government buildings, and in one of them was the magnificent bronze head of a Roman Emperor which is now in the Department of Greek and Roman Antiquities in the British Museum, Among other buildings discovered were the runs of a small sanctuary which lay to the north of the village of Baqrawiyah, and was called by the natives "Kanīsah," ie. "church." It contained two courts or halls, the larger having eight pillars and the smaller four, and through these access was gained to the sanctuary in which stood the altar resting on tiles. The length of the building was 23 metres, and it suggested that it was dedicated to Isis. The Lion-temple lay to the east of the temple of Amen. It was approached by a flight of steps which was guarded by two lions, and consisted of two square chambers each containing two columns, which stand on brick bases. It was about 23 metres in length. Further eastward still are the ruins of a so-called Sun-temple, which was 33 metres long, and 22 metres broad and was enclosed by a temenos wall; it was entered on the east side. Outside the temenos wall were two kiosks, and within it was a ramp leading to a platform, on which were built cloisters that surrounded the sanctuary. A flight of steps led up to the sanctuary, and the floor and sides of the chamber were covered with plain glazed tiles. At the west end were the remains of an altar. The smaller objects recovered from

ВΙ

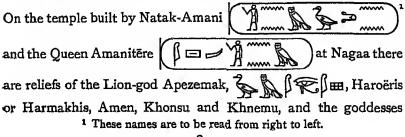
б

the excavations are of considerable interest, and many of the painted, egg-shell pottery vessels were unbroken. Several objects and altars, *i.e.* tablets for offerings, were inscribed in the Meroitic character, and it is said that a mass of gold about £4000 in value was discovered in one of the chambers. For descriptions of the excavations see Garstang, *Meroë, the City of the Ethiopians*, Oxford, 1911; and *Annals of Archaeology*, Liverpool, 1910–14.

Nothing found at Meroë during the excavations was older than the 1st century B.C., and most of the objects found belonged to the Ist and 2nd centuries A.D. The idea that Meroë was a great and flourishing city in very early times, and the centre of a great "Ethiopian" kingdom, as some of the classical writers assert, must be abandoned. It is quite possible that it was always an important trading centre, and that caravans from many parts of Africa halted there for business purposes, and that its market was large and important. It is probable that it was an important centre for the cotton trade. The town developed greatly after the downfall of Napata, especially when it became the capital of the south Nubian Kingdom. The power of its kings in the 2nd century A.D. was threatened by the southern peoples who forced their way northwards, and a few of the Merortic reliefs suggest that some of its kings or king-consorts were of Negro extraction. The Meroitic power was finally broken by a king of Aksūm, probably about the middle of the 4th century A.D., for Aezanes in one of his inscriptions claims to have conquered Meroë. This matter is referred to in the Chapter on the Kingdom of Aksum.

#### MEROÏTIC RELIGION

The classical writers tell us that the gods worshipped at Meroë were Isis, Pan, Jupiter, and Hercules, but the monuments prove that the Meroïtes did not confine their adoration to these gods only.




Isis, Mut (Muth), Hathor, whose name is spelt with affix qē ໍຢ⊿ 🎢 🚍 ໍຸລາທີ, At-(a)ri qē, Sati and the Negro-goddess, who may be the Meroitic Hathor, and whose name or title in Meroitic characters is given thus  $\overline{\square} \Leftrightarrow \overline{\square} \Rightarrow \overline{\square} \Rightarrow \overline{\square} \xrightarrow{\square} \overline{\square} = \widehat{\square} = \widehat{\square} = \widehat{\square}$ . Griffith suggests that she may be connected with the goddess of the Egyptian underworld Amentet, i.e. the West personified, or that she was a native sorceress who was deified after her death (Merontic Inscriptions, Pt. I. p. 60). Thus we have three Egyptian triads represented, namely, Osiris (Apezemak), Isis and a form of Horus; Amen, Mut and Khonsu, the great triad of Thebes; and Khnemu, Sati and Anuqet (?), the last named being the Negro-goddess. Amen appears in two forms, man-headed and ram-headed. In an Egyptian inscription on a pillar of Natakamani found at Wad Ba Nagaa the "Living Aten"  $\left| \begin{array}{c} & & \\ & & \\ & & \\ & & \\ \end{array} \right| \stackrel{\frown}{=} \circ \stackrel{\frown}{+}$  is mentioned (*Meroitic Inscriptions*, Pt. I. p. 67), and on the same monument Aha  $\left| \begin{array}{c} & & \\ & & \\ & & \\ \end{array} \right| \stackrel{\frown}{=} \circ \stackrel{\frown}{\circ}$ , goddess of the South, and Tua a, b, goddess of the North, are mentioned. The form of Thoth Star worshipped at Merce was Khonsu, whose connection with Thoth as the Moon-god was well known; and the reliefs of the god Bes, which are found at many places, prove that this Sūdānī god was popular among all the peoples of the Nile Valley, from Khartum northwards. The kings and queens and their families, and many officers of state, priests, etc. no doubt adopted the religion of Egypt with fervour, but it is very doubtful if the masses of the people accepted it. The cult of Amen-Rā in Meroe was what the cult of Rā was in Egypt, i.e. the state religion, but the people generally must have preferred to worship some deity who was regarded by them as Osiris was regarded by the Egyptians. When the titles of Apezemak have been made out, we shall probably find that he was the Meroitic equivalent of Osiris.

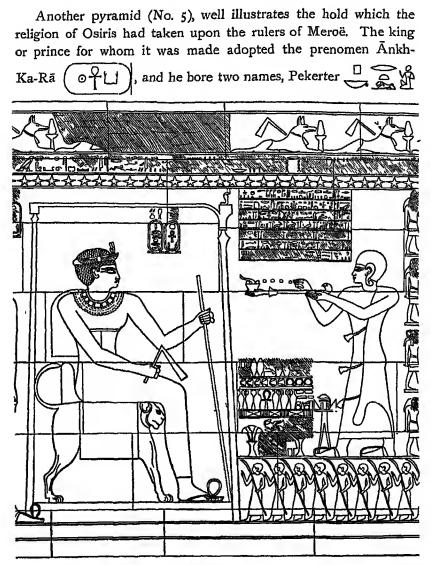
The scenes found on the walls of the chapels of the pyramids at Meroe show that the doctrines about the Other World which were prevalent in Egypt under the XVIIIth Dynasty were accepted by the kings and queens of Meroë, and that they believed that the god of the Land of the Dead was Osiris, by whatever name they called him, and not Amen or Amen-Rā. The Sun-god was the regent of

6-2

their days, but Osiris was lord not only of their night, but of their existence after death. In the chapel of pyramid No. 1, which was built for the Candaces (in Meroitic reading from Kentaki) right to left, Katake, in Egyptian ę called in Meroitic Amani-têre, and in Amen-āri or Amen-tari, we see a Egyptian representation of the Scales of the Judgment Hall of Osiiis, and the heart of the deceased being weighed in it against the feather of Maāt. Hermummy is seen lying on a lion-headed bier and Isis and Nephthys stand one at each end of it. Elsewhere is a representation of the setting up of the standard with the box which contains the head of Osiris, which suggests that the ceremonies connected with "setting up" the Tet of Osiiis which were performed annually at Abydos were reproduced by the priests of the dead at Mcroe. Here appear the gods Anpu (Anubis) and Upuatu, and the Four Sons of Horus, and though the inscriptions were written by men who were not well acquainted with Egyptian, and are of a late date, it is quite clear that the Vignettes were copied from papyri, probably codices of the Saite Recension of the Book of the Dead, of the late Saite or Ptolemaic period. There is evidence that the artist did not always know what he was copying, e.g. the skin of the pied bull which is seen suspended on a pole in the Vignettes of the shrine of Osiris in the funerary papyri. A mutilated inscription describes the queen's conquests and states that she conquered her enemies, and took from them gold and silver and very much spoil.

On the walls of another chapel (pyramid No. 2) is a copy of the "false door" of Egyptian tombs, on which was painted a triad of gods. The queen for whom this chapel was built was a lover of good cattle, for on its north wall are sculptured several figures of bulls of a fine Sūdānī breed. In another (No. 4) the prince is seen sitting upon a throne with his dog at his feet, and behind him stands the goddess Isis. Anubis is present preparing funerary unguents, and a priest is seen loading a tablet for offerings with bread, geese, etc. Another priest presents a censer in which is burning incense.






A priest offering incense to Arkenkherel, a king of Mercé. The reliefs in this king's pyranid-tomb were probably made by Egyptian workmen who were imported for the purpose. From Lepsius, *Denkmäler*, Abth. v. Bl. 54.

and Arkenkherel ; as an ecclesiastic, he was the second prophet of Osiris. On the walls of the chapel we see a priest offering incense, and making offerings to the gods of the Tuat or


Underworld, to Osiris and to Isis. Next we have a copy of the series of Vignettes of Chapter CXLIV of the Book of the Dead, the



Amani-Shakhatë, Queen of Meroë, who built pyramid No. 6, spearing captives. From Lepsius, Derkmäler, Abth. v. Bl. 40.

Judgment Scene from the same work, together with a version of the Chapter of the Heart (XXX, B), and it is quite clear that these

were copied from an Egyptian papyrus. It is probable that the whole of the work in the interior of the chapel was done by Egyptian funerary artists who were specially imported from the north for the purpose. The inscriptions are characteristic of the




MAX IIII

Portrait of Amani-Shakhatë, Queen of Merce.

Graeco-Roman Period in Egypt, and it is interesting to note that Thoth is called the "twice great"


In many of the chapels the goddess Isis appears in prominent positions, and this is not surprising when we remember that the principle of matriarchy has always been honoured in the Nile Valley. A

good example of the figures of Isis is found in the chapel of Queen Amani-Shakhatē (No. 6)  $\square \square \square \square \square \square \square$  and  $\square \square \square \square \square \square$  where the goddess has wings to her arms and legs in addition to the great horizontal wings. The queen wears the characteristic headdress of Isis and the horns of Amen, and like any of the old Pharaohs of Egypt is represented holding by cords prisoners of various nations into one of which she is driving a spear or javelin. On the north wall of the chapel is a scene in which the family of the great queen are seen bringing functary offerings, and here too is the Great Balance of the Judgment Scene of the Book of the



Gold armlet with figures of winged goddesses The goddess in the centre stands on a lotus flower W, and wears on het head the double crown W of the South and the North. Each of the other goddesses has on her head the lunar disk and horns, and holds the symbol of his  $\frac{1}{2}$  in each hand. Found in a pyramid at Merce. (Ferlui Collection.)

Dead in which the heart was weighed; in the middle of the beam sits the baboon, the well-known associate of Thoth. All the other details of the Judgment Scene are wanting. Thus it seems that the queen accepted the idea of the weighing of the heart in the Balance of the Judgment Hall, but rejected the other details of the Judgment which are set forth with such prominence in Egyptian papyri. The pyramid of this queen was greatly damaged by Ferlini. This enterprising treasure hunter for some reason believed that it contained gold jewellery, and he demolished the upper part of it and actually found it. The necklaces, pendants, bracelets, etc. are



Gold hinged armlet decoiated with a figure of the goddess Nut (?), who wears the double crown and stands on a lotus flower, rectangular plaques engraved with figures of goddesses wearing disks and plumes, and rows of diamond-shaped and circular ornaments. Found in a pyramid at Merce. (Ferlini Collection.)



Head of Dionysos.

From the handle of a bronze vessel found in a pyramid at Merce by Ferlini. (Ferlini Collection.)

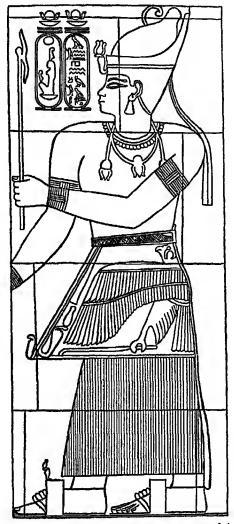
beautiful specimens of the goldsmith's art, and nothing so beautiful as these has been found since. Ferlini sold his "find" to the Royal Museum in Berlin and to the Antiquarium in Munich; reproductions of some of the objects will be found in Lepsius, *Denkmaler*, Abth. v. Bl. 42, and for descriptions of the objects in Munich see the official *Fuhrer* by W. Christ, Director of the Antiquarium, Munich, 1901. Drawings of the best examples of the jewellery will be found in Budge, *The Egyptian Sûdân*, vol. I. p. 299 f.

The scenes and texts found in the chapel of No. 7 are such as we should expect to find in a tomb of the late Saite or Ptolemaic period. Here we have the "false door," so made as to resemble three or four "false doors," on which is a figure of Osiris standing between Isis and Nephthys Over the door is the Boat of the Sun, which shows that the cult of Rā went hand in hand with the cult of Osiris, in which are the Nile-god Hapi, the Crocodile-god Sebek, and the Hippopatamus-goddess Taurit. The king for whom the pyramid was built is seen in mummified form wearing the Atef crown of Osiris, and his soul is represented as a man-headed hawk 💫. Close by is a group of eight gods, each armed with two knives, who were guardians of pylons in the Kingdom of Osiris. Then come scenes of Anubis addressing the king's mummy, a priest watering and censing a sacred tree, a priest setting up an obelisk before a funerary temple on which rest the Benu bird of Heliopolis S, and the hawk of Rā-Harmakhis . This scene is the Vignette of Chap. XLVII of the Book of the Dead, and is followed by the Vignette of Chap. LVII or LIX (the king drinking water from the tree of Hathor), the Vignettes of Chap. XLV, and Chap. XLIII, which were written to prevent the body decaying in the tomb and the cutting off of the head of the deceased. Another Vignette (Chap. CVII) represents the king going in and out, as and when he pleases, of the Tuat, where he joins the followers of Rā and becomes an associate of the souls of Amentet. Elsewhere we see the Sem priest clad in a Leopard's skin performing the appointed ceremonies, and rows of gods, among them Menu, ithyphallic, and Nefer-Tem, and extracts from ancient Egyptian texts, e.g. "The gates of the eastern horizon are opened to thee,

thou findest Rā there, and he embraces thee, O Lord of the Two Lands." It is interesting to note that the prayer for funerary "the king gives an offering" which shows that the draughtsman and scribe did not understand the meaning of these words. In early times the king of Egypt sent gifts of funerary offerings to his dead officials, and later, by courtesy, he was assumed to do so for every one of his people who was buried. But the idea of the king of Egypt sending a funerary gift to a king of Meroe at this time, or of the king of Meroe sending a funerary gift to his own funeral, would seem to be absurd. This pyramid was made for King Aru-Amen who calls himself "ever-living, beloved of Isis" 200000 APOPEL" But in his inscriptions there is another cartouche preceded by the title "Lord of the Two Lands loved of Isis" seem to indicate that he lived in the time of the Ptolemies, in whose cartouches they are often found. Gliffith (*ibid.* p. 26) thinks that the sign @, which comes in both cartouches, has some special phonetic value here, possibly  $q \, \Delta$ , and he would read the names Arq-Amani (Ergamenes?) and Meqel-take.

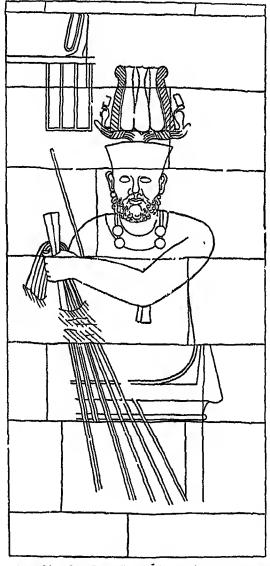
I The length of the monument, with pylon and forecourt, is about 145 feet.

(Pl. 26, No. 8) the sign of "life"  $\frac{1}{1}$  is sculptured. The presentation of vases of "cool water" was an important feature of the cult of the dead,



A king of Merce who adopted Neb-maät-Rā, the prenomen of Amenhetep III, as his prenomen. His native Mercitic name is given in the right-hand carlouche. Ile built pyramid No 17 (Lepsius No 30). From Lepsius, Denkmaler, Abth. v. Bl 51.

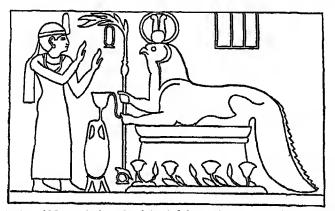
which was observed in the same way as in Egypt. In the chapel of No. 11 the figure of a stone hawk, symbolic of Horus, and a



A god worshipped at Nagaa (Jupiter Sarapis?). The god wears a triple crown composed of the horns of the Ram-god of the Sūdān, the plumes of Amen-Rā, and the Cobras of the South and North wearing disks. From Lepsius, *Deukmäler*, Abth. v. Bl. 64.

group of deities, Osiris, and Isis, and Nephthys, were found. Bulls were sacrificed as funerary offerings, and it is possible that they were slaughtered during the performance of ceremonies similar to those which are described in the Book of Opening the Mouth.


From what has been said above it is clear that the Meroftic Religion was a modified form of that of the Egyptians of the latest period of Egyptian history. To all intents and purposes the principal gods of Meroë were the Sun-god Rā or Amen-Rā and Osiris, and if Jupiter, or perhaps Jupiter Serapis was known to the Meroïtes, as a sculpture at Nagaa (see Lepsius, Abth. v. Bl. 64)



A king of Meroe adoring a hawk-headed, hnman-handed crocodile, wearing a circular plaque on which are represented the solar disk and plumes. The hands of the god grasp the palm branch which, resting on the frog and circle, symbolizes the "millions of years" which he is going to add to the king's life. The jar on the tripod contains the wine which the king offers to the god. From Lepsius, *Denkmäler*, Abth. v. Bl, 65.

suggests, one aspect of him would represent Amen or Amen-Rā to them, and the other Serapis, the god of Death and the Underworld of both Greeks and Egyptians. All the essential features of the religion of Osiris were accepted, and the Meroïtes hoped to obtain resurrection and immortality through him. The frequent representation of the Great Balance on the walls of the chapels of the pyramids proves that the doctrine of the judgment of the dead was accepted by the royal personages and court officials of Meroë. And though the boat of Rā often appears also on the walls, the Vignettes from the Book of the Dead indicate that they preferred the heaven of material happiness and delights which was promised to the followers of Osiris to the more spiritual heaven which the followers of Rā believed they would find in the Boat of Millions of Years and in his kingdom. At present no evidence exists showing that the Meroites mummified their dead; they probably wrapped them in cloth or skins and laid them in chambers or in the earth. No bodies have been found in the chapels: it is possible that they were placed there, but were afterwards broken up and thrown out by tomb robbers. As Ferlini found human bones in one pyramid, and a funerary bier in another (see Budge, *Egyptian Sūdān*, vol. I. pp. 288-290), we may assume that the bodies of royal personages were laid either in the end chambers of the chapels, or in or under the pyramids.


About the rites and ceremonies of what may be termed "public worship" which were performed at Meroë we know nothing, but as the Sun-god was the chief object of veneration we may assume that the priests of Meroe copied the form of worship of Rā or Amen-Rā which was prevalent at that time in Egypt. The remains of the temples at Nagaa and in the WadI as-Sufra, some 50 miles to the south of Meroë, show that these buildings resembled in form and internal arrangement the temples of Nubia. Plans of these temples will be found in my Egyptian Sūdān, vol. 11, p. 129 ff., together with a general description of them. The temples at Wādī as-Sufra are found within an enclosure, originally walled, which measures about 700 feet by 660 feet. (See Cailliaud, Voyage, plate XXX, No. 9.) Here are the remains of three temples, the largest of which consisted of a single chamber, containing six columns, and was entered through a pylon. Until the whole site is excavated it will be impossible to say what purpose was served by the miscellaneous buildings which once stood side by side with the temples. The confusion now existing here is absolutely chaotic, but every here and there among the ruins are mutilated reliefs and columns which are of considerable interest. These show that their sculptors were master craftsmen, who were not content to copy slavishly the designs which are usually found on the walls and columns of the great Nubian and Meroïtic temples. Of special interest are the large number of mythical and fabulous animals which are sculptured on the lower parts of the column; among them are the following:



The ram-headed god Khnemu  $(\chi \pi \sigma \pi h c)$  holding a child's hand in his right hand, and leading by a string a winged lioness, with her tail curle between her hind legs. The right fore paw of the beast rests upon the bodies of two stricken gazelles.




A winged hawk-headed lion, symbolic of the king, with its right fore paw crushing a prostrate foe of the king. On the lion'shead is the Atef Crown of Egypt, which is composed of the White Crown of the South with the plannes of Amen-Rã, and the protecting cobras of the South and North wearing disks, and the horns of the old Ram-god Khnemu.




A lion-hesded god (Maa-hes?), armed with the Sūdānī cudgel, riding a lion, which is gnawing the body of an enemy of the king held between its fore paws. Behind the god is the winged cobra symbolic of the great Cobragoddess Uatchit.




A hawk-headed god, Rā, or one of the forms of Horus, wearing the solar disk, and riding a winged lioness, with a woman's head surmounted by a disk. The lioness symbolizes a Südänī goddess, and she is crushing two gazelles under her right fore paw.



The Vulture-goddess (Nekhebit or Mut), an ancient Mothergoddess of the South, tearing with her beak one enemy of the king whilst she stands perched upon the body of another.



The king, wearing the double crown of the South and the North, riding an elephant, the trunk of which is being held by a kneeling slave. Behind the king is the Cobra-goddess Uatchit.



The Sūdānī-god Bes, wearing the plumed headdress of the Sūdān and a tail, playing a haip. The lion, seated and wearing the triplecrown and smelling a flower, symbolizes the king.

#### NUBIA UNDER THE ROMANS

During the reign of Augustus the building of the great temple at Talmis (Kalābshah) was begun, and repairs and additions to the temples of Dendur and Dakkah were made. Under Claudius (A.D. 41-45) the Romans took steps to develop the trade of Egypt with countries further east, and it seems that, about this time, they turned their attention to the gold mining industry in the Eastern Desert. Nero (A.D. 54-68) conceived the idea of invading Ethiopia, by which he meant the country to the south of Nubia and not Abyssinia, but as no one was able to give him exact information about the region we now call the "Sūdān," he sent there some praetorian soldiers under the command of a tribune to report<sup>1</sup> upon it. The expedition seems to have travelled from Syene to Meroë by way of the river, for it reported that the distance between the two towns was 875 miles. To-day the distance between Aswan (Syene) and Meroë by the desert route across the Abu Hamid Desert is estimated to be about 680 miles, whilst by river it is about 200 miles more. From Meroë they went southwards, but the two centurions do not say how far. They must have travelled up the White Nile for a very considerable distance, for they told Seneca that, after journeying for an immense distance, they arrived at some marshes of enormous extent, that these had no outlet, and that the muddy water was covered over with an entangled mass of

7-2

<sup>&</sup>lt;sup>1</sup> Certe solitudines nuper renuntiavere principi Neroni missi ab eo milites praetoriani cum tribuno ad explorandum, inter reliqua bella et Aethiopicum cogitanti. Pliny VI. 35.

weed, which it was impossible to wade through or to sail over<sup>1</sup>. From this it is clear that the Roman soldiers reached the region of the Sadd, which begins a little to the north of  $B\bar{o}r$ , where the whole country becomes a swamp, which reaches as far south as the Uganda Protectorate. The two rocks through which the river rushed with tremendous force cannot be identified with certainty, but it is possible that the centurions saw and heard the Fola Rapids. Here the river drops in two falls between 15 and 20 feet, and then rushes down an extremely narrow gorge with a very heavy slope, enclosed between vertical walls of rocks. The water tears through this channel in a glassy green sheet with an incredible velocity, and leaps into a deep cavity about 170 feet long and 40 feet wide (Garstin, *Report on the Basin of the Upper Nile*, p. 82).

For the next two hundred years (A.D. 60-260) the Romans contented themselves with developing the district between Syene and Dakkah, and Trajan, Hadrian, and Verus repaired or built additions to the temples of Philae and Kalābshah. South of Premnis (Ibrīm) the Nubians seem to have been allowed to do much as they pleased. Roman merchants had by this time discovered the old caravan roads from the Nile to the rich districts of Dar Für and Kordofan, and the Emperors Vespasian and Titus built or rebuilt the temples in the Oasis of Dākhla in the Western Desert, no doubt with the idea of establishing friendly relations with the tribes there and further south for the purposes of trade. In the beginning of the 3rd century the tribes of the Eastern Desert who are grouped under the name of "Blemmyes" banded themselves together with the Egyptians of the Thebaid, and began to invade the southern frontier of Egypt. They are the Beja of Arab writers, and are represented to-day by the Bishārīn. Pro-

<sup>1</sup> Seneca says: "Ego quidem centuriones duo, quos Nero Caesar, aut aliarum virtutum, ita veritatus un primus amantissimus, ad unvestigandum caput Nili muserat, audivi naurantes, longum illos iter peregisse, quum a rege Aethiopiae instructi auxulto, commendatique proxums regibus, penetrassent. Ad ultertora equidem, alebant, pervenimus, ad immensas paludes, quarum exitum nec incolae noverant, nec sperare quisquam potest. Ita implicitae aquis herbae sunt, et aquae nec pediti eluctabiles nec navigio, quod nisi parvum et unius capax limosa et obsita palus non ferat. Ibi, inquit, vidimus duas petras, ex quibus ingens vis fluminis excidebat." (*Naturalium Quaestionum*, VI. 8, ed. Koeler, p. 163.)

fessedly they were pastoral peoples, but they were savage and ferocious, and robbed caravans, and were a terror to all merchants. Their appearance was wild and terrifying, like that of the modern Anaks, and they were regarded as men who were partly negroes and partly apes, and were grouped with the Satyrs, Aegipans, and



A king or prince of Merce receiving a bow and arrows from one of the Sun-gods worshipped at Merce, Roman Period. From a relief discovered by J. W. Crowfoot, Esq., C.B.E., at Gebel Geili.

Himantopodes. Pliny says (v. 8) that they were supposed to have no mouths and to have eyes in their breasts (Blemmyis traduntur capita abesse ore et oculis pectori adfixis). At the end of the 3rd century the Blemmyes plundered the villages of Upper Egypt, and though they were driven back by Marcus Julius Aemilianus,

they made themselves masters of Upper Egypt in the reign of Aurelian (A.D. 270-275). In the reign of Diocletian (284-305) the Roman garrisons at Syene and in the Dodekaschoinos, being unable to stop the raids of the Blemmyes, were withdrawn, and the emperor placed the protection of Roman interests in Northern Nubia in the hands of the Nobatae, or peoples of the Western Desert, who were the bitter enemies of the Blemmyes. The settlements of the Nobatae extended from Dar Für and Kordofan to the Oasis of Khārgah, and as all the trade of the southern Sūdān was in their hands, it was important for the extension of Roman trade in the south for the Romans to be on good terms with them. They were the descendants of the Mentiu or "Cattle-men," who were a terror to the Pharaohs of old, and the Bakkārah or "Cattle-men" of our own time in the Sūdān have inherited all the ferocity of their ancestors. Whether called Mentiu or Nobatae, Diocletian gave the Nobatae lands on which they might settle near Elephantine, and a yearly sum of money in return for the guardianship of Upper Egypt and of Lower Nubia. He also gave a yearly subsidy to the Blemmyes on the condition that they ceased to raid Egyptian territory, and pillage Egyptian caravans.

Diocletian then built a strong fortress on an island near Elephantine and set up in or near it a temple and altars where the Romans and Barbarians might meet on friendly terms, and swear oaths of loyalty to each other in the presence of the priests of their various gods. The Nobatae and Blemmyes worshipped Isis, Osiris, and Priapus (Menu?), and the latter sacrificed men to the Sun-god. By playing off one set of savage tribes against the other Diocletian secured peace for Egypt at a comparatively small expense. This arrangement worked very well for one hundred years or more, and both the Nobatae and the Blemmyes kept their agreement with the Romans. But in the reign of Theodosius II (A.D. 408-450) the Blemmyes invaded Egyptian territory and took possession of the Oasis of Khargah, made prisoners many of the inhabitants, and defeated the Roman soldiers who were stationed there. A few years later Maximinus, commander of the Roman forces in Egypt, marched to the south, routed the Blemmyes and Nobatae with

great slaughter, and made them set free their prisoners and pay a heavy fine for their breach of contract. Maximinus compelled them to give hostages for their future good behaviour, and to enter into an agreement to keep the peace for one hundred years. This they agreed to do provided that they were allowed to make pilgrimages to the temple of Isis at Philae, and to borrow the statue of Isis to carry about the country so that the people everywhere might be able to entreat the goddess for protection and for offspring. To this the Roman general agreed, and as long as he lived the Romans had no trouble with either the Blemmyes or the Nobatae. On his death, however, they joined forces and invaded Egypt, and recovered their hostages, but they were soon reduced to obedience by Florus, Prefect of Alexandria.

Towards the close of the reign of Justinian I (A.D. 527-565) the period of one hundred years expired and it seems as if the great nomad tribes began to trouble the Romans again. Philae, where the tribes came to worship Isis, was believed by the emperor to have become a hotbed of unrest and conspiracy, and he determined to abolish the worship of Isis. He sent one Narses to Philae to carry out his wishes, and the temple of Isis was closed, and the statues of the gods were carried off to Constantinople. Narses confiscated the revenues of the sanctuary of Isis and threw her priests into prison (Procopius, *De Bello Persico*, I. 20). Under Tiberius II (A.D. 578-582) Aristomachus crushed a revolt of the Blemmyes and Nobatae, and for about a century there seems to have been peace, probably because the Romans were fully occupied in keeping the Persians out of Egypt.

#### NUBIA UNDER THE ARABS

'Amr ibn al-'Āsi, general of the Khalīfah 'Umar or 'Omar, captured the Fortress of Babylon in Egypt on the 9th of April, A.D. 641, and thus Nubia became a province of the Muḥammadan Empire. About one year later 'Amr sent an expedition into Nubia under the command of 'Abd Allāh bin Sa'd, whose army contained 20,000 men (Shoucair, *History of the Sūdān* [in Arabic], vol. II. p. 42). The Arabs established themselves at Aswān, but when 'Abd Allāh returned to Cairo, the Nubians invaded Upper Egypt and laid waste the country far and wide. In 652 'Abd Allāh went

103

back to Nubia, and crushed the rebellion of the Nubians mercilessly. The Nubians had embraced Christianity under Silco, the king of the Blemmyes about A.D. 450, and had made Old Dongola their capital. Thither went 'Abd Allah and pulled down all the buildings, including the church, and then Koleydozo the king submitted to the Arabs, who made peace with him on the understanding that he paid annually the Bākt or tribute which had been fixed by 'Amr. This tribute consisted of 365 slaves for 'Amr, 40 for the governor of Egypt, 20 for the governor of Aswan, 5 for the judge, and 12 for the inspectors of the slaves, and all these had to be delivered at Al-Kasr near Philae. 'Abd Allah made a treaty with the king, a translation of which will be found in my Egyptian Sūdān, vol. 11. p. 186. The Bākt was paid regularly by the Nubians for a period of 600 years, and each year they sent in addition 40 slaves as a present, and received in return wheat, barley, wine, horses and stuffs. In 722 Cyriacus, king of Nubia, marched into Egypt with an army of 100,000 men to avenge the insult which the Arabs had inflicted on the Christians, but at the urgent request of the Patriarch, who was hastily released from prison, he withdrew to his own country. In 831 the Beja revolted and 'Abd Allah ibn Jahan marched against them and defeated them in battle several times, and made a treaty with Kanun their king, who lived at Hejer, and who promised to pay a tribute of 100 camels or 300 dīnārs (about £150). Kanūn undertook to respect the lives and properties of the Muslims, and not to speak contemptuously of Muhammad, the Prophet, or his Kur'an, or the religion of God. In 833 Zakarya, king of the Nubians, decided to cease paying the Bakt, and was prepared to fight the Khalifah Mu'tasim (833-842) over the matter. He sent his son Feraki to discuss it with the Khalīfah, and in the end the Khalīfah ordered that the Bākt should be paid triannually. In 854 the Beja refused to pay their tribute. and they and the Nubians slew all the Egyptians who were working the emerald mines in the Eastern Desert, invaded Upper Egypt and looted Edfū, Asnā and many villages. When the Khalīfah Al-Mutawakkil received at Baghdad the report of these proceedings from 'Ambasa, governor of Egypt, he determined to crush the revolt with a high hand. In the end the Muslims were victorious and 'Alī Bābā, the king of Nubia, was compelled to sue for peace.

٢

In 950 the Nubians attacked the Arab garrison at Aswan and slew many men, but the Muslim general defeated the rebels, and captured many of them and sent them to Cairo, where they were beheaded. In 969 Jawhar, the governor of Egypt, sent a mission to George, king of Nubia, to receive the Bākt, and an invitation to him to embrace Islām; the tribute was paid, but George remained a Christian. In 1005 the Nubians joined forces with Abū Rakwah, who had overrun Egypt, and defeated the Khalifah's troops at Jīzah, but the Muslims defeated them and the head of the leader of the revolt and the heads of 30,000 of his followers were sent to Cairo, and paraded on the backs of camels through all the towns in Syria, and then thrown into the Euphrates. In 1173 Tūrān Shāh, the elder brother of Saladin, invaded Nubia and besieged Ibrīm. The Nubians were defeated, their town destroyed, and the whole population were made prisoners. The cross from the dome of the church, which was promptly destroyed, was burnt, and the bishop was examined by torture and cast into prison. The 700 pigs that were found in the town were killed, being regarded as unclean animals by the Muslims.

Kanz ad-Dawlah, the Nubian governor of Aswan, rebelled in 1174, but Saladin's troops crushed the revolt; then for about 20 years there was peace between the Arabs and Nubians. On the death of Saladin the port of Aswan became deserted, and the town decayed. In 1275 the Arabs annexed Nubia. Dāwūd its king had refused to pay the Bākt, and broke the agreement which had been made with the Nubians by 'Amr in many ways. The Arabs marched into Nubia, defeated Dāwūd's troops, and set up Shakanda, a nephew of Dāwūd, as king of Nubia. He agreed to pay as Bākt 3 elephants, 3 giraffes, 2 panthers, 100 good camels, and 400 cows. He also agreed to pay one dinar as poll-tax for every adult male of the population. The Arabs then destroyed all the churches, and carried off everything of value which they found in them. In 1287 Al-Mansūr sent an expedition into Nubia, which raided the country for a distance of 15 days' journey south of Dongola. He established a garrison in Dongola, but as soon as the Arabs departed, the Nubians expelled the soldiers from it. Al-Mansūr sent a second expedition into Nubia, and as soon as the Arabs entered the country they massacred every one they met, burned the water-

wheels and fed their horses on the crops. When they reached Dongola they found the town deserted, for Shemamün its king had fled with his followers, and they appointed a nephew of Dāwūd king. When the Arabs departed Shemamün reappeared with an army, and attacked the palace, captured the new king, and inflicted a cruel death upon him. Shemamün then wrote an account of what he had done and sent it to Al-Mansūr, with rich gifts, and remained king of Nubia. Between 1311 and 1412 fighting went on between the Arabs and the Nubians, either about the payment of the Bākţ or the appointment of rival candidates to the throne of Nubia, but about the latter year the great tribe, the Awlād Kenz, became masters of a large part of Upper Egypt and Nubia, and the Arabs were unable to maintain their authority in any place south of the Thebaid. And until 1517, when Selim conquered Egypt, the Awlād Kenz were the rulers of Nubia.

The Christian kingdom of Nubia came to an end partly through internal dissensions, and partly through the attacks of peoples on all sides of it whose interest it was to see it disappear. The Arab tribes, assisted by the powerful negro tribe of the Fungs, gave it its death-blow. The strength of the latter people increased as the power of the Arabs declined, and with the downfall of the towns of Dongola on the Nile and Sobah on the Blue Nile, and the destruction of the Christian population generally, the negro tribes became the greatest power in Nubia and the Northern Sûdân. The Fungs, whose origin is unknown, made Sennaar their capital, and their kingdom extended from the head of the Third Cataract in the north to Fā-Zō'glī in the south, and from Sawākin on the Red Sea in the east to the Nile on the west. Thus it included the old region of Kash, or Kūsh, which is to-day represented by the Dongola Province of the Anglo-Egyptian Sūdān. The first king of the Fungs was Amāra Dunkas, and he began to reign about A.D. 1515. When Selim conquered Egypt and invaded Abyssinia Amāra Dunkas wrote to him and told him that he and his people were Arabs who had embraced Islām, and he sent with his letter a series of genealogical tables compiled by an Imam of Sennaar called Al-Samarkandi, which proved the descent of the Fungs from the Arabs. But there seems to be no truth in the claim of Amāra Dunkas to Arab descent, and it is tolerably certain that the Fungs

only embraced Islām as a political necessity. Be this as it may, the diplomacy of the Fung king was successful, for Selim only took possession of Northern Nubia as far as the Third Cataract, and Amāra Dunkas ruled the Nile Valley from the Third Cataract to Sennaar. The successors of Amāra Dunkas were;- 'Abd al-Kāder I, 1534-1544; Nail, his brother, 1544-1555; Amāra ibn Sakākin, his brother, 1555–1563; Dakin ibn Nail, 1563–1578; Tabal, 1578–1589; Unsa I, 1589–1599; 'Abd al-Kāder II, 1599– 1605; 'Adlān ibn Aba 1605-1612; Bādī, 1612-1615; Rabāt, 1615-1643; Bādī "the Bearded," 1643-1678. [This king conquered the Shilluks and captured many slaves. He was a patron of learning, and fond of learned men, and built a mosque in Sennaar.] Ansa II, 1678-1689; Bādī "the Red," 1689-1715; Ansa III, 1715-1718 [he was deposed]; Nūl, 1718-1724; Bādī abu-Shallūkh, 1724-1762. [Īyāsū, king of Abyssinia, invaded Sennaar, but was defeated with great slaughter; in the reign of Bādī, M. du Roule was murdered at Sennaar]; Nāser 1762-1769; Ismā'īl 1769-1778; and 'Adlān II. 1778-1789, the last of the Fung kings. In the period of anarchy which now began we have Awkal, 1789; Tabal II, 1789; Bādī V, 1789; Hasab-raba, 1790; Nawwar, 1790; Bādī VI, 1791-1821; Ranfi and Bādī VII. The kings of Shendi were 16 in number and reigned 236 years.

Soon after Selim had conquered Egypt he appointed a series of governors, i.e. "Kashafa" (Al-Ghuzz) to rule his portion of Nubia. and supported their authority with Bosnian troops. These had built fortresses at Aswan, Ibrim, and on the Island of Sai, and under Hasan Küshī their power was great, for they drove all the Arabs southwards to Dongola. After Hasan's death the Fungs wished to add Northern Nubia to their kingdom and they sent an army to occupy it. Ibn Janbalan, the chief of the Ghuzz, collected an army and set out to drive back the invaders to the south. A battle took place at Hannek, and the Fungs were defeated with great slaughter, and retreated rapidly, leaving their path strewn with their dead. It is said that the Bosnians collected the blood of their enemies in a large vessel, over which they built a "Kubbah" or domed edifice, which henceforward marked the boundary between the territory of the Fungs and the Bosnians. From this time to 1820 the Ghuzz ruled their country in peace. Remains of scveral of the Bosnian fortresses are still to be seen in Lower Nubia (Dār Mahass and Dār Sukkot), both on the islands and on the river banks. There are two between Wādī Halfah and Semnah, one on the Island of Jazīrat al-Malik, one on the west bank of the Nile a little further south, and one on the Island of Sai. Each consisted of a central fort surrounded by walls about 24 feet high and 5 feet thick. On each wall was a high tower which was ascended by steps. The sloping stone work from the river to the walls of the forts is in a good state of preservation at the present day. In 1820 Ismā'īl appointed Hasan ibn Sulēmān Kāshif of the Nile Valley from Aswān to Wādī Halfah.

In 1820 Muhammad 'Alī sent his youngest son Ismā'il with an army of 5000 Turks and Arabs to conquer Nubia. He advanced without difficuly to Dongola, where he fought and defeated the Mamlūk Beys who had fled there from Egypt. He then marched on to Khartum, Sennaar and Fa-Zo'gli, and established the sovereignty of Egypt. On his return to Shendi he was invited to a banquet by Nimr, the Mekh of Shendi, who, whilst his guests were drinking, set fire to the house, and Isma'il and his followers were burnt to death. This took place in 1822, soon after the founding of the city of Khartum which Muhammad 'All intended to be his capital in the Sūdān. When the news of this treacherous act reached Muhammad Bey, who had gone to take possession of Kordofan for Muhammad 'Alī, he hastened back to Shendi with a large army, to avenge Ismā'il's death. He bombarded the town and destroyed the palace and most of the houses, and then he and his troops entered in and massacred every person they found there. Nimr escaped, but his subjects suffered terribly, and a true and full account of the atrocities committed by the Blacks is unprintable. In 1839 Muhammad 'Alī, then about 70 years of age, visited Kharțum and Fā-Zō'glī, and he determined to exploit the Sūdān to the utmost, his chief object being to obtain an unlimited supply of gold and slaves. He interviewed the chiefs of all the tribes, and with great adroitness stirred up strife everywhere. His object was to make the various chiefs attack each other, and when the fights were over he appropriated their lands and possessions and destroyed the remnants of their peoples. He seized the Province of Taka (Kasala), and the capture of the town was followed by the slaughter


of hundreds of unarmed men and women and children, and the four hundred Arnauts, *i.e.* Albanian mercenarics, which he had with him committed atrocities which in devilish cunning and cruelty surpassed any that the pagan Blacks from the south had ever committed.

About 1840 Ahmad Pāshā, governor of Khartūm, made the Dongola Province, i.e. Kash, or Küsh, and the Berber Province, two of the seven Provinces of the Sūdān; thus Muhammad 'Alī's Sūdān included all the territories of the ancient kingdoms of Napata and Meroë. During the next 40 years Nubia and the provinces to the south were reduced to a state of ruin and absolute misery by the misrule and oppression of the Egyptians. The immediate result was the rebellion fomented and directed by Muhammad Ahmad now commonly known as the "Mahdi," This remarkable man was born about 1843 on the Island of Darar, and was a native of the Dongola Province, and therefore a "Kūshite." His father was one 'Abd Allah, a boat-builder, and his mother was called Zēnab; Muhammad Ahmad was a posthumous son. In 1881 he declared publicly that he was the Mahdi, whom the Muslims expected to appear A.II. 1500, i.e. A.D. 1882. The authorities in Khartum tried to capture him, but he defeated the Government troops on several occasions in 1881 and 1882, and in January 1883 Bara and Al-'Ubed fell into his hands. In November he defeated Hicks Pāshā and annihilated his army, and Egypt decided to abandon the Sūdān. In January 1885 the Mahdī's troops captured Khartum, and General Charles Gordon was murdered shortly before sunrise on Monday the 25th. It was not the strategy of the Mahdī nor treachery on the part of Gordon's men which brought about this result, but the operation of Fate. The river had filled the ditch which protected Khartum with mud, and then slowly drained away; over this mud the Mahdi's troops scrambled and entered the town and swarmed into the palace and speared Gordon to death. The Mahdīists slew thousands of people (Slatin says 4000, Ohrwalder 10,000) in the cruellest manner possible, and Gordon's head was cut off and sent across the river to the Mahdī. The Mahdī died on June 22, and the Khalīfah 'Abd Allāh began to mature his plans for the conquest of Egypt. In 1886 Wādī Halfah was made the frontier of Egypt on the south,

and on June 4, 1888, the last detachment of British troops was withdrawn from Aswan, and Egypt was left to the protection of the Egyptian Army which had been called into existence by Sir Evelyn Wood, General Grenfell, Col. Kitchener and others. In 1896 the British Government felt that the time had come to reduce the Khalifah's power, and they ordered an advance on Dongola, The expedition was led by the Sirdar, Sir Herbert Kitchener, who on June 7 destroyed the Khalifah's frontier force at the Battle of Ferket (Farkat), and advanced to Marawi, the modern town near the site of the ancient Napata. On September 2, 1898, he bombarded Ummdurman, and a fierce battle took place; at the close of the day the Dervishes broke and fled, and Kitchener had conquered the Khalifah 'Abd Allāh. The Dervish loss was 10,800 killed and 16,000 wounded: the Anglo-Egyptian loss was 48 killed and 382 wounded. For fine accounts of the Battle of Ummdurman see Sudan Campaigns by "an Officer," p. 191 ff., and Royle, Egyptian Campaigns, p. 551. When Kitchener rode into the town it was found that the Khalīfah had escaped; over 10,000 prisoners were set free, and a few days later the British destroyed the Mahdi's tomb. In November 1899, General (now Sir) F. R. Wingate pursued the Khalifah to Umm Dabrēkāt, and after a fierce fight killed him and about 1000 of his followers. By the Anglo-Egyptian Agreement of March 1899 the Egyptian Sūdān is bounded on the north by the 22nd parallel of north latitude; on the east by the Red Sea, Eritrea and Abyssinia; on the south and south-west by a line running through the Libyan Desert, by the Sultanate of Wadai, and by the ridge of rising ground forming the watershed between the Congo and Shari on one side, and the Nile on the other; and on the north by the Lado Enclave and east of the Nile, by the 5th parallel of north latitude. That part of Nubia which is north of the 22nd parallel of north latitude is now reckoned to be a part of Egypt. The boundary is for all practical purposes marked by the Island of Faras. Thus Egypt rules the lower part of Nubia which she held effectively from the XIIth to the XXth Dynasty, and the country of Kash (Kūsh), and the Island of Meroë, and the region south of Khartum, become the Egyptian Sudan, over which in ancient days the Egyptians had no hold, pass under the rule of the British. For the history of these countries from

### NUBIA

1820 to the present time the reader is referred to Gleichen, The Anglo-Egyptian Sudan, 2 vols., London, 1915; Shoucair, The History and Geography of the Sudan, 3 vols. (in Arabic), Cairo, 1903; Wingate, Mahdiism, London, 1891; Slatin, Fire and Sword in the Sudan, London, 1896; Ohrwalder, Ten Years' Captivity in the Mahdi's Camp, London, 1892; Royle, Egyptian Campaigns, London, 1896; Budge, The Egyptian Sudān, 2 vols., London, 1907.



The tomb of the Mahdi at Ummdurman.

#### CHRISTIANITY IN NUBIA

Exactly how and when Christianity was introduced into Nubia is not known. Some have thought that the Ethiopian eunuch whom Philip baptized (Acts viii, 27) returned to "Ethiopia," and converted "Candace, queen of the Ethiopians," and that Christianity entered Nubia from the south in the first half of the 1st century A.D. But no evidence has been adduced in support of this view,

and all the known facts about the series of queens who bore the name of "Candace" show that it is untenable. Four queens called "Candace" are known: I. The queen of the kingdom of Semiramis. to whom Alexander the Great wrote a letter, and who is said to have reigned over Merce Βασίλισσα Κανδάκη Μερόης (Pseudo-Callisthenes, III. 18). 2. The onc-eyed Candacc who captured Philae and Syene and their Roman garrisons, but who was subsequently taken prisoner by Petronius at Pselchis, as Strabo states. 3. The Candace, "queen of the Ethiopians," mentioned in Acts viii. 27, 4, and the queen Candace who, according to Pliny (VI. 35) was reigning at Meroë when Nero's centurions passed through the town on their way to the south to discover the sources of the Nile. An inscription on the wall of a chapel of a pyramid at Meroë mentions most probably a fifth Candace. The name or title is written within a cartouche thus (  $M = 10^{\circ} M = 10^{\circ} K$ -N-T-A-IIEB-I-T. The last two signs have nothing to do with the name, except that they form a feminine termination, and so the name or title is K-n-t-a-heb-i. But it was thought by Lepsius and others many years ago that the sign reprint heb was a mistake for reprint, and if we insert this in the name we get  $\sum_{mm} \int \sum_{mm} \int K-N-T-A-K-I$ , which is probably the original form of the Greek Kavdánn. If this be so we have a fifth queen who bore the name or title of Candace. Griffith thinks (Karandg, p. 10) that  $\beta \approx 20$  KATAKE may be the Meroitic equivalent of  $\sum_{mm} \int \int \sum_{k} \int \int K-N-T-A-K-I$ , but it may be noted that the Syriac form of the name Candace is Knuan KUNDAKA (see Budge, Life of Alexander, p. 210, l. 12), and the Ethiopic forms are **<b>P7Rh** KENDAKE (Budge, Exploits of Alexander, vol. I. p. 106, l. 19) U?Rh: HENDAKE in ancient MSS. and **h?g.B**: HENDAKE in modern ones. Now, Candace No. 1 may or may not have been historical, but it is probable that she is not. Candace No. 2, whether she reigned at Napata or Meroë, cannot have been the queen whose eunuch was baptized by Philip, for she lived too early. Candace No. 3 was probably reigning when Philip was in Palestine, but there is no evidence that she or her subjects abandoned the worship of Amen-Rā, Isis and Osiris and

### NUBIA

became Christians. Of Candace No. 4 who reigned when Nero's centurions passed through her city we know nothing. Candace No. 5 whose pyramid is at Meroé may have been the queen of Meroe referred to in Acts viii. 27, or the Candace of Pliny. Therefore it seems to me that Christianity cannot have entered Nubia from the south; on the contrary such evidence as we have suggests that it passed into that country from Egypt.

Eusebius (Hist. Eccles., II. 16) and other ancient authorities thought that the new religion not only spread southwards from Egypt, but advanced in that direction rapidly. The persecutions of the Christians in Egypt by the Romans in the 2nd and 3rd centuries prove that the growth of Christianity frightened the Roman Emperors, who ordered their officers in Egypt to spare no pains in stamping out the new religion. Many Christians no doubt in order to save their lives and property apostatized, and many fled the country. But whither could they flee? The most natural place was some part of Nubia which could not be reached easily by the strong hand of Rome, and the Oases in the Western Desert. Wherever they went they took Christianity with them, and the merchant caravans which traded with the Nubians would report the doings and happenings in Egypt. The great persecution of the Christians under Galerius and Maximinus (305-313) filled the hills and deserts with monks, and even the Thebaid contained many comobites and anchorites. According to Bar Hebraeus (Hist. Dynast., p. 125) in the time of Constantine the Christianity of the Copts had penetrated all Egypt, Habshah (Abyssinia) and Nubah. Many of those who fled took refuge in the islands in the Nile, e.g. Arnitti, Sai, Nılwatti, Wassi, Nilwa, Ertemri, Narnarti, etc., and the remains of many Christian buildings, churches, monasteries, etc. are found at comparatively frequent intervals all the way up between Hannek and Marawi, and some of them are believed to be earlier than the 6th century. Many of these have been examined and described by Somers Clarke, Christian Antiquities in the Nile Valley, Oxford, 1912. But it is too much to say that Christianity was accepted by the Nubians generally in the 4th century, for Olympiodorus (ed. Bekker, p. 62), who visited the country between 407 and 425, says that Bejas and other tribes of the Blemmyes were pagans, and the famous Edict of Theodosius I (378-395) makes it

8

quite clear that the cult of Isis and Osiris flourished in Nubia at that time. And this condition of things remained unchanged thirty years later for Marinus of Flavia Neapolis tells us (ed. Boissonade, Leipzig, 1814, p. 109) in his *Life of Proclus*, that in his day Isis was worshipped at Philae.

The conversion of the Nubians to Christianity took place in the second half of the 6th century, most probably near the end of it, and the person who seems primarily to have brought it about was Silkō, the chief of the Nobadae and of all the Ethiopians. His famous inscription, which is cut in Greek on a wall in the temple of Talmis, *i.e.* Kalābshah (see Gau, *Antiquités de la Nubie*, pl. 1. No. 1; and Dittenberger, *Graeci Inscriptiones Selectae*, tom. 1. p. 303), is as follows:

#### TRANSLATION.

- I I am Silkō, Chieftain of the Nobadae and of all the
- 2 Ethiopians, I came to Talmis (Kalābshah) and to Taphis. Once, twice,
- 3 I fought with the Blemmyes, and GOD gave me the
- 4 victory over the three. I conquered them once and for all, and made
- 5 myself master of their cities, and established myself therein, together with
- 6 my troops for the first time I conquered them,
- 7 and they made supplication to me, and I made peace with them,
- 8 and they swore oaths to me by the images of their gods [Isis and Osiris], and I trusted
- 9 in their oaths that they were honourable men. Then I returned
- 10 into the upper part of my country. When I had become Chieftain
- 11 I did not follow behind other kings,
- 12 but [was] in the very front of them (*i.e.* he was greater than any king known to him who had preceded him in Nubia).
- 13 And as for those who strive with me for the mastery, I do not permit them to live

# NUBIA

- 14 in their own country unless they beg forgiveness from me.
- 15 For in the Lower Country I am a lion, and in the Upper Country I am an oryx (?).
- 16 I fought with the Blemmyes from Primis to Talmis
- 17 once. And of the other Nobadae in the south I ravaged
- 18 their lands, since they contended with me
- 19 As for the chiefs of the other nations who strive with me for the mastery,
- 20 I do not permit them to sit in the shade, but in the sun
- 21 outside, and they cannot take a drink of water in their own houses. As for those
- 22 who offer resistance to me I carry off their wives and children.

TEXT, Dittenberger, op. cit, vol. 1. p. 303.

- Ι Ἐγὼ Σιλκώ, Βασιλίσκος Νουβάδων καὶ ὅλον τῶν
- 2 Αἰθιόπων, ήλθον els Τάλμιν καὶ Τάφιν. ἄπαξ δύο ἐπο-
- 3 λέμησα μετά των Βλεμύων, και ό θεος έδωκέν μοι το
- 4 νίκημα. μετά των τριών απαξ ένίκησα πάλιν και έκρά-
- 5 τησα τας πόλεις αὐτῶν. ἐκαθέσθην μετα τῶν
- 6 όχλων μου τό μέν πρώτον άπαξ. ενίκησα αὐτών
- 7 καὶ αὐτοὶ ἡξίωσάν με. ἐποίησα εἰρήνην μετ' αὐτῶν
- 8 και ὦμοσάν μοι τὰ εἴδωλα αὐτῶν και ἐπίστευσα τὸν
- 9 δρκον αὐτῶν, ὡς καλοί εἰσιν ἄνθρωποι. ἀναχωρήθην
- 10 els τὰ ἄνω μέρη μου. δτε έγεγονέμην βασιλίσκος,
- 11 οὐκ ἀπήλθον ὅλως ὀπίσω τῶν ἄλλων βασιλέων,
- 12 άλλά άκμὴν ἕμπροσθεν αὐτῶν.
- 13 οἱ γὰρ φιλονικοῦσιν μετ' ἐμοῦ, οὐκ ἀφῶ αὐτοὺς καθεζόμ-
- 14 ενοι είς χώραν αὐτῶν, εἰ μὴ κατηξίωσάν με καὶ παρακαλοῦσιν.
- 15 έγω γαρ eis κάτω μέρη λέων είμί, και eis ανω μέρη αρξ είμι.
- 16 επολέμησα μετά τών Βλεμύων άπο Πρίμ[εως] έως Τέλ[μ]εως
- 17 εν άπαξ, και οι άλλοι Νουβάδων ανωτέρω επόρθησα τας
- 18 χώρας αὐτῶν, ἐπειδη ἐφιλονικήσσυσιν μετ' ἐμοῦ.
- 19 οί δεσπότ[al] των άλλων έθνων, οί φιλονεικούσιν μετ' έμου,
- 20 ούκ ἀφῶ αὐτοὺς καθεσθήναι εἰς τήν σκιάν, εἰ μὴ ὑπὸ ἡλίου
- 21 έξω, καὶ οὐκ ἔπωκαν νηρὰν ἔσω εἰς τὴν οἰκίαν αὐτῶν. οἱ γὰρ
- 22 αντίδικοι μου, άρπάζω των γυναικών και τα παιδία αὐτών.

8-2

This inscription shows that Silko defeated the Blemmyes on several occasions, and that after five fights he occupied Talmis (Kalabshah) and Taphis (Tafa), which none of his predecessors had done. And that he took their country as far south as Primis (Ibrīm). These victories he acknowledges were given to him by GOD, it would seem the GOD of the Christians. The gods of the Blemmyes he calls  $\tau \dot{a} \epsilon i \delta \omega \lambda a$ , referring presumably to Isis, Osiris and Priapus, who were still being worshipped at Philae. The Blemmyes were in the habit of sacrificing men to the sun, and were addicted to the cult of Priapus. These kings were, apparently, abominations to Silko, and as he was de facto master of the country and conquerer of the Blemmyes, and offered no opposition to Justinian's command to suppress the cult of Isis and Osiris at Philae, Narses was enabled to carry out the emperor's wish and transport the statues of these deities to Constantinople. The feeling of the country in general must have been in favour of the highhanded proceeding of Narses, or he could not have carried it out. Silko's victory over the Blemmyes and the removal of the statues took place about the same time, and it seems that it was Silko's successes that brought about the downfall of the worship of the gods of Philac. Some think that Silko had come to an understanding with Justinian and others with the Empress Theodora.

According to Bar Hebraeus (*Hist. Eccles.*, ed. Abbeloos and Lamy, tom. I. col. 220 ff.) Justinian sent a bishop and other envoys to Nubia, with gifts for the king, and Theodora sent Julian, a Jacobite priest, with letters to the duke of the Thebaïd, and instructed him to arrange matters in such a way that her envoy Julian should arrive in Nubia and use his influence on the king before the bishop sent by Justinian could reach that country. This the duke managed to do, with the result that Julian arrived in Nubia before the bishop and baptized the king and his nobles, and taught him the Jacobite faith. When the bishop reached Nubia the king and his people accepted the gifts which he brought, but refused to embrace his doctrines, and be baptized a second time. Bar Hebraeus adds, "Thus were all the people of the Küshites converted to the orthodox faith, and they became subjects of the throne of Alexandria. And Julian remained there for a period of

### NUBIA

two years. From the third to the tenth hour he stood and baptized in caves full of water, naked and with a girdle about him, the upper part of his body only being out of the water." Julian's work was carried on by Longinus of Constantinople. He was appointed by the Patriarch Theodosius, and went to Nubia with two assistants and stayed there for six years. He built a church and established clergy, and taught the Christian faith according to the Jacobites to the people. Under Silkō's successor, who was called Eirpanome, the temples of Tāfah, Kalābshah, Dakkah, Wādī Sabū'a, 'Amādah and Abu Simbel, were turned into Christian churches. Theodore, bishop of Philae, turned the pronaos of the temple of Philae into a church, and he covered its walls with plaster to hide the figures of the Egyptian gods, and built a shrine in it dedicated to St Stephen. All this happened before the close of the 6th century.

The place chosen for the capital of the Christian kingdom of Nubia was Dongola, which is now called "Old Dongola" as opposed to New Dongola, i.e. Al-Urdi; it is 351 miles from Wādī Halfah and is on the east bank of the Nile. Soon after 640 the Arabs captured the town and laid the people under the tribute known as the "Bakt." In 737 the Christian Nubians under their king Cyriacus marched into Egypt with 100,000 horsemen and 100,000 camels to protect their Patriarch Khail; they laid waste the country between Aswan and Cairo, and at the request of the Patriarch returned to their own country. In 1002 Raphael, king of Nubia, built many churches and monasteries, and in the 12th century Dongola was a large city, with many churches, and domed houses built of red brick, and wide streets. Mr James Currie found the remains of a monastery in the Oasis of Salīmah, 50 miles west of the Nile, and Mr Crowfoot found remains of churches at Firgi, Khalēwah, Amentogo, 'Arab Hag between Khandak and Old Dongola (see Budge, Egyptian Sūdān, vol. II. p. 300 f.). Abu Sālih (ed. Evetts) says that the Nubian Liturgy and prayers were in Greek, and that the Patriarchs of Alexandria consecrated their bishops, and Mr A. J. Butler thinks that Christianity was introduced into Nubia before the Egyptian Liturgy was translated into Coptic. [On texts in the Nubian language relating to Saint Mena and the Canons of Nicaea, see Budge, Nubian Texts, London, 1909, and Griffith, Nubian Texts of the Christian Period, Berlin, 1913.] In late Egyptian times, as we

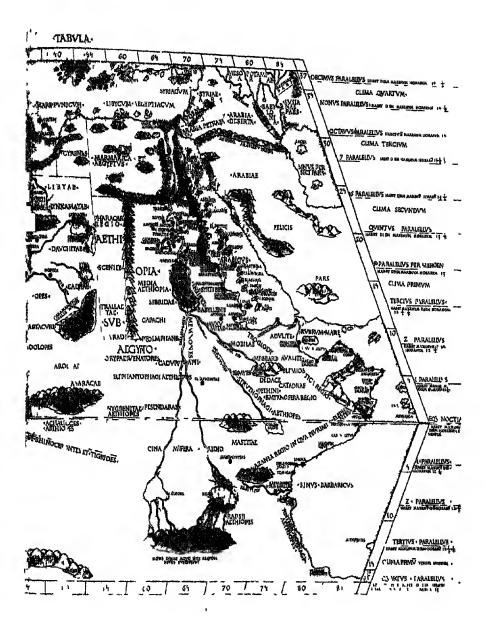
have seen. Nubia contained two kingdoms; the capital of the one was Napata, and the capital of the other was Meroe. In the 12th century there were also two kingdoms in Nubia; the capital of the one (Mukurra) was Dongola, which had taken the place of Napata, and the capital of the other ('Alwa, or 'Aliya, the of the hieroglyphic texts) was Sobah. Abu Salih (ed. Evetts, p. 236) says there were four hundred churches in the kingdom of 'Alwa, as well as monasteries built on the river banks and on the plain. John of Syria told father Alvarez in the 16th century that there were still one hundred and fifty churches which contained crucifixes, and pictures of the Virgin Mary painted on the walls. Each church stood within a fortified building, as in Northern Nubia. On the Blue Nile, about 12 miles from Khartum, are remains which are believed to be those of the Christian city of Sobah. Here there stood an old Merottic temple, which, judging by the Coptic cross which is cut on portions of some of its pillars, was turned into a Christian temple. The temple was dedicated to Amen, and the stone ram found there and now in Khartum was one of the chief objects of the cult.

The kingdoms of Mukuria and 'Alwa flourished from about 1100 to about 1250, when the kings of these countries began to quarrel. The country round about Dongola became filled with Muslims in the latter half of the 13th century, and in 1317 a mosque was dedicated to the glory of God in the town itself. From the time of the Patriarch Cyril (1235) the Nubian Church was left to manage its own affairs, with the result that serious dissensions between the clergy and the civil powers broke out, and the Muslims promptly took advantage of them. The persecution of the Christians in Egypt by the Muslims was extended into Nubia; many of the Nubians followed the example of their co-religionists in Egypt and apostatized, and married Arab women, many were killed, the churches were burnt and mosques erected in their places, and the Nubian Church ceased to exist before the end of the 14th century. Attacked by the Arabs on the north, and by the Blacks of Dar Für and Kordofan on the south, the Nubian peoples became tributaries both of the Bejas and the Blacks. Hasan the Geographer (ed. Robert Brown, London, 1896, vol. III. p. 836) says that Nubia

# NUBIA

was divided into fiftcen kingdoms, whose chiefs were subject to four overlords. He further says that the Nubians were governed by a woman, whom they called "GANA," and that having lost the light of the Gospel they have embraced a corrupt form of Judaism and Islām, and that their spiritual condition is "most wretched and miserable."

THE descriptions of Ethiopia given by Homer, Herodotus, Diodorus, Strabo and Pliny make it quite clear that they indicated by this name the vast tracts of country in Asia and Africa that were inhabited by dark-skinned and black-faced peoples. These they divided into two groups, Eastern Ethiopians and Western Ethiopians; the former lived in Arabia, Syria, Mesopotamia and India, and the latter in the regions west of the Red Sea, Egypt, and the Sūdan. The object of this book is not to deal with all the countries and peoples of "Ethiopia," but only with two of its countries and their peoples, viz. Kush and the Kushites, i.e. Nubia and the Nubians, and Abyssinia and the Abyssinians. In the preceding section it has been shown that the Semites of Western Asia knew the position of Küsh to the south of Egypt, but whether they considered it to be a part of Ethiopia is uncertain. The translators of the Bible into Greek identified Kush with Ethiopia (e.g. in Psalm lxvii. 23, where the Hebrew  $\psi_{12}$  is rendered by Ai $\theta_{i0}\pi ia$ ), and they, like the classical writers mentioned above, apparently knew nothing of Abyssina, or its position, or its people. The name of Ethiopia was definitely given to Abyssinia by those who translated the Bible from Greek into "Ethiopic," i.e. Gč'ez, and the Hebrew word Kush is translated by 'Iteyopeva Atras: or Ethiopia. And to this day the Abyssinians call their country Ethiopia, and this name for it appears in the Amharic version of the Scriptures. The old Geez version was begun at Aksum, probably soon after the introduction of Christianity into the country. But the region in which Aksum was situated must have had a native name by which it was known to the nations around, and this name was Habesh, from which the name Abyssinia is derived. The Aksumites preferred to call their country Ethiopia, and not Habesh, for to them Ethiopia was Kush, and the Küshites had, after their conquest of the Negro tribes, made themselves masters of the greater part of north-east Africa, with perhaps the exception of Egypt. The name of Habesh is derived from that of the Semitic tribe called Habashat,




MAP OF EGYPT AND ETHIOPIA ACCORDING FO PTOLEMY THE GEOGRAPHER, SHOWING THE T' GREAF CENFRAL AFRICAN LAKES, THE MARSHES OF THE NILE AND THE MOUNTAINS OF THE MOU

which was one of the most important of the Semitic tribes that crossed the Red Sca from South Arabia, and settled in Africa. Rossini has shown that the original home of the Habashat was Yaman in western South Arabia near the coast of the Red Sea ("Sugli Habashat" in the Rendiconti della R. A. dei Lincei, Rome, 1906), and this view is accepted by Enno Littmann (Deutsche Aksum-Expedition, Berlin, 1913, Bd. I. p. 41). But the Habashat were foreigners, and appear to have been regarded with no great favour by the native population, though they brought with them a civilization which was superior to their own. The name UNT Habashā is given in modern Amharic dictionaries, and Guidi says it takes the place of the "denominatione nationale 'Itčyopeya," and thinks that it is a very old equivalent for "Abyssinians" (see Nuova Antologia, 16 Giugno, 1896), and d'Abbadie (Dictionnaire, Paris, 1881, col. 9) says that this name of Ethiopia is only used by a small number of natives who can speak a little Arabic, but who do not know that it is "injurieux." It is possible that Habesh represents a very old name of Abyssinia, and some Italian authoritics (e.g. Dr L. de Castro, Nella Terra dei Negus, Milan, 1915, vol. I. p. 79) think it may mean "bastards," whilst others are inclined to connect it with the Amharic Phi washa a "cave" or "cavern." There were, as there still are, dwellers in caves in Abyssinia, but it is difficult to see how Habesh can be derived from wāshā. Strabo and others speak of Troglodytes or men who take refuge in caves, but these cannot have been the cave-men of Abyssinia, for Strabo had no knowledge of the existence of Abyssinia. They are far more likely to have been the hill folk to which the Egyptians gave the name of Antiu whom they fought frequently. There is no doubt, for all the authorities agree on this point, that if a native be called "Habashiyy" he feels insulted, and that it is regarded by the natives generally as an abusive epithet, and a word indicative of the contempt of the speaker for the physical or mental defects of the man whom he addresses. On the other hand the word may only have the general meaning of "common folk," like the Assyrian amelu khu-ub-shi, with which, I am informed by Mr Sidney Smith, it has been compared. One thing is certain, namely, that as early as the 4th century of our era Habashat was recognized as a name of Ethiopia

The extent of Ethiopia-Abyssinia in ancient days is unknown, but according to native tradition it included all the country lying between the Nile and the Red Sea, and from Northern Nubia to the Equator or beyond. Its boundaries on the north and south varied from time to time, especially in the south, and in the Middle Ages disputes over the boundaries, which were frequently followed by wars, were of frequent occurience. The authority of the Abyssinians over the western coast of the Red Sea must always have been of a shadowy character. The country of Abyssinia is bounded on the north and north-west by Nubia and the Egyptian Sūdān; on the north and north-east by the Italian Eritrea, French Somaliland and English Somaliland; and on the south by British East Africa. By a treaty made at Addis Ababa on 15 May, 1902, the frontier between the Sūdān and Abyssinia is marked by a line drawn from Khoi Um Hagai (I give the names as spelt by Gleichen) to Galabat, to the Blue Nile, Baro, Pibor, and Akobo rivers, to Helile, thence to the intersection of the 6° north latitude with the 35° longitude east of Greenwich. Menyclek II engaged himself not to construct or allow to be constructed any work across the Blue Nile, Lake Tsānā, or the Sobat river which would arrest the flow of their waters into the Nile, except in agreement with H. B. M's Govt and the Govt of the Sūdān. He also agreed to the formation of a commercial station in the neighbourhood of Itang on the Baro river, and granted to the British Govt. the right to construct a railway through Abyssinian territory to connect the Sūdān with Uganda. The western frontier of Abyssinia continues from the 6° north latitude, where it intersects the 35° longitude east of Greenwich, towards the south and follows the right bank of the Orno river to Lake Rudolph, and the eastern shore of this lake as far as the 3° north latitude, where the limit of Abyssinia comes to an end. On the east this portion of Abyssinia is bounded by the Italian settlement of Benadir. Thus Abyssinia has lost its sea-coast

The area of Abyssinia, like its frontiers, has varied considerably from time to time According to some authorities the country extended from the  $7^{\circ}-17^{\circ}$  north latitude in 1868, and from the 33° to the 40° east longitude. But Menyelek II added much territory to



ABASSINIAN MOUNIAINS WITH ANIAS NEAK ADUA THE FOWNS AND VIITAGIS ON THISE WITH NIGH INACCISSIBLE MOUNTAINS ARF OTTEN IURNID INTO TORTRESSIS, TROM WHICH THE INHABITANTS ARF OFTE FO DITA THE GOVERNMENT WITH IMPUNITY TROUTHED AND BY A FAMILY (ABSSINT TARIS 1880)

VIEW OI INE LIAT IOPPID WOUNIAINS OF SAKA AND AMBAS IN 1HF COUNTRY OF THE 'AGAW AND OF A PORTION OF THE TALLARE VALLES FROM THE DRAWING BY A RAFERAN ('ABISSINE, DARKS, 1880)

· ...

}

his kingdom, and at the present time Abyssinia, as a political kingdom delimited by treaties made between its king and England, France and Italy, extends from the  $3^{\circ}$  to the  $15^{\circ}$  (or  $16^{\circ}$ ) north latitude, and from the  $35^{\circ}$  to the  $42^{\circ}$  east longitude. The country is somewhat triangular in shape, the narrowest part, which is in the north, being about 300 miles from east to west, and the broadcst part, which is in the south, being between 900 and 950 miles from east to west. The area of this triangle was given in 1868 as about 500,000 square kilometres, but now as a result of the additions to the territory of the kingdom it may be said to be about 550,000 square kilometres. Naturally no exact figures can be given, for the country has never been surveyed as a whole.

Divisions of Abyssinia. Travellers and others state that the country is divided into Kingdoms and Provinces. De la Croix enumerates 10 Kingdoms and 10 Provinces; the former are Tigré, Dambia, Begamder, Gojam, Amhara, Enarya, Shoa, Angot, Damot-Dari and Damot-Adari : the latter are Mangasha, Salam, Wagara, Abba-Gale, Walqait, Sagad, Samien, Sloa, Walaga, and Deba. Ludolf mentions 9 Kingdoms and 5 Provinces, and Bruce found there were 4 Kingdoms, viz. Tigré, Amhara, Shoa and Gojam, and 19 Provinces. In Tigré were Enderta, Antalen, Siray, Bahr-Negus and Tigré (Tigray), and in Amhara and other parts of the country were Samien, Waldabba, Begamder, Walaku, Dambia, Damot, Agaumder, Kuara, Enarya, Rās al-Fīl, Thyelga, Sakahala, Guto and Lasta. Salt mentions 3 Kingdoms only, Tigré, Amhara and Shoa. Kingdoms were governed by hereditary feudal chiefs, the king being their overlord, and the Provinces were the possessions or estates of the king. At the present time the Kingdoms are divided into provinces and districts, some of which are governed by hereditary tribal chiefs, each of which has the title "Rās," and some by officials of various grades and titles. The three kingdoms to-day are Tigray, Amhara and Shoa. In ancient times Tigray in northern Abyssinia was the most important of the three kingdoms, for in it was situated the town of Aksum (identified by some with the - $T\eta \nu \epsilon \sigma i s$  of Strabo), which was not only the religious centre of the country, but the capital of the Kingdom. Its seaport was Adulis, the modern Zullah, and it was a rich and prosperous town; in later times it lost its importance, and Adua became the capital. The

present capital is Makalay. The principal Provinces of the Kingdom are Ader (capital Adigrat), Antalen, Auemder, Arsay, Ashangay, Bagalay, Bahr-Negus (capital Digsa), Enderta (capital Makalay, and chief towns Tehelikot and Antalu), Yambela, Gheralta (capital Auzen), Lasta (capital Sakota, chief town Lalibala), Mangasha,



A plate from the XPIDTIANIKH TOHOFPAGIA of Cosmas, an Egyptian Monk. Reproduced from the translation by J. W. McCrindle (Hakluyt Society No. xcVIII) London, 1897.

- 1. The City of Adule.
- 2. An Ethiopian travelling from Adule to Axome.
- 3. The stele with the Greek inscription copied by Cosmas. Above it is a figure of Ptolemy Euergetës, armed with spear and shield and standing in a warlike attitude.
- 4. The throne which was assoribed to Ptolemy Euergetes by Cosmas, but erroneously. The inscription leads Δίφροι Πτολεμοικός, "Ptolemy's Chair."

Sagad, Salam, Saruy, Shoa, Sorat, Tembien, Tigray Makonen (capital Adua), and Zeluay.

Amhara, in Central Abyssinia, capital Gondar, which was for many centuries the capital of the whole of Abyssinia, has about 20 Provinces, the most important of which are: Abba-Galay, Alafa, Amhara, Angot, Armathyoho, Athyefer, Begamder (capitals Dabra

Tabor, the residence of King John, and Samara, the residence of King Theodore), Gondar, Deba, Fakuera, Ghimeluis, Kuara, Waag, Walqait, Waldebba, Wugara, Samien. The district of Gojam contains six Provinces; its capital is Monkorer.

The old capitals of Shoa were Ankober, Angolala, Litchay-Aureillo and Entoto; the present capital is Addis Ababa, which is also the capital of Abyssinia. Shoa is divided into three parts, Upper Shoa, Lower Shoa and Ogadeyn, in Somaliland. The three Kingdoms, Tigray, Amhara and Shoa, were ruled directly by Menyelek II, and the other provinces and districts which lie chiefly to the south-west of Abyssinia proper were governed by local chiefs and governors of whom he was the overlord. Among such provinces may be mentioned those of the Walagi, the countries of the Gallas. Oromos, Sidamos, the countries of the Agaws, Enarya, Ghera, Kumbata, and Kaffa (ancient capital Bonga, modern capital Andratchi). The chiefs of the Kaffa claim to be descended from Solomon and the Queen of Sheba, and the dominant class have a religion which is a mixture of monophysitism and paganism. The Kafikos represent the ancient dwellers in the land, and the Wattas are negroes.

One of the oldest towns in Abyssinia is Aksūm, and it was for many centuries regarded as the capital of the country; in MSS. it is often called the "Sion of Ethiopia" and the "New Sion" (Addis Sion), and the Ark of the Covenant which Menyelek I brought from Jerusalem found its resting-place there. Many other towns have been called the capital of Ethiopia, and among such may be mentioned Nush, Arka, Tegulet, Sokota, Barra, Gondar, Dabra Tabor, Adua, Antalou and Entoto. Towns which have special interest historically are Makdalā, which was captured by the British in 1867; Kueskuam, an important ecclesiastical centre; Tekangar and Kuarata, on Lake Sānā; Amba Maryam, Ismala, Yedjibay and Ifag; Madhera Maryam, famous for its churches and as a place of pilgrimage and as a market; Asmara, Gundet, Tchelkin, Sanafay, Fitchay, a central market, and Moger; Dabra Abraham, Dabra Maryam and Dabra Wark; Kobo, Rogay, Flabu, Aringo, Martola Maryam, Falenagher, Zuay. The newest capital of the kingdom is Addis Ababa, which was founded by Queen Taitu.

The configuration of Abyssinia is very remarkable. To the

north of it are the flat deserts of Southern Nubia, on the west are the lowlands of the Nile basin and the country of the Atbara, on the south are the lands of the Omo and Sofal rivers, and on the east and south-east is the western wall of the Eritrean rift-valley. Thus the geographical Abyssinia is smaller than the political Abyssinia, and it may be described as a high rugged triangular plateau which slopes away on the north-west towards the Valley of the Nile, on the south-west towards the region of the great rivers, and on the east towards the sea. The learned Sapeto divides it into three great terraces which lie in the direction north-east to south-west; these terraces represent Tigray, Amhara and Gallaland, and correspond philologically with the three languages Geez (Ethiopic), Amarıfina (Amharic) and Galla. The first terrace includes Tigray from the 15° to the 12° north latitude, and extends from Cusai and Hamasen to Lasta, which together with the River Takaze, the Astaboras of Strabo, formed the boundary of the great Aksūmite kingdom on the south. The second terrace extends from the 12°-9° north latitude, and the third from the 10° north latitude to the Valley of the Nile. Further north the first terrace consists of rocky strata, and the plateau is about 8000 feet above the sea, and above this rise up rugged, water-riven mountains which are sometimes nearly another 8000 feet higher. Access to the plateau is very difficult because of the precipitous character of the rocks, and the chasms in them, the sides of which are often perpendicular and often many hundreds of feet deep. Some of the stone hills have the appearance of gigantic flat-topped pillars, but generally the rocks look as if they had been twisted and wienched asunder by Titanic hands. The highest mountains are in the ranges of Agamay and Semēn, and the peaks of Dajan and Jared are more than 15,000 feet in height, and are covered with snow for the greater part of the year. The peak of Ammaveret to the north of Ankobar is said to be nearly 17,000 feet high, but such estimates are more or less conjectural. The parallel 10° N.L. may be said to mark the division between Northern and Southern Abyssinia as far as the height of the plateau is concerned, for south of this parallel the mountains and hills are lower than those to the north of it.

The geographical position of Abyssinia has had a very great



#### 1 NATIVE OF THE EASTERN DESERT DRAWING WATER FROM A WELL


effect upon the history and character of the Abyssinian Ethiopians. In ancient days this rocky plateau was practically inaccessible to the peoples around it, especially to any who wished to ascend to it with hostile intent. With the help and favour of those who lived on it merchants could and did travel up to it and transact business, but the Abyssimans were always able to destroy such enemies as wished to attack them whilst they were trying to make their way through difficult passes, and endeavouring to scale the rocky heights. The whole of geographical Abyssinia was a huge rockfortress, the walls of which were the mountain ranges, with their almost perpendicular sides, the passages through which in the narrow chasms and khors were known only to the natives. They could pour down in their thousands on to the coast-lands of the Red Sea or the lowlands of the Nile Valley, and having raided and plundered them could return to their heights at pleasure, where none could follow them. No ancient nation ever conquered the Abyssinians, in fact no ancient writer knew anything about the plateau and those who dwelt on it. The Ethiopians described by Herodotus, Strabo and other classical writers, were not the dwellers on the plateau, but the peoples who lived on the flat coast-lands of the Red Sea, and in the deserts to the west of the Nile, and the riverain lands to the south. The Abyssinians for centuries boasted that they were an unconquered people, and their self-satisfying belief in their invincibility was not disturbed until the British stormed and took Makdalā in 1867. Then for the first time in history they realized that a power stronger than their own existed, and they did not regain their complacency until Fate played into their hands and they were able to massacre the Italians at Adua. The advantage of the high rocky plateau to the Abyssinians was that it gave them immunity from invasion; its disadvantage was that it cut them off from the rest of the world.

The great rivers of Abyssinia flow from the east in a westerly or north-westerly direction, and so enter the Valley of the Nile. The Mareb which rises in Seray, and forms a part of the boundary between Abyssinia and Eritrea, bends to the south, then turns to the west, and as the Gash river flows out by Tāka (Kasala), and soon afterwards loses itself in the sands of the desert. The River Takaze is fed by several small streams as it flows through Begamder,

and near Lake Sana it turns to the noith, and after a large sweep flows to the west, where it is called the Setit, and reaches Tomat, where it is called the Atbara, and at length it enters the Nile about 790 miles from the place where it rises. Its waters are heavily charged with volcanic detiitus, and they carry down to Egypt the rich fertilizing mud and spread it over the whole country. The Atbarā is called by Strabo the Astaboras. The Abāi, or Abāwī, which is commonly known as the Blue Nile, because of the clearness of its waters, rises in the mountains of Sakala, and enters Lake Sānā after a course of 150 miles. It flows out of the southern end of Lake Sānā, and with the Bashillo, which rises in the north-east, it continues its course and, making a very large sweep, it turns to the west and joins the Nile at Khartum. Its total length is about 1100 miles. Its waters are heavily charged with alluvium, which in the course of centuries has formed the land of Egypt. Smaller rivers, some of which empty themselves into the Abai, are the Jamma, Muger, Yabus, Bolassa, Rahad and Dinder. Further south arc the Gelo, and the Baro and Piboi which together form the Sobat. The Auash or Hawash is fed by the Akaki and Kassām and other streams. It rises in the highlands of Shoa to the west of Addis Ababa, turns from north to south and then to the east, and passing through a passage which it has cut for itself in the eastern rock wall of the plateau, enters the lowlands of Danakil. Here it receives one tributary, and flows in a fairly bload stream towards the Red Sea coast; after a long winding course of some hundreds of miles it enters Lake Aussa near Tajura Bay, and disappears. The River Omo rises in the highlands of Shoa and 1s about 400 miles long; it has many tributaries and flows into Lake Rudolph

Among the lakes of Abyssinia may be mentioned: Ṣānā is 5785 feet above sea-level, its perimeter is about 163 miles, and it has an area of 3000 square kilometres, and in many parts of it is said to be about 300 feet deep, Lake Zuay which at its southern end joins a smaller lake, Lake Margherita, Lake Stephanie and Lake Rudolph. Scattered about the south-western parts of Abyssinia are many small lakes to which the natives have given names; these are filled with fish of a large size, and in several herds of hippopotami congregate.

The configuration of Abyssinia, in the geographical sense, may



#### 1111 RELIDERALL USED BY THE ABYSSINIANS ON LAKE SANA AND PV THE PROPERS WHO LIVE ON THE PANKS OF THE WHITE NIER

'be thus described: the country consists of a block of Archaean gneiss and schists, which has been intensely eroded by subaerial agencies; it has been capped by sheets of lava, and is flanked by Jurassic limestone; in places huge piles of volcanic débris form mountains reaching the height of from 15,000 to 16,000 feet in Semēn (Mill, *International Geog.*, London, 1911, p. 934). Another authority describes the country as a land of lakes, mountains and mountain torrents, and says that it is a "pear-shaped mountain clump," the main mass of which has been cut into island-like sections, which are separated by gorges and ravines, some of which are 4000 feet deep. The isolated mountains have naked perpendicular sides, and look like domes, or pyramids, or pillars, or obelisks. The highest mountain is Rās Dashan (15,160 feet, a little higher than Mont Blanc). The snow-line is at 13,000 feet (Meiklejohn, *New Geog.*, London, 1913, p. 357).

Population. It seems to be impossible to say what the population of Abyssinia really is, and the views of travellers and officials on the subject are conflicting and are often contradictory. No census of the whole country has ever been taken, and every estimate about the number of people in the country must, for some time yet, contain an element of guess-work. Some writers say that the population is about 2,500,000, and others 3,000,000. On the other hand Dr L. de Castro ( $\phi$ . cit., p. 84) thinks it is 8,000,000, while Morié, basing his statement on an estimate recently made (1903) by M. Ilg, the Prime Minister of Menyelek II, says that the total population of the Abyssinian Empire, including the countries recently annexed, viz. Ausa, Gallaland, Harar, and the Upper Nile, is 10,000,000 of inhabitants who live on an area of about 500,000 square kilometres. But all the known facts suggest that the actual population of Abyssinia to-day is under 4,000,000.

The Abyssinian People. Of the occupants of their country in prehistoric times the Abyssinians know nothing; they claim that they are the descendants of Ham, the son of Noah, that Ham begot Kūsh, and Kūsh begot Ethiops, after whom their country is named. But the Kūshites can hardly have been the earliest inhabitants, and it is very probable that the whole of the north-east quarter of Africa was peopled with Negroes, whose original home may have been situated in the western part of it. At a very early period there

ВI

9

seem to have been Semites in the country, traces of whose language are found in the language of the Egyptian hieroglyphic inscriptions. At a period almost as early the Kūshites, a branch of the great Hamitic family, drove back the Negroes and occupied the whole of Ethiopian Abyssinia. Several, certainly, but probably many, centuries before Christ Semites from Yaman in South Arabia left their lands on the shores of the Red Sea and crossed over into Africa. Among these people the tribe called Habashat was the most important, and as already said, the name Abyssinia is derived from Habesh, a form of Habashat. With the Habashat Semites, or perhaps following them, several other tribes migrated from Arabia to Africa; these were known as the "Ag'āziyān," i.e. the "free," and the Ethiopic language is called "Ge'ez" after them. The Habashat when they entered Africa found that the people they intended to settle among, and probably to conquer. were to all intents and purposes savages and barbarians, who knew nothing about working in metals, who lived in huts, and whose agricultural methods were of the most primitive description. In fact the Habashat were the first who introduced civilization into Abyssinia (Habesh). They built houses and temples of stone, they introduced a system of agriculture and taught the natives to terrace the hill sides, and they built reservoirs in which to impound the mountain torrents which had hitherto been allowed to dissipate themselves among the sands of the desert. They brought with them their Sabaean language, which was Semitic, and by means of it and their civilization they left an indellible mark upon the civilization of Aksūm. They made affinity with the natives, probably both by marriage and concubinage, but it is clear that they did not succeed in changing completely the physical and racial characteristics of the indigenous Abyssinian, who remains to-day what he ever was,

In all periods of their history the Abyssinians have "mixed" more or less freely with Semites and peoples of Negro or Negroid origin, but their country produces a type of man and woman, eg. in Shoa, whose form and physical characteristics approach perfection, and the type is not altered provided that the admixture of Semitic or Negro blood is not too great. The body is tall and well formed, the features are handsome, straight and regular, the eyes are bold and fearless, the nose good, the mouth sensitive, the hair dark brown

and curly, or long and straight and almost blue-black in colour. In the north (Tigray) the complexion is light, and sometimes almost fair; in Shoa it is light brown, and in Gallaland it is a very dark reddish brown, and sometimes quite black. The young Abyssinian women have in all periods of history been famed for their beauty, and the Muslims admire them greatly, and have often paid large sums for them. Their great velvety eyes are said to be one of their principal beauties. The broad-shouldered steatopygous women, who are withal well shaped, similar to those represented on the walls of the temple at Wad Ba Nagaa, are greatly in favour, especially in southern Abyssinia. At the present time there are in Abyssinia small colonies of Jews, Armenians, and Indians, whose number is said to increase steadily year by year, and those who have lived in the country for many years tend to become like Abyssinians in appearance, the skin darkening and the eyes changing colour. The Abyssinian is by tradition and instinct a lover of fighting and war, especially the natives of southern Shoa and Gallaland; from the latter country come the greater number of the recruits for the army.

The Gallas say that the name Galla means "immigrant," and they prefer to call themselves "Orma," or "Oroma," i.e. "the strong men." They are large and powerfully built, but their features are savage looking, and when they shake their long hair which they wear hanging over their shoulders like a mane, their appearance is animal-like and terrifying. In intelligence they are superior to all the other peoples in East Africa. The Abyssinians of Tigray and Amhara are very intelligent, and their shrewdness is often mingled with cunning. To the European they seem to be a lazy folk, and it is certain that the majority of them would rather walk about carrying a spear and shield or some more modern weapons, than devote themselves to work. They do not regard manual labour with favour. In business they are quick to apply the methods in use among European merchants and dealers, and self-interest is a prominent feature of their character. Many of them have a keen sense of humour. They are intensely religious, as we shall show later on, but their belief in magic is as great now as it was in their pagan days. Some paragraphs on their amulets and magical appliances will be found in another section of this book.

9-2

Trees and Vegetation. In the highlands there are few trees, for even in the days of Bruce the country was practically cleared of wood. During the raids of the chiefs and the wars which they made on each other the trees were cut down ruthlessly and burnt with sad waste In the extreme south and in Gallaland large forests of big trees still exist, and in some places the valleys are well wooded. and the shrubs and bushes give "cover" to many kinds of small animals. The commonest trees are the great sycamores and junipers. the date-palm and the mimosa, the acacia and the tamarisk, the great pines, gum tiees of various kinds, and many fruit trees, the peach. the apricot, the orange, the lemon, the fig, the banana, etc. The vine flourishes in the district which is between 5000 and 10,000 fect above sea-level, and on the plateau of Gojam towards the Nile it was carefully cultivated under the direction of some chief or the head of some church or the archimandritc of some monastery. King Theodore had this district laid waste in order to put an end to drunkenness among his people. In the valleys and forests many kinds of fruit-bearing shubs and small trees are found. The mountains are covered with perennial vegetation right up to their tops. This is due to the heavy mists which cover the ground during the summer rains, and prevent the immediate evaporation of the downpour that would otherwise take place (Bruce, Travels, vol. v. p. 98), and the withering of all grasses and plants. Thus an abundant supply of provender is always available for horses and asses, sheep and cattle, goats and pigs, etc. Flowering plants are very numerous, and the "Kosso" hai, a species of climbing rose, is found almost everywhere, its leaves being highly esteemed for their medicinal properties, especially in connection with diseases of the head.

Wild animals Bruce thought that no country in the world produced a greater number or variety of quadrupeds, whether tame or wild, than Abyssinia, and the narratives of a long series of biggame hunting travellers attest the truth of his opinion. Among the wild animals may be mentioned: the buffalo, many kinds of gazelle and antelopes, hyaenas of two kinds, dogs, fox, jackal, wolf, wild boar, elephant (held to be unclean), two-horned rhinoceros, giraffe, camelopard, lion, leopaid, panther, apes of many kinds, baboons, hares (held to be unclean), hippopotamus, crocodile, lizards, etc.



AN ALYSSINIAN WARRIOR ARMED FOR THE FIGHT

N

The "carnivorous bull" is an imaginary animal, and the zebra is not found in Abyssinia as some have stated.

Birds. Birds of many kinds, and in extraordinary numbers, are found in all parts of Abyssinia. Among these come first eagles, hawks, and vultures of various kinds, the crane and heron, and the glede is very common. Smaller birds are the swallow, grouse, woodcock, pigeon, duck, etc., and the parrots, jays and many quite small birds have brilliant plumage. Owls are rare, but black and white crows, and ravens with a tuft of hair at the back of the head are common.

The principal crops are: coffee, which is grown chiefly in Kaffa (whence our word coffee), sugar, cotton, limes, lemons, bananas, indigo, millet, grain, Indian corn, barley, beetroot, pepper, lentils, chickpeas, vegetables of various kinds, cabbage, cauliflower, beans, etc.

Reptiles and Insects. According to Bruce (Travels, vol. v. p. 248) there are no serpents of any kind in Upper Abyssinia, and no remarkable varieties in the southern part except the large snake called the Boa, which is often 24 feet in length, and is as thick as an ordinary man's thigh. He lives in the stagnant grassy pools of rivers, and feeds upon animals of the antelope class, which, having broken all their bones, he swallows whole. Scorpions and the horned viper (cerastes cornutus) are common; the latter is about 13 or 14 inches long, and its bite is deadly. The winged basilisks with crests and combs, that live near lakes and destroy all who come near, seem to be fabulous creatures; the "flying fiery serpent," the offspring of the cockatrice, mentioned in Isaiah (xiv. 29) was nothing but a young serpent, and its mother was a serpent. Among the Gallas the serpent is sacred, and offerings of milk are made to it regularly. Insects of many varieties abound in Abyssinia, and the swarms of flies which fill the country from May to September render life in all the lowlands near the Atbarā wellnigh unbearable. Bees exist in myriads all over Abyssinia, and every village, and almost every family cultivate the "honey fly," for now as in Bruce's day, honey is the principal food of all classes of people. The bees build in the cages or baskets which are hung upon the trees, and in the nests which they make for themselves in the trunks or branches of the trees. The colour of the honey varies according

to the flowers and herbs on which the bees feed; the honcy at Dixan was red like blood, and that made by the bees that build in the earth was nearly black. Great quantities of honey are produced in Gallaland, and when the bees are about to swarm the natives smear the insides of the hives with fragrant substances, and set up shouts in order to make them settle in it. Abyssinia has been described as the "land of milk and honey," and when its immense herds of cattle and untold myriads of bees are considered, the appropriateness of the description is manifest.

Railways. A railway has been built by the French from Jibuti to Addis Ababa, the capital, via Dire Dawa, length 495 miles. The Asmara-Keren-Agordāt Railway will it is hoped be eventually pushed on to Gallabat, on the frontier of the Egyptian Sūdān. A large quantity of Italian cotton is transported to Adiquala on the frontier for Gandar. The Posts and Telegraphs are administered by the French.

Trade. The total annual value of trade, imports and exports, is about £2,000,000. Trade by the Jibuti Railway, exports and imports, was in 1911 valued at £819,671; in 1912 it was £588,924. The principal articles were cotton shirting and other stuffs, coffee, both Harrari and Abyssinian, hides and skins and wax; rifles 370 metric tons, cartridges 995 metric tons. Trade between Abyssinia and British Somali posts was valued at £74,000; trade between Boran, Dagodi and Italian Somaliland was valued at £27,900. The Sūdān trade is carried on chiefly via Gambela on the frontier, but Gallabat and Roseires share in it. Export duty from Abyssinia is 10 per cent. ad valorem, which is collected before the goods leave the plateau. At Gambela there is an import duty into the Sūdān of 6 per cent. of which I per cent. is export duty from Abyssinia, and 5 per cent. import duty into the Sūdān. Gambela is on the Baro river, and is leased to the Sūdān for transport trade. The journey to Khartum takes seven days, and from Khartum to Gambela eleven days. In 1911 exports were £E37,754, and imports were £E27.992; total £E65,712. In 1912 exports were £E38,720, and imports were £E34,280; total £E73,000. The exports are: Hides and skins, chiefly from Jimma and Nekempti. Wax, of which about 600 tons are exported to Europe annually. Ivory,

Government monopoly. Some was sold in London in 1912

at £107 per cwt. In 1911 about 68 tons were exported at Jibuti, value £45,480. Rubber is a Government monopoly in the hands of a merchant; the centre of the trade is Goro near the source of the Baro river. The export of rubber in 1911 amounted to 3572 frasulas, i.e. about 1180 tons. Coffee grows wild in many places, and immense forests of it exist unutilized in the provinces of Guma and Kaffa; the Arabs call the tree the "tree of Kaffa," whence our name for the berry. There are two kinds, the Abyssinian which grows from Arusi and Sidamo to Western Abyssinia, and the Harrari which grows in the district of Harrar. The Kaffa coffee is superior to the Brazilian; it is mixed with Mocha coffee at Aden and sold as Mocha. In 1911, 1,349,989 kilos were exported, the value being  $\pounds 55,364$ . Civet is obtained in Wallega and Jimma; the trade in this article is mostly in the hands of Aden Arabs. Gold is obtained from the Birbir river near Gambela, but in very small quantities; the quartz gold found is not worth working. Sugar cane plantations have been made on the River Baro near Gambela, and there is much demand for sugar in the Egyptian Sūdān.

Money was first struck in recent times by Menyelek II. On the obverse is the king's effigy in profile, facing right, wearing the triple crown surmounted by the so-called Coptic Cross. The legend is Jan-Menyelek II, king of the kings of Ethiopia, and beneath is the date of his accession, 1881, i.e. 1889. On the reverse is an Abyssinian lion wearing a crown, and the legend is "Conquering lion of the tribe of Judah." A third legend reads "Ethiopia stretches out her hand only to God." This last is a version of Psalm lxviii. 23 where the Ethiopic text has, "Ethiopia shall make her hands to reach God"; the published Amharic version of the words has the same meaning. Silver dollars are of two kinds, viz. the Maria Thérèse, which the natives call "talari" (i.e. thaler) and is accepted everywhere, and the dollar struck by Menyelek II which is current chiefly in Addis Ababa. The latter weighs 4331 grains, and its value is about two shillings, or in Egypt 9 big plastres. In many parts of Abyssinia the money struck by Menyelek is not regarded with favour, and whilst the Maria Thérèse dollar maintains its value outside Abyssinia, I have often bought the Menyclek dollar in the Sūdān and Aswān for 3-5 plastres apiece. The commonest copper coin is the kuersh **\$4.20** kuërasha, the value of which was

ordered by Menyelek II to be the one-sixtcenth of a dollar (talari). In many parts of Abyssinia money has no fixed value as in Europe, but is regarded as merchandize, and its value varies from time to time considerably. Thus in some places the talari was worth only ten piastres, whilst in others it was worth sixteen, or even more. Menyelek II tried to stabilize the value of this coin, but only partially succeeded. In some districts coins made of iron are still current. In some districts money made of salt is current. It was first introduced into Abyssinia by one of the tribes of the 'Afar called "Amole," and the piece of salt which takes the place of a coin is known as Amole **h**PA: to this day. The Amole is a piece of rock salt from the great plain of Ragad which lies between Dankali and Tigray, and is wholly covered with a thick layer of rock salt. It has the shape of a whetstone and varies in length from 10 to 12 inches, and in width and thickness from 14 to 24 inches in the thickest part; its weight is about 17 ozs. The value of the Amolē varies from time to time and place to place, from 10 to 40 being equal in value to one talari.

Some of the pagan kings of Aksūm had a coinage, and among these were :

I. Aphilas  $A\Phi AC = BACIAEYC AZOMITON BILIAIMHAH$ , who is perhaps Filyā or Safēlyā of the King Lists, was king of the Aksūmites and a native of Dimēlē.

2. Endybis EN $\Delta \vee$ BIC  $\odot$  BAEI $\wedge$ E $\vee$ E, who is perhaps the Hendör of the King Lists, was king of the Aksūmites and a native of Dakhy  $\Delta$ AX $\vee$ .

3. Alalmiryis (?) AAAMIPVIE or Alalmidis AAAMI $\Delta$ IE, who is perhaps 'Ella 'Amīdā, the father of 'Ezānā.

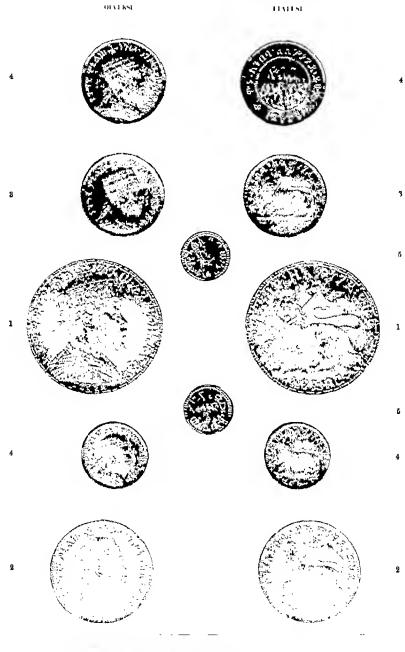
4. 'Ezānā **Oli':**, in Greek A $\epsilon\iota\zeta avas$ , H $\zeta ava$ , H $\epsilon\zeta ava$ , the son of 'Ella 'Amīdā, the "Constantine of Abyssinia," who reigned at Aksūm in the 4th century of our Era. These four kings were pagans.

5. Kaleb, the son of Thezena, XAAHB  $\vee IOE \Theta E(Z)ENA$ , who was also a king of Aksūm, was a Christian, as were the following:

I. Gersem [EPLEM: the Biblical name Gersom (?).

- 2. Yathlia (?) IAOAIA (?).
- 3. Ochlas (?) OXAAE (?).
- 4. Be'ese Anaapheon (?) BICI ANAAΦEωs.

#### COINS OF MENVELEN II



- 1 THE BERR OR SHIVER DOLLAR OF MENYELEK IL.
- 2 THE HALF DOLLAR (YABER WAD) WEIGHT THE HALF WALFT, OR HALL DI VCHW
- & THE QUARTER DOLLAR (VABLER RUB) IN SILVER
- I THE QUARTER DOLLAR (YABLER MATOWARL) IN COLLE
- I ONE EIGHTH OF A DOLL AR (YAB) ER TENCA)

5. 'Ella Gabaz EMAFABAZHT.

6. Joël. The legend on his coins is in Ethiopic characters and read:

# *ነገሥ*አየአለ = ንጉሥ፡ ሊዮኤል፡ ከረስተስመስለነ = ክርስቶስ፡ ምስሌነ።

i.e. "King Joël. Christ with us."

7. Wayzēnā (?) OYAZHN. Some of his coins bear the legend in Ethiopic characters thus:

# ዘየደለለአሐዘበ = ዝይድሎ፣ለአሕዛብ፣ ዘወዘነዘነገሥ = ዘወዜና፣ዘንጉሥ<sub>ዘ</sub>

i.e. "May this be useful to the peoples. Of Wazena, of the king."

8. 'Armākh. Copper coins of his bear the legend :

### ነገሥአረመሐ =ንጉሥ፡አርማሕ።

# 

i.e. "King 'Armākh. Gladness let there be to the peoples."

9. Hatazā (?). His coins bear the legend :

**フフルホナオ: = ファーメー: ホナ**サ(?)=

### መሀለለአሐዘበ = መሀል፡ለአሕዛብ ፡፡

i.e. "King Hatazā (?). Mercy to the peoples."

10. Mhygsn (?) **mh????**. The vocalization of this name is unknown.

Attempts to deciper the legends in Greek and Ethiopic letters on Abyssinian coins were made by Longperrier and d'Abbadie, but the first to obtain trustworthy results were Prideaux, Dillmann and Halévy. Since their efforts were published many more coins have been discovered, and the latest and best account of Abyssinian numismatics is by Littmann in his *Deutsche Aksum-Expedition*, 4 vols., Berlin, 1913. There the reader will find drawings and reproductions of all the principal types of the coins of the pagan and Christian kings, with reference to authorities, and photographic facsimiles of coins.

Weights. The I quintal (cwt.), pound, ounce, half ounce, drachm, scruple (24 grammes) are in common use, and we have the *ratel* (= 0.99 lb.), and the *ferāslā* **f-c-n\Lambda**: = 25 *ratel* = 37 lbs. Four ferāslās = 1 $\frac{1}{2}$  kantars (I kantar = 99 lbs.), and 59.3 ferāslās = I metric

ton or 2226 ratels. Ivory and rubber are weighed by the waggia; the waggia of ivory = 480 dollars, and the waggia of rubber 640 dollars. The load of a mule is 96 kilos, of a camel 192 kilos, and of an ass 50 kilos. Measures. A madga = 28 litres, a tchēn  $\mathbf{P}_{2}^{*}$ : = 280 litres, a quanā = 4.67 litres, a dawulla = 20 quanā. Linear measure. The cubit, foot, palm, thumb, kilometre, mile, league = 2 or more kilometres.

Minerals. In Shoa large substrata of granite covered over with clay are found, basalt and trachite are found in the beds of rivers, there is lignite in Entoto and Dabra Lībānōs, and small quantities of gold have been obtained from thin lodes in quartz formations. In the south the natives wash gold out from the sands of the rivers. Some authorities quoting South African legends assert that the kings of Aksum worked the gold mines of Zimbabwe and Monomotapa, and the Abyssinians themselves have a tradition that gold was at one time obtained in such large quantities from the western slope of the plateau that the chains with which prisoners were bound were made of gold. At the present time little gold is found, and that little is used up in the country, none being exported. Iron and copper occur in large quantities. From Semēn come the semi-precious stones, turquoise, carnelian, jaspers of various colours, and agates. Tigray is famous for its rock salt, which, as already said, is used as currency, and the thermal springs in various places prove the existence of beds of sulphur and magnesia.

#### THE ABYSSINIAN CALENDAR

This Calendar is a subject of considerable difficulty; no one is certain about its origin, and it is not clear when the Abyssinians adopted it. Originally their year consisted of two seasons only, a dry season and a wet season, or as we might say summer and winter. Now they have four seasons, **mRO**. spring, **N**, summer, **R**, **C**. autumn and **N**, summer, **M**, say, Bagā, Saday, Keramet. Their year contains 12 months of thirty days each, and 5 epagomenal or supplementary days; in leap year another day is added. The 12 months are:

1. Maskaram **milil?** begins on August 29 of the Julian Calendar.

2. Tekemt TAT begins Sept. 28.

Khadār	ጎዳር፣	begins Oct. 28.
Tākhshāsh	ナイリア	begins Nov. 27.
Ţer	ተር፡	begins Dcc. 27.
Yakātīt	የከቲት፣	begins Jan. 26.
Magābīt	መጋቢት።	begins Feb. 27.
Mīyāzyā	7.9H.9:	begins Mar. 27 (26).
Genbōt	<b>ግን</b> በት።	begins April 26.
Sanē	ሰኔ፡	begins May 26.
Hamlē	ሐምሴ፣	begins June 25.
Naḥasē	ንሐሴ።	begins July 25.
	Tākhshāsh Ţer Yakātīt Magābīt Mīyāzyā Genbōt Sanē Ḥamlē	Tākhshāsh       ナーイ・リーン・         Ţer <b>FC</b> :         Yakātīt <b>Ph1:1</b> ··         Magābīt       መ_D,1.7··         Mīyāzyā <b>Л.Р.Р.</b> :         Genbōt <b>Л?Л.1··</b> Sanē <b>İZ</b> :         Hamlē <b>₼.Р.А·</b> :

The reformed Calendar, which was due to the activities of Pope Gregory XIII in 1582, changed the date of the first day of Maskaram, the first month of the Ethiopian year, from August 29 to Sept. 8. Subsequently the date was changed from Sept. 8 to Sept. 9, and later from Sept. 9 to Sept. 10. According to the Gregorian Calendar, Maskaram begins on Sept. 8, Țeķemt on Oct. 8, Khadār on Nov. 7, Tākhshāsh on Dec. 7, Țer on Jan. 6, Yakātīt on Feb. 5, Magābīt on March 7, Mīyāzyā on April 6, Genbōt on May 6, Sanē on June 5, Ḥamlē on July 5, Naḥasē on Aug. 4, and Pāguemēn on Sept. 3.

The five epagomenal or supplementary days are called Paguemen \$7.77: or the "Little [month]" 7011:. According to the reckoning of the Abyssinians the first day of Maskaram, i.e. New Year's Day, falls on August 29, a date which was chosen by them to commemorate the Era of the Martyrs (or Era of Diocletian) which began on August 29, 284. But the first day of Maskaram is usually the 11th of September according to European nations. The Abyssinians declared that the Creation of the World took place at the autumnal equinox 5500 years before the birth of Christ, and for some time dated events by the year of the world, A.M.; but later they adopted the Era of Diocletian, by which they lost ten years, though at the same time, because they had antedated the birth of Christ (according to the Era of Dionysius Exiguus, they gained three or two years). The net result of all this is that on and from Sept. 11 to the end of our year their year is seven years behind our date; on and from Jan. 1 to the 5th day of Paguemen (Sept. 10) it is eight years behind. In computing dates of Abyssinian events further difficulty is caused by their calculations as regard leap years, and it is wellnigh impossible to explain why their New Year's Day, the first of Maskaram, is represented by September 11 and not August 29. (See Ludolf, *Historia*, p. 385, and C. F. Rey, *Unconquered Abyssinia*, London, 1923, p. 161 f.) Some think that the Abyssinians, who were always greatly influenced by the Jacobite teachers of Syria, adopted the so-called Era of Antioch which was introduced into that country by Panodorus, an Egyptian monk who flourished in the reign of Arcadius. In his Chronographia he reduced the age of the world by ten years, and made the birth of Christ to take place three years later than other chronologers.

The manuscripts show that the Ethiopians used at least four Eras in dating events, viz.:

The Era of the Incarnation.

The Era of the Martyrs, or Era of Diocletian.

The Era of the World.

The Era of Mercy, in which the years were reckoned according to the great lunar cycle. The Era of the Incarnation and the Era of the Martyrs are practically the same, but it may be noted that the Era of the Martyrs was not established to commemorate the Martyrs. It probably owes its origin to reasons which were connected with the fixing of Easter by the Coptic Church. The efforts of Dionysius Exiguus, Anianus, Panodorus and Anatolius to establish a system of chronology have made Ethiopian Chronology a matter of considerable difficulty. A very useful monograph on the subject has been written by M. Chaine (*La Chronologie des temps Chrétuens de l'Égypte et de l'Éthiopie*, Paris, 1925), and to this the reader is referred for a general history of the works of the chronographers, and a valuable series of tables.

The names of the days of the week are Ěhūd **hu**: Sunday (Ist day), Sañō **n**?: Monday (2nd day), Māksañō **nhň**: Tuesday (3rd day), Rabū **in:** Wednesday (4th day), Amūs **honn:** Thursday (5th day), Areb **hC:n:** Friday (literally, the Eve of the Sabbath, or Saturday), Kedāmē **P:** Saturday (literally, the first day). The influence of the Copts has made the Abyssinians to call their months by the *Arabic forms* of their Coptic names, and thus we have:

I.	Tōt	ቶት፡	Coptic	Thoth.
2.	Bābē	ባቤ፣	37	Paopi.
3.	Khatūr	ጎቱር፡	23	(Athor. Hathor.
4.	Kīyāhak	ኪያሀከ።	**	Choiak.
5.	Ţūbā	ሙባ፣	"	Tōbi.
б.	'Amshīr	አምሲር፣	,,	Makhir.
7.	Barmahāt	በርመሃት፣	**	Phamenoth.
	Barmōdā		"	Pharmuthi.
9.	Bashansh	በሽንሽ፡	,,	Pachons.
10,	Bā'ūnē	በውኔ፡	,,	Paōni.
II.	'Abīb	አቢብ፣	**	Epēp.
12.	Masarī	መስሪ፣	**	Mesore.

The cardinal and intermediate points of the compass are : Dabūb **£A**.**A**: South, Samēn **A**.**Z**: North, Meshrāk **P**.**C**.**A**. East, Me'rāb **P'OC-A**: West, Lībā **A**.**A**: South-east, 'Azēb **XILA**. South-west, Mes'e **P'AO**: North-east, Bāher **AAC**: North-west.

Climate. The Abyssinian area has a typically tropical climate. except for the strip of low-lying country on the east, between the plateau and the Red Sea, where there are regular winter rains. October to April is an almost rainless period, the prevalent winds being from the north and east. This dry season is followed by the rainy season, which is preceded by the short period of the lesser rains lasting about three weeks in Kaffa in March, and Shoa and Eritrea in March and April. The highest temperature is met with on the western frontier : speaking generally the mean range of the temperature is from 50° to 85° Fahrenheit. Winds from Oct. to May are from the north and north-west; during the rainy season the winds are from the south. The great rains begin on the plateau in June and cease at the end of September or beginning of October. The mean annual rainfall on the plateau round Addis Ababa is estimated at 1300 millimetres; on the Chok plateau 1500 millimetres; on the Gondar plain up to the Takaze river it is 1000 millimetres : to the north of the Semēn mountains 750 millimetres until the basin of the Mareb is reached for which about 500 millimetres may be estimated. (See Lyons, Physiography of the River

Nile and its Basin, Cairo, 1906, pp. 194-211.) Thus in one part of Abyssinia the mean annual rainfall is in some places as little as 20 inches, and in others as much as 60 inches. Volcanoes. The forms of many of the rocks and rocky formations proclaim their volcanic origin, and many craters exist on the eastern slope of the plateau. And smoking hills, geysers and hot springs are found in many places. Earthquakes have been comparatively frequent in recent years. A large town in Tambēn was swallowed up in 1855, leaving in its place a lake from ten to twelve miles long (De Castro, op. cit., p. 84).

#### THE RELIGIONS OF THE ABYSSINIANS

According to a very ancient and widespread tradition in Abyssinia, the Abyssinians were descended from Ham, the second son of Noah, who with his brothers Shem and Japhet were born before the Flood. The sons of Ham were the fathers of the peoples of Kush (Nubia), Misraim (Egypt), Put (Libya) and Kenā'an (Phœnicia). Kush was the father of the peoples of Schaa, Khavilah, Sabhtā, Ra'māh and Sabhtēkā, all of whom seem to have been dwellers on the western and eastern shores of the Red Sea, and perhaps in northern Arabia and Somaliland. If this tradition be accepted it follows as a matter of course that the Abyssinians were never at any time pagans, and that they always worshipped the One God of Noah and his descendants. But not all the dwellers in Abyssinia were descendants of Noah, and there is every reason for believing that the non-Semitic peoples of Abyssinia worshipped other gods than the God of Noah, from the earliest to the latest times. The Egyptians, Nubians, Libyans and Canaanites worshipped many gods and goddesses, and in Abyssinia the worship of the God of Noah was probably confined to a limited number of families, and probably, at first, to a small part of the country. Another Abyssinian tradition gives us the name of the town or city wherein the descendants of Noah worshipped God, namely Aksum khir which the Greeks called Autoums, Autoum, \*Agovµis, and was at once the metropolis of the province of Tigray, and the capital of a kingdom of the same name. Aksūm lies on the parallel 14° north latitude and is about 130 miles west of its seaport which the Greeks called 'Adouty, or 'Adouts, or 'Adoute.

According to one tradition it was Menyelek I, the son of Solomon and the Queen of Sheba, who made Aksum the centre of the worship of the God of Noah, David, king of Israel, and Solomon, but another makes it occupy this position at a much earlier period. This latter tradition is reported by Littmann (op. cit., I. p. 38), who heard it from a native priest called Gabra Wahed, and had it written down in the dialect of Tigray. It states that "Ham begot Küsh, Küsh begot Aethiopis, after whom the country is called Aethiopia to this day. Aethiopis was buried in Aksūm, and his grave is known there to this day. It was said that a fire used to burn in it, and that if any donkey's excrement or any bit of stuff fell into it it was consumed. Aethiopis begot 'Aksūmāwī, 'Aksūmāwī begot Malakya 'Aksūm, and begot also Sūm, Nafās, Bagi'ō, Kūdūkī, 'Akhõrō, Fasheba. These six sons of 'Aksūmāwī became the fathers of Aksum. When they wished to divide their land, there came a man called May Bih, and as people say divided their land as an agent. Each of the six gave him two acres of land and he settled down with them." Thus Aksum derived its name from 'Aksumāwi, as the whole country took its name from Aethiopis a hitherto unknown ancestor of the Ethiopians, according to native tradition.

Nowhere in Abyssinian literature is it stated what form of religion was practised by the descendants of Kush in Africa, but one tradition says that a dragon or serpent called Wainaba ruled the country for four hundred years, and that the monster was slain by a man called 'Angabo, the predecessor and father of the Queen of Sheba on the throne of Abyssinia. This serpent lived in Tamben, a district to the south of Aksum, and when it became known that it was coming to Aksūm, 'Angabo promised the Aksūmites that he would kill the monster if they would agree to make him king. To this they assented, and 'Angabo made his plans for the killing of the serpent. He worked magic on the road by which it would come, and he hid a magical object in the form of an iron instrument, or weapon, under the surface of the road, presumably with the view of wounding the serpent. Wainaba set out on the road for Aksum, and as he proceeded on his way he shot out fire from his body on the right hand and on the left, and passing on between the flames he came to Aksum and died. He was buried in May Wayno where his grave is to be seen to this day. The legend does not say if the iron object buried in the ground wounded the scrpent and caused his death, but it may be assumed that it did. It will be remembered that a somewhat similar story was current among the ancient Egyptians about the Sun-god Rā and the goddess Isis. The latter wished to know the secret name whereby Rā lived, and as the god refused to impart it to her she determined to destroy him. She made a serpent in the form of a dart  $g \in [1, 1]$ , and having worked magic on it she threw it on the path over which Rā would pass. When the god came to the serpent it bit him and but for the incantations of Isis after he had, when about to expire, revealed his secret name to her, he would have perished. Modern African peoples like the Unyoro fix puff adders on the tracks of buffaloes, and when the buffaloes pass, the adders strike at them and kill them (Johnston, Uganda, vol. II. p. 584).

The tradition quoted above shows that the cult of the snake existed in Abyssinia before the reign of 'Angabo, which lasted 200 years, and that the working of magic was known and practised by the Aksumites. In other words many of the early Abyssinians were pagans, and in the south and south-western parts of their country many of them had either no religion of any kind, or paid adoration to trees, mountains, rivers, stones, animals, birds and reptiles. Such peoples as were negroes or were of negro origin believed in magic and witchcraft, and probably celebrated the terrible and often obscene rites which are common in some parts of the Sūdān at the present time. It is quite certain from the importance which is attached by ancient Abyssinian writers to the arrival of Menyelek I in Aksum with the Ark of the Covenant which he had stolen from Jerusalem, that it marked the establishment of a new era in the religious life of Abyssinia. In fact the king and his court and the principal Abyssinians of Aksum abandoned their native cults, and under the direction of the Levites who came with the Ark of the Covenant, they adopted the Religion of Israel. The mainspring of this great Reformation was Queen Mākědā, the Queen of Sheba or Sābā, who had visited Solomon in Jerusalem and had become by him the mother of Menyelek I. The Kebra Nagast makes it clear that up to the time of her intercourse with Solomon she had

worshipped the gods of her people, that is to say the gods of the Sabaeans. The history of the Sabaeans is difficult to follow, but their home was undoubtedly in Yaman, in the south of Arabia, and they seem to have been living there as early as B.C. 1100. Originally they were probably nomads, but at a later period some of their chiefs became rich and powerful kings, perhaps about B.C. 900. Their district lay on or near the great trade route from China and India, and they seem to have derived their wealth both from the profits made by their own merchant caravans, and the dues which they levied on the merchants who carried on their trade with the East, by the way of their country. The northern part of Arabia was at that time ruled by the kings of Ma'in, with whom the kings of Saba often came into conflict. The early rulers of Saba were priests, and bore the title of "mukarrib" (?) and not "king," The exact extent of their dominions, and the duration of their kingdom are not known. Their chronology is uncertain, for their monuments are dated by an era the beginning of which is unknown. On these points see Müller, Sabdische Denkmäler, Vienna, 1883; Denkinäler aus Arabien, Vienna, 1889; Denkindler aus Abessinien, Vienna, 1894; E. Glaser, Skizze, Berlin, 1890; Die Abessinier in Arabien, Munich, 1895; Weber, Studien sur sudarabischen Altertumskunde, 3 vols., Berlin, 1901-08. Among the gods of Saba were Shams, the Sun-god, 'Athtar=Ishtar (Ashtoreth, Aphrodite, Venus), Haubas, perhaps a form of the Moon-god, and Almakah or Almakuh; besides these certain star-gods were worshipped. The functions and attributes of Almakah are not known, but he seems to have been an early indigenous god, perhaps a god of generation, of Yaman; all that is known about him will be found in Nielsen, Der Sabaische Gott Ilmukah, Strassburg, 1910. The principal gods of the Yamanites were the sun and the moon, and it is probable that the cult of the naked goddess was widespread, even as it was in Syria and other parts of Western Asia.

The conversion of Māķēdā to the Religion of Israel must have had a marked effect on her people when she returned to her own country, but the queen's new religion did not become the official religion of Abyssinia until her son brought to Aksūm from Jerusalem the Ark of the Covenant, and introduced the worship of

ΒI

Yahweh and a government based on the laws laid down by Moses. Abyssinian tradition asserts positively that the kings who succeeded Menyelek I followed in his footsteps, but nothing is known of these kings and no historical evidence that supports this view is extant. It is certain that the power of Aksum declined in the 6th and 5th centuries B.C. and that some of the Ptolemies were masters both of the city and the country round about it. This being so it is doubtful if the religion of the Hebrews maintained its supremacy among the Abyssinians at that period. Outside Aksum the people generally clung to their old cults, and it seems as if some of the cults peculiar to Egypt had found adherents in Aksūm. Bruce relates in his Travels (vol. II. p. 55) that his friend the king of Abyssinia brought back to Gondar from Tigray the inscribed stele of which he gives drawings on plates VIII and IX. The stele was 14 inches long and 6 inches broad, and on each side of it are figures of Egyptian gods sculptured in relief, and hieroglyphic inscriptions. It belongs to the class of Egyptian antiquities which are commonly known as "Cippi of Horus," and was made in Egypt, where many such objects have been found. They were placed in houses and temples in order to protect those who were in them from the attacks of evil spirits and noxious animals and reptiles, and the hieroglyphic inscriptions cut upon them were believed to be spells of great power. The cippus of Horus was a talisman or amulet, and it appears for the first time in Egypt at the close of the rule of the XXVIth Dynasty, when superstition in its most exaggerated form was general. The finest known example is that which is commonly known as the Metternich Stele, because it was given to Prince Metternich by Muhammad 'Alī Pāshā; it was dug up in 1828 in a Franciscan monastery in Alexandria. Fortunately the name of the king in whose reign it was made is found upon it, viz. Nectanebus I, who reigned from B.C. 378 to B.C. 360. For drawings of this cippus and copies of the text and translations see Golénischeff, Metternichstele, Leipzig, 1877; and Budge, Egyptian Literature, London, 1912, p. 142 ff.

The finding of the cippus described by Bruce in Aksūm proves that there was intercourse between Egypt and that city early in the 4th century B.C., and that the superstitions and beliefs in magic and witchcraft of the Egyptians were known to the

Abyssinians at that time. It is probable that the kings of the XXVI Dynasty endeavoured to establish trade connections between Egypt and Abyssinia both by sea and by land, and a century or so later the influence of the Greeks in Tigray was very considerable. Thus, like Alexandria at a later time, Aksūm became a city of mixed cults, Hebraic, Egyptian and Greek, and certainly after it became the metropolis of Tigray and the greatest commercial centre in Africa in the 1st century A.D., its rulers or kings were pagans, and they worshipped the sun and moon, like their Y amanite ancestors. The Hebrew religion introduced by Māķēdā and her son had become submerged, at least that is what the known history of the period shows.

In the 4th century Christianity was introduced into Abyssinia, but how and by whom is not quite certain. According to Rufinus Tyrannius (born at Aquileia about 340, died 410) Mcropius, a Syrian merchant, set out in a ship for India intending to open up a business connection with the Indians. He took with him two young Christian kinsmen who were brothers called Frumentius and Aedesius, and as they were sailing down the Red Sea they landed at a certain place, probably to revictual the ship. The natives seized the merchant and his crew, but they spared the two brothers whom they took to the king, and he made Frumentius his chancellor, and Aedesius his cupbearer or butler. When the king died the queen entreated the brothers to remain with her until her son was grown up, and having seen how able and capable a man Frumentius was she begged him to assist her in ruling her kingdom. Whilst doing this he endeavoured to obtain for such Christians as came to the country with the European merchants facilities for trade, and permission to build prayerhouses, and was, it seems, successful. When the prince arrived at man's estate the two brothers returned to their own country, and Aedesius was made a presbyter of a church at Tyre. It was from him that Rufinus gained his information. There were, it seems, a considerable number of Christians in Abyssinia when Frumentius left it, for he went to Alexandria and asked Athanasius to send there a bishop to preach and teach the body of Christians who were without a leader or shepherd. Thereupon Athanasius consecrated him bishop of Aksum before A.D. 370, and he has been regarded

10-2

as the founder of the Church of Abyssinia. The translation of the Scriptures from Greek into Gĕ'ĕz is said to have been made by him.

We may assume that Meropius landed at Adulis, the seaport of Aksūm, which was then a flourishing commercial centre, and there is reason to believe that there were many Christian Greek merchants settled in the neighbourhood. There is sufficient proof that Frumentius was consecrated bishop of Aksum by Athanasius (see Guidi, La Chiesa Abissinia, Rome, 1922), and the Abyssinian writers call him "Abbā Salāmā, the revealer of the light." They also say that he brought the knowledge of Christ among their ancestors during the reign of two brothers called 'Abrehā and 'Asbehā, the sons of Sēnfa-Ar'ēd (I1), at a time when part of the population followed the Jewish Religion, and the other part worshipped the "Serpent." Abbā Salāmā worked miracles, and the people believed and received Christian baptism. The conversion of the Abyssinians took place (according to the Chronicle edited by Basset, Paris, 1882, p. 97) in the year 333 of the birth of Christ. Now by the use of the word "Serpent" we must not think that an actual reptile is referred to, but must understand that a part of the people adhered to the old pagan cults which their ancestors had followed in the days of the fabulous Serpent King, among them being the cult of the serpent. It is quite certain that Christianity was introduced into Abyssinia in the first half or so of the 4th century, but to say that the Abyssinians were converted to Christianity at that time is incorrect, as Guidi, our first authority on the subject, has pointed out<sup>1</sup>. The Agau or peoples in the south had kept their animistic cults, the Falashas had a kind of Juda'sm which was very

<sup>1</sup> Ora se si pone mente all' estensione dell' Abisinia, alle poche vie, alla rudimentale ammistrazione dello Stato, si ammetterà facilmente che introduzione del Cristianesimo non vuol punto due conversione di tutto o gran parte del paese alla religione cristiana; e se gli Agau—i quali non avevano nè potevano avere, semibai bari come erano, un libro sacro che ne fissasse in qualche modo le credenze—avrebbero potuto facilmente esser convertiti ad una ieligione superiore, nel nostro caso ciò non era punto facile, perchè siffatta religione superiore era professata dai Semiti loro eterni nemici, dai quali si son tenuti semple lontani...E se introduzione del Cristianesimo non vuol dire conveisione di tutto il paese, molto mene deve farci credere che i Vangeli fossero subito tradoti nell' antico etiopico o ge'ez; traduzione non necessaria per il nucleo primitivo di Cristiani che dovevano intendere il greco.



SAINT LUKE TILL EVANGELIST PAINTING THE PORTRAITS OF CHRIST AND THE VIRGIN MARY

different from the ordinary post-Biblical Judaïsm, and the Aksūmites worshipped Heaven, and Earth, and Sea(?), and a War-god called Maḥram. To convert and baptize all these in the space of a few years was clearly impossible.

Now, the narrative of Rufinus says that the first convert of Frumentius was the king of Aksum himself, but he does not, unfortunately, say who this king was, and it seems as if the Abyssinians themselves were uncertain about his name. Thanks to the new material which has been discovered and made available for study by Enno Littmann and Theodor von Lüpke in their invaluable Report on the German Expedition to Aksum in 1906, it seems to be certain that the king over whom Frumentius obtained such great influence was 'Ezānā 245: (Aeiζavas or Aiζavas) the son of 'Ella-'Amīdā, a native of Halēn. This king who calls himself sometimes the son of the War-god Mahram mh29: and sometimes the son of the War-god Ares, was a mighty king and his kingdom comprised Himyar, Raidān, Ethiopia, Saba', Salhēn, Şiyāmō, Begā, Kāsū (Kūsh). He was undoubtedly one of the greatest kings of Aksūm, and in the early years of his reign he was a pagan. In one inscription (Littmann, No. 10) he says plainly that he commits himself to the care of 'Astar (the Moon-god), and Beher, the country, and Medr (the Earth-god), and on his earlier coins he gives a crescent and a circle Q, symbols of the Sabaean cults of the sun and the moon. But in the later years of his reign we find something very different. In his great inscription (Littmann, No. 11) instead of his own name and titles forming the opening words he begins "By the might of the Lord of Heaven እግዘአ፡ሰማይ፡ Who in heaven and upon earth is mightier than everything which exists," and his name and titles follow. In line s he speaks of the "Lord of Heaven, Who hath made me lord, Who to all etcrnity reigns the Perfect One." In line 7 he says, "In (or by) the might of the Lord of All I made war on Noba," and in line 33 he says that his soldiers conquered and returned in safety "by the might of the Lord of the Land" (or Country). Now "Lord of the Country," 'Egzi' Beher, A71LA: 1. the title by which the name Yahweh is frequently rendered in the Ethiopic translation of the Bible, and it is never applied to any heathen god; it interchanges with 'Amlāk h? Ani, both being equivalent to Yahweh and  $\delta \kappa \delta \rho \iota \delta r$ . And on the coins which 'Ēzānā had struck during the later years of his reign evidence of the change which took place in his religious views is apparent. The same legend II  $\zeta a \nu a \varsigma$  $\beta a \sigma \iota \lambda \epsilon \delta \varsigma$  'A  $\xi \omega \mu \iota \tau \delta \nu$  Bi  $\sigma \iota$  A  $\lambda \epsilon \nu \epsilon$  occurs on the earlier and later coins, but on the later instead of the crescent and circle  $\bigcirc$ , we find the Greek or Maltese Cross  $\mathcal{H}$ . There is no possibility of mistaking what the change of symbols means; when the later coins were struck 'Ēzānā had, officially at least, renounced paganism and adopted Christianity. Though he was the lord and master of hundreds of thousands of fierce warriors he could not compel all his subjects to cast aside the cults in which they had been born and bred, but he could make his court and his officials and the upper class of Aksūm accept the new religion, and there is pretty strong evidence that he did.

Some who have studied the two groups of inscriptions of 'Ezānā have thought that 'Ezānā the pagan and 'Ezāna the Christian were two distinct kings, but this view is against the evidence, for the contents of the two groups of inscriptions show that they were one and the same king: 'Ezānā is called the "son of 'Ella-'Amīdā" in both groups, and he had a brother called Shai'azānā; it is impossible to believe that there were two 'Ezānās, one a pagan and the other a Christian, each being the son of 'Ella-'Amīdā and each having a brother called Shai'azānā, in Greek Zaïačava. It may be argued that the Greek cross on the coins of 'Ezānā proves nothing, for the cross was known to many eastern peoples, including the Assyrians, for we see the R on the breast of Ashumaşir-pal on his sculptured stele in the British Museum (No. 847). The 'Ezānā whom Frumentius converted, and who had a brother called Shai'azānā, was certainly a pagan, but the two brothers to whom the Emperor Constantius wrote in 356, and whom he calls Algavas and  $\Sigma_{a}$  avas the  $\dot{a}\delta\epsilon\lambda\phi o\lambda$   $\tau_{i\mu i}\dot{\omega}\tau a\tau oi$ , were certainly Christians. Constantius wrote urging them to replace Frumentius by one Theophilus, an Arian, and pointing out to them that the canonicity of his appointment was very doubtful. And he was afraid lest Athanasius should go to Aksum and corrupt the people with his accursed doctrines. For the text of the letter of Constantius see J. H. Newman, Athanasius, Historical Tracts, pp. 182, 183. Putting all these facts together it seems that



IIII LORD (HRI5) THOM BRIT MIS MS ORIFNT NO 620, FOT 101

the only possible conclusion we can arrive at is that 'Ezana was the first Abyssinian king to make Christianity the official religion of his country, and to allow Christian merchants to trade unhampered, and to build houses of prayer or churches in it.

Now Abyssinian tradition as given in the native Chronicles and King Lists teaches that Christianity came into Abyssinia in the time of 'Abrehā AACY: and 'Asbehā ARAY: the sons of Sēnfa-Ar'ed II, and that the man who brought it was Abba Salama, who was no other than Frumentius. Abbā Salāmā worked miracles and the people believed in him and allowed themselves to be baptized by him. But we have seen above that 'Ezānā was the first Christian king of the country and Shai'azānā his brother was the first Christian prince. Now 'Abrehā and 'Asbehā cannot represent 'Ezānā and Shai'azānā, and the two statements can only be reconciled by assuming either that 'Ezānā and his brother took new names when they became Christians, or that 'Abrehā and 'Asbehā lived earlier or later than 'Ezāna and his brother. Basset (Études, p. 220) explains the difficulty by saying that when Frumentius first went to Abyssinia 'Ella-'Alada AA: AAS: was king, and that when he returned, having been consecrated bishop of Aksūm by Athanasius, he found 'Abrehā and Asbehā in power, and became the first Patriarch of the Abyssinian Church with the title of Abbā Salāmā. 'Ezānā in his inscriptions calls himself the son of 'Ella-'Amīdā, and it is possible that this name has been corrupted into 'Ella-'Alada; if this be so 'Abreha and 'Asbeha may be corruptions of 'Ezānā and Shai'azānā.

Returning to the narrative of Rufinus it must be noted that the king of Abyssinia who summoned Frumentius to his court employed him not as a teacher of religion but as a keeper of his archives. Frumentius was the son or nephew of Meropius, and he and his brother Aedesius had, no doubt, enjoyed a liberal education, and had been in the habit of mixing with cultured men of affairs. From both the king would learn a great deal about the doings in the world outside Abyssinia, especially about the newly founded city of Constantinople, and the adoption of Christianity as the official religion by Constantine. The king would know that Christianity had taken deep root in Egypt, that the persecutions by the Roman governors, and the burnings and torturing carried

out by them had failed to stop its growth. And his converse with Frumentius would convince him that by adopting Christianity, and protecting Christian merchants, he would not only find favour with the Byzantine emperors, but assist the development of his country and native trade and commerce in the Red Sea generally. Though his raids were successful and made him a rich man, they added in no way to the general wealth of his country; on the other hand levies and taxes on rich caravans were very substantial benefits. The adoption of Christianity by 'Ēzānā was almost the inevitable result of its adoption by Constantine, but the influence of Frumentius hastened the king's decision.

The Church over which Frumentius presided when he returned to Abyssinia as bishop of Aksūm was vcry small, and it remained so for a century or more. It is quite a mistake to think that the Scriptures were translated into Gĕ'ĕz or Ethiopic by him for he had neither the means nor the helpers to carry out such a great and important task. In the second half of the 5th and in the 6th century a large number of monks found their way into Abyssinia, and they founded monasteries in many parts of Tigray. Among these were the famous "Nine Saints" who came from Egypt and Rome in, as the Chroniclers say, the reign of Al-Amēdā, and whose names were:

Abbā Alēf hor founder of the monastery of Behzā.

Abbā Şehma X h?: of Sedenyā.

- Abbā Aragāwī **h**<sup>2</sup>,**2**,<sup>2</sup> with the title of Za-Mikāēl, founder of Dabra Dāmo in Tigray.
- Abbā Afșē **hf%** founder of the monastery of Yahā, near Adwa.
- Abbā Garīmā 7671 founder of the monastery of Madara.
- Abbā Panțalēwon \*7m697:
- Abbā Liķānos A. # ? 11. of Dabra Kuanāsel.
- Abbā Gubā 7-9: of Madara.
- Abbā Yem'ātā **£797**: founder of a monastery at Gar'alta.

Each of these great ascetics is said to have built a monastery in the north of Abyssinia, and to have gathered about him a company of monks; one or two of the Nine Saints is said to have received the gift of working miracles. Guidi has shown (*Chiesa Abissinia*, p. 6) that though they came from Rūm, *i.e.* Constantinople, they were of Syrian origin, and it is to them that we must attribute the

Gë'ez translation of the Bible, and to the introduction of certain important Syriac words in the Ge'ez language, e.g. Haymanot 'Õrīt h61' in Syriac 14.10 Urāytā, the Law of Moses, the Torāh, i.e. the Pentateuch. The first Books chosen for translation were the Four Gospels, and the text from which they translated was of western Syrian origin and not that which was in use in Alexandria. And it seems that the Nine Saints and those who accompanied or followed them immediately, were Monophysites. At the Council of Ephesus in 431 the doctrines of Nestorius were rejected, and his followers fled and took refuge in the East, some of them taking asylum in India, China, and other remote countries. And in like manner the Monophysites who refused to accept the rulings of the Council of Chalcedon in 451, fled to the south, to Egypt, and thence to Nubia, and the regions of the Blue Nile and probably to some parts of Abyssinia. The doctrine of Eutyches which was enunciated at that Council was an abomination to them, and they retreated to regions where they could cultivate their own peculiar form of monophysitism.

During the 6th century, and most of the 7th the Abyssinian Church continued to prosper, and the monastic rule, which seems to have been based on that of Pachomius of Egypt, became highly developed. The ascetic literature written by the monks of Egypt was studied in the monasteries, and it is probable that portions of the "Paradise" of Palladius, or the "Garden of the Fathers," were translated into Ge'ez. In spite of all this the greater number of the people, especially those to the south of Tigray and in the southwest, were pagans. The conquests of the Arabs gave new life to the pagan cults, and as their power increased that of Aksum declined, and Christianity fell into disrepute. There was no recognized head to the Church, and those who professed the Christian religion mingled so many pagan practices and superstitions with their observances of its teachings that its essentials were forgotten and its characteristics lost. Under the influence of the all-conquering Arabs the cult of Judaïsm increased, and many people abandoned the Christian religion and all that it inculcated. Matters went from bad to worse, until in the first half of the 10th century Juditta, queen of Samēn, who is also known as Esther, and "Saat," *i.e.* "Flame of Fire," seized the kingdom of Aksūm, massacred all the royal princes who were shut up in the fortress of Damo and made herself queen of Abyssinia. During her reign of 40 years she destroyed Aksūm and every trace of Christianity in it. Strange to say her successors, who came from Lāstā, and were kinsfolk of hers, were Christians, but their Christianity was of a very different kind from that of the early Aksūmite Christians. Thus the line of kings who traced their descent from Solomon and the Queen of Sheba was interrupted, and was not restored until about 300 years later, *i.e.* 1270.

In the second half of the 13th century a number of Coptic monks from Egypt came to Abyssinia, and having profited by the reform of the Coptic Church in Alexandria, they devoted themselves under the kings of the Solomonic line to the restoration of the decayed Church of Abyssinia. They brought with them Service Books, Books of Miracles of the Virgin Mary, the Canons of the Apostles, both in Arabic and Coptic, and from these made translations into Gë'čz. And they translated the Books of the New Testament, and multiplied copies of them, and compiled books of ritual, which seem to have been wanting in the Abyssinian Church. The literary activity in the monasteries in the 13th and 14th centuries was great, but the monks found leisure to discuss abstruse theological problems, and out of these discussions heresies sometimes arose. Guidi (Chiesa Abissinia, p. 8) has enumerated some of them. Some denied the existence of Three Persons in the Trinity, others argued that man was not made in the image of God because God had no form, and others regarded the cult of the Virgin and the Cross as blasphemous. And many pagan practices were resuscitated by certain companies of monks, whilst others, especially monks of Kushite origin, refused to relinquish the superstitions that they had held from their youth up. Most serious of all the heresies was that which was introduced by monks from Syria and Egypt, who taught that the body of Jesus Christ was not of the same nature as ours. For a time they made many converts, but at a Council presided over by the King Yemharana Krestös they were condemned, and were driven out of the places where they lived and hotly persecuted. Apart from such troubles the Abyssinian Church,



1111 II MPIAIION OI CHRISI IN [H1 PISLRJ IIIL DLVIL APPIARS 10 IIIM IN IIII IORM OL AN IIDFRLY IFARDID MAN, AND IS OLITRING A SIONI LO OUR IORD DI HIND HIM SIANDS JHE SPIRIJ OF SALAN IN LHI IORM OL A MAN WITH WINGS, HORNS, TAIL AND CLAWS INSIJAD OF FF1 INOVENUL MUS MS CHIST SU 270 101 11



as a whole, prospered for nearly a century, and the monks were so closely occupied with their work of translating Arabic texts, both sacred and profane, into Gĕĕz, and in editing and copying coclesiastical writings generally, that they failed to read the signs of the times in the countries round about them.

Almost before they realized what troubles were before them Muhammad Giān, i.c. "Muhammad the Left-handed," invaded Abyssinia with hordes of Arabs (whom the early writers, e.g. Bruce, call "Moors") and began a long series of wars against the governors of provinces and towns, in which the Abyssinians generally suffered defeat. The churches were destroyed and burnt, all Christian books were defiled and burnt, and the monks and clergy slain offhand. Many Abyssinians, like the Nubian Christians of the Dongola kingdom and the Island of Meroe, apostatized and embraced Islam, but the Arabs were not satisfied and they continued to lay waste even the districts which they had conquered. Seeing that the total ruin of the country was imminent, the Abyssinians (i.e. the Queen Helena, the queen mother) entered into negotiations with the king of Portugal, who sent a body of Portuguese troops to assist them, and they were sufficiently grateful to wish to embrace the catholicism of Portugal, and to enter into friendship with the Pope. Lebna Dengel (1508-1540) sent a letter of submission to the Pope by the hands of Sagā za-Ab, who was accompanied by Peter de Covilham, the explorer of King John II of Portugal, and Claudius (1540-1559) sent a similar letter. In the reign of the latter the Jesuit Mission of 1546 arrived in Abyssinia, but they were not welcomed with enthusiasm, for Claudius and his followers were greatly attached to the doctrines and dogmas of the Church of Alexandria, which had become the centre of ultra-monophysitism. Claudius himself wrote pamphlets against the teaching of the Jesuits, and as Guidi points out (op. cit., p. 9) aided and abetted the writing and copying of polemical treatises against the Catholics, e.g. the Sawana Nafs or "Asylum of the soul," the Fekkārē Malakot or "Expositions of the Divinity," and the Haymanot Abau or "Faith of the Fathers." Through the agency of P. Pietro Paez, the King Susneos (Sissinius, 1607-1632) severed his connection with the Church of Alexandria, and in 1626 formally embraced Catholicism. This displeased the native

governing class and the priests so greatly that they by one means or another succeeded in making him abdicate in favour of his son  $F\bar{a}s\bar{s}$ ladas, who promptly restored the old connection between the Abyssinians and the Church of Alexandria. A violent persecution of the Jesuits then broke out, and they were hounded out of their monasteries and treated with the greatest cruelty and barbarity during the reigns of Fasīladas and his successor John.

The danger of the invasion of the country by forcigners being overpast, and the Jesuits having been expelled, the monks again had leisure to continue their work on their religious literature, and to debate on the various theological speculations of both native and European origin. The great controversy about "Unction" and "Union" which was debated throughout all Abyssinia, divided the country in many parts into two great parties, viz. the followers of Takla Hāymānōt, and the followers of Eustathius. A clear exposition of the points under dispute will be found in Guidi, *Chiesa Abissinia*, p. 10 ff.

The Abyssinians regard the Bible as the first authority on questions of faith. Their canonical Books are those of the Canon of the Catholic Church and the orthodox Greek Church, and they include with these the Apocrypha, Tobit, Judith, Ecclesiasticus, etc., and the Book of Enoch, the Book of Jubilees, or "Kūfālē," the Pastor of Hermes, etc.; but they have not the Books of the Maccabees. They acknowledge the authority of the Councils of Nicaea (325), Constantinople (381) and Ephesus (431), but reject the rulings of the Council of Chalcedon (451). The Belief of the Abyssinians may be thus summarized: God is One and Triune, in three equal and separate Persons. The Holy Ghost proceeds from the Father only. The Word was made man for the redemption of the world. In the Incarnation, the human Nature was absorbed in the Divine, or disappeared, as some say, but others think that the human Nature was united to the Divine Nature in such a way that there remains only One Nature. The Virgin Mary is to be called the "Mother of God," and not the "Mother of Christ" as the Nestorians declare. She has a special cult, and the great King Zar'a Ya'kob ordered that there should be in every church an altar dedicated to her.

The Abyssinians have inherited many of the beliefs of the old



- I JOHN HILL LAPITST WHO HOLDS & CLOSS HEADED STATE WITH A STREAMER EAPTICING OUR LORD
- 2 OUR LORD SLANDING IN LILL JORDAN
- FIRE HOLY CHOSE DESCENDING IN A CLOUD OF CLOKY
- I OUR LORD COING UP LRON THE JOKDAN

IT MEBLIE MUS MS. LIENE NO \$10 LCL 1 V



TOSEPHENE APINA PHEN AND MICADEMINE ENDING TOWN

.

Churches of the Syrians and Copts. They believe that God created every person and thing, both the visible and invisible, out of nothing. They have several orders of angels, Archangels, Thrones, Dominions, Principalitics, Powers, etc., and their belief in guardian angels resembles somewhat that of the ancient Egyptians. Souls they think are transmitted into children from their begetters together with the body. The Sacraments are six in number. There are two kinds of baptism, viz. that effected by triple immersion, and that which commemorates the baptism of Christ in the Jordan. The sacramental bread is fermented and is in the form of small cakes stamped with a small cross. The priest breaks off the piece with the cross on it, dips it in wine and administers it to the suppliant. There is no stated time for making confession, but all the dying confess themselves to the priest; under the rule of the Jesuits no one made a confession before he was 25 years of age. Orders of the priesthood are conferred by the Metropolitan. Owing to the difficulty in obtaining the holy oil, the chrism has to all intents and purposes been given up. Marriages are celebrated in the presence of a priest, who recites the Lord's Prayer and blesses the couple and administers to them the Sacrament. The Abyssinians have practised circumcision from time immemorial, like the ancient Egyptians, and though it is regarded as a duty it has no religious significance.

The souls of the blessed do not on leaving their bodies go direct to the Paradise of God, but they abide in a place of peace and rest, where they await the general resurrection and the Last Judgment. The souls of the wicked have no abiding place in which to await the Last Judgment, but wander hither and thither distractedly. After the Last Judgment the souls of the blessed enter the Kingdom of God, and those of the wicked go to the place provided for them in hell. The belief in Purgatory is unknown, although prayers for the dead are in frequent use. The original forms of the Rituals for the Dead were translated from Coptic and Arabic in the 13th or 14th century, but the forms actually in use are not much older than the 17th century. At the canonical Hours the priest recites prayers and psalms, and the chanting of the liturgy is accompanied by the rattling of sistra, and the beating of time with the feet; after each section of the Psalms the chanter improvises verselets called  $ken\bar{e}$   $\frac{1}{2}$ : Many different forms of the anaphora of the sacramental service are known, and in some of them the prayer of consecration is somewhat different from that in use in the Catholic Church. Usually the consecration is followed by the prayer for the outpouring of the Holy Spirit.

Fasts are many and are strictly observed, but no man fasts on Sundays and Sabbaths, and during the 50 days from Easter to Pentecost. The Abyssinians fast on the Wednesday and Friday of each week, and during the 40 days of Lent until the Sabbath of the Passion, which is preceded by the Fast of Heraclius and is followed by the great Fast of Holy Week, which extends from the Sabbath of the Passion to Easter. They observe also the Ninevah Fast (3 days in February), the Advent Fast (40 days), the Fast of the Apostles (15 days), which ends with the Festival of Saint Peter and Saint Paul, the Fast of the Assumption (15 days) in the first half of August, the Fast of Kueskuām (40 days) in October and November, and the vigils of Christmas and the Rpiphany. In some Fasts a man fasts the whole day, in others only up to about 3 p.m. Festivals. The festivals of our Lord are: 1, His Incarnation; 2. Ilis Passion; 3. His Resurrection; 4. Bala Tomās; 5. His Ascension; 6. The Day of the Paraclete; 7. His Transfiguration; 8. IIis Birth; 9. His Baptism (Guidi, Vocabolario, cols. 362, 363). The festivals of the Virgin Mary are: 1. Her Assumption; 2. Her Nativity; 3. Her Death; 4. Her appearance in Egypt (Dabra Metmāk); 5. Dabra Kueskuām; 6. Her Conception; 7. Sēdanā; 8. Her entry into the Temple; 9. The devotion of Daksyos, a supposed Patriarch of Alexandria; 10. Her Covenant of Mercy; 11. The springing up of water caused by the Child; 12. The building of her Church; 13. The consecration of the same (Guidi, Vocabolario, col. 867). There are also many festivals celebrated in honour of the angels, and the saints whose lives are recorded in the Ethiopic Synaxarium or "Book of Saints." A list of the saints included in this work will be found in Ludolf's Historia, Commentary, p. 389.

The head of the Abyssinian Church is the Metropolitan, or Abūn, who is ordained by the Coptic Patriarch in Cairo. He is chosen from among the monks of one of the Coptic monasteries



MICHARL HIF ARCHARCHARL HI "ANGET OF THE FACE, HOLDING HIS DRAWN SWORD AND A CROSS FROM THE AGET OF MAGICAL TRAFES IN THE TOSSESSION OF THE AUTHOR

1

.

in Egypt, and must not be an Abyssinian, according to a canon of the Council of Nicaea, which though regarded as genuine, is apocryphal. On the death of the Metropolitan a Mission is sent to Cairo to beseech the Coptic Patriarch to appoint a new Metropolitan, and owing to the great distance of the capital of Abyssinia from Egypt, and the length of time spent in making the journey to and from Cairo, the Church of Abyssinia has frequently been without a head for a couple of years and more. The second greatest ecclesiastical dignitary is the Etchage hall: i.e. the chief of the monks of Dabra Lībānos, who has lived at Gondar for the last two centuries. Other important ecclestiastics are, or were, the Kes Ate the king's private chaplain and confessor, and the 'Akabe Sa'at ? Ph: 19th: who no longer holds priestly office. The monks whose rule is held to be based on the rules of Anthony the Great, and Pachomius of Egypt, make three professions before they are admitted to the full status of monk. After the first profession the archimandrite places on the novice a girdle **<b>Pfi**: kenāt; after the second he gives him the cap **4-11**: kob or biretta; and after the third he gives him the 'askemā አስኬማ፡ (Gr.  $\sigma_{\chi \hat{\eta} \mu a}$ ). The last is a sort of scapular consisting of two parts, one of which falls on the breast and the other on the back, and to each of these a large cross made of leather is attached ; other ten smaller crosses are added.

Churches in Abyssinia have, and always have had, two shapes, viz. the round and the rectangular. The 10und church is the successor of the round hut in which the pagan Abyssinians kept their god or the sacred symbol of their cult. The ancient Egyptian "god-houses" were circular in form as we see from the representations of the shrine of the god Menu. Round churches have four doorways, each facing one of the cardinal points of the compass. The most famous round churches in Abyssinia are those of Madhānē 'Ālam, *i.e.* the "Saviour of the World," in Adua, and that of Endā Sellāsē, *i.e.* the "Abode of the Trinity," also in Adua. The most perfect specimen of the round church now existing is that of the Saviour of the World, which is well described by Mr T. Bent (*Sacred City*, p. 128 f.); it was built by the Abūna Cyril, it is thought, under the influence of Persian architects. The church is 50 feet in diameter, and is divided into three parts, as indeed are

all churches 1. The kenë mākhlēt  $\mathbf{P}_{2}:\mathbf{P}_{1}\mathbf{A}_{1}\mathbf{T}_{1}$  or choir. 2. The Keddest  $\mathbf{P}_{2}\cdot\mathbf{n}\mathbf{T}_{2}$ : or place where the congregation receive the sacrament. 3. The makdas  $\mathbf{m}\mathbf{P}_{2}\mathbf{n}\mathbf{T}_{2}$ : or sanctum where stands the altar or place of the tābēt  $\mathbf{m}\mathbf{P}\mathbf{n}\mathbf{L}_{2}:\mathbf{P}\mathbf{n}\mathbf{T}_{2}$ : where the priests and the king receive the sacrament. The church stands on a raised platform with a sunk fence around it, and it has a thatched roof supported by stout columns. The woodwork of the porch is fine, and the blocks of wood are decorated with an elaborate Byzantine pattern. The drums and musical instruments were in the courtyard when Bent was there. The walls were decorated with many pictures; one of these is now in the British Museum. It is painted on a piece of silk canvas 7 feet long and 5 feet 8 inches wide. On it are depicted the Crucifixion, Christ being lowered into hell by a rope and Adam and Eve receiving His Body, and the skull of Adam which Shem and Melchizedek are said to have buried in Golgotha.


One of the oldest churches now remaining is that found in the massive building (fortress?) at Yeha, or Yaha, about 40 miles from Adua It was at Yaha that the A1k of the Covenant which Menyelek I stole from Jerusalem rested for 40 years before it was carried into Aksūm, where according to Abyssinian tradition it now is. The church is iectangular and is about 61 feet long and 50 feet wide, it was probably about 50 feet in height. There is no trace of a window. On the west side was a doorway, and before it was a vestibule. In front of the vestibule stood two rough mono-liths, and at the base of one was an altar. Outside the fortness is the modern church which was built out of the ruins of the older one.

The principal modern church in Abyssinia is that of St George, which has recently been built at Addis Ababa. It is octagonal in shape, is built of stone, and has a large central dome; see Rey, Unconquered Abyssinia, p. 132, and for a photograph of it see De Castro, op. at., plate XLV.

The first church built in Abyssinia is said to have been that of St Mary of Syon in Aksūm. Tradition says that it was built by Queen Candace after her conversion to Christianity by her eunuch, who had met St Philip and been baptized by him, and the Abyssinians say that they were, in consequence, the first Christians in the world. The eunuch was Candace's steward, and he lived in Gāza, a district which Solomon had given to



LIDI COPTIC CHURCH AT NDUN THOSETHE DENVISE BY A RALLAN ( MASSIND TALLS 1992)



IHL CHUKCH OL YKSÖM IL WYS BUILL LY PORLUGUISI ARCHILICTS AND SIANDS ON IHI SHE OL IHT OLD CHURCH WHICH WAS DESIROYLD BY MUHAVIMAD GRAN IHI SIZE AND CHARACITR OF THE LOWERMOST FOUN DATION STONFS SUGGLSI HALL IHC LIRST (HURCH WAS BUILL ON 1HI RUINS OL A VERY ANCILNI SUN IEMPLE IT HAS A BELL LOWER SUR NOUNIED BY A CROSS AND A FLAT ROOF THE ABOVE REPRODUCTION SHOWS LIFT CONDITION OF THE CHURCH WHEN FORD VALENTRA VISITED IT IN THE EARLY YEARS OF THE XISTA CENTURY

Menyelek II, where he was the queen's treasurer and agent. The foundation stone of the church was sent to the gueen by the apostles from Jerusalem. Alvarez says (Lord Stanley's Narrative, London, 1881, p. 81 ff.) that "it has five naves of a good width and of a great length, vaulted above, and all the vaults covered up, the ceiling and sides all painted. Below, the floor of the church is well worked with handsome cut stones. It has seven chapels, all with their backs to the east, and their altars well placed." It has a low choir, and the heads of the singers touch the vaulted roof. The large courtyard is paved, is uncovered, and is surrounded by a very high wall. The church has two enclosures, in the outer of which live two rectors of the church and canons and friars. Alvarez saw the ruins of the building in which the king's lions were kept, and before this great enclosure was "Pharaoh's fig-tree," which Mansfield Parkyns, who lived in Abyssinia for three years (1843-1846), describes as a sycamore, and says that the largest caravan could encamp under the shade cast by its widespreading branches. At each end of the court where the tree stood was a platform with 12 stone seats, that were said to have been made for Prester John's judges. Behind the church is a "handsome tank of masonry," and on it are chairs similar to those in the court before the enclosure.

Among other famous churches may be specially mentioned those of Tadbāba Māryām in Shoa, Atronsa Māryām in Amharā, Martula Māryām in Goggiam, the churches of Ķueskuām, Nārgā and others built by Īyāsū II, the Church of the Nativity, and the Church of Takla Hāymānōt in Gondar. A list of the other churches in Gondar will be found in Guidi's *Vocabolario*, col. 758. The famous rock-hewn churches which were either made or finished by King Lālībalā at Lāstā are described in another section of this book.

The altar is usually covered with silk or brocade, or elaborately worked cloth, and on this, standing on a rectangular slab of wood or stone, rests the tabot  $\mathcal{P}^{\mathbf{n}\cdot\mathbf{r}\cdot\mathbf{r}}$ , *i.e.* the wooden coffer which represents the Ark of the Covenant of the Hebrews, and the slab. This slab of wood is the holiest and most important object in the church, and some think that it is the modern equivalent of the altar-stone which the early Christians of Egypt inserted in their

ΒI

altars. The Deity was supposed to be present in the stone, and the bread and wine were placed upon it; where there was no slab of stone the Eucharist could not be celebrated, and the same is the case to-day in Abyssinia. In ancient Egypt the Benu-stone was believed to be the dwelling place of the Sun-spirit or Sun-god, and it is possible that a reminiscence of the cult of the stone, or the stone worship, of their pagan ancestors was preserved unconsciously by the Egyptians when they adopted Christianity. The tabot is now usually made of wood on which is cut a cross, more or less highly ornamented, enclosed in a rectangle; above it is carved Alpha and below it Omega. Above one corner of the rectangle is a small square with a floral design, and the whole is enclosed within a double ornamented border. Names of saints, e.g. Märyäm and Michael, are often added, and sometimes the name of the donor of the tabot; representative specimens are to be seen in the British Museum.

The sacramental vessels, the chalice TT: the paten XUA: the pyx **f'init' ff!**, are usually made of silver, but occasionally of gold. Incense barn is burnt in a bronze or copper censer TS: and holy water fmnA: hp: is sprinkled with a kind of brush mcm. and the rosary mp. mcg. is used by many people. The officiating priest wears the long white garment common to the country, with a red stripe on it, and a white turbanlike cap. He often holds in his hand a staff several fect long on which to lean man ?: for there are no seats in the churches either for the clergy or the laity. The musicians heat drums, and clash small cymbals together, and the priest assists them by shaking a bronze instrument called **RFRA**: in which series of circular metal disks are strung on fixed wires. The instrument has been borrowed by the Abyssinians from the Copts who in turn borrowed it from the ancient Egyptians, whose priests and priestesses rattled the sistrum \$ during the singing of hymns to the gods.

The Abyssinians have not admitted statues of saints or figures of our Lord into their churches, though painted pictures of the Patriarchs and of members of the Holy Family are found everywhere. Though the crucifix is rejected the cross is regarded

as a holy symbol, and miraculous powers are often attributed to it. In every church there is a cross in the sanctuary, and a cross is found on the top of the dome of every church. Large brass crosses, the sides of which are engraved with Scriptural scenes, are carried before processions, and episcopal crosses are regarded with great veneration. In many churches the shell of an ostrich egg is seen suspended from the roof, and shells of ostrich eggs are often seen attached to the points of the cross which surmounts the dome. The ancient Egyptians believed that one of the first acts of the Creator was to fashion the cosmic egg out of which came the Sun-god and this world and all that is in it. Whether the peoples of Western Asia borrowed the idea of hanging the shells of ostrich eggs in their sanctuaries from the Egyptians, or the Egyptians took the idea of the cosmic egg from some Asiatic people is a moot point. But as the shell of an ostrich egg with traces of linear decoration, now in the British Museum (No. 36377), was found among the objects in a predynastic grave it seems as if the Egyptians of the predynastic period also had some idea of the cosmic egg. I have seen shells of ostrich eggs suspended in churches and mosques in Egypt, Syria, Assyria and Babylonia, and they were always regarded as semi-sacred objects. The use of the shell of the ostrich egg in churches was probably borrowed by the Abyssinians from the Copts. A discussion on the ostrich egg in the Egyptian religion by E. Lefébure will be found in Revue de l'histoire des Religions, Paris, 1887, tome XVI. pp. 16-25. Parts of the shells of ostrich eggs were used by the Babylonians as medicine (Meissner, Babylonien, p. 309).

In recent times European bells have been introduced into Abyssinia, but the native bell is a short, thick plank of wood, or slab of stone, which is suspended from a pole and is struck by a stone or a piece of hard wood. Such bells were common in the monasteries in Egypt and Syria and Mesopotamia, and they were probably introduced into Abyssinia by the Coptic monks who went there in the 13th century.

Music written with notes is unknown in Abyssinia, but it seems fairly certain that many tunes, both sacred and profane, and the manner in which they are to be sung, have come down from ancient times. The church recognizes five great collections of hymns, viz. I. The DEGGWA **R**<sup>2</sup> or hymn-book for the whole year. 2. The

ME'RAF **FOLG**: a collection of hymns for festivals. 3. The MAWAS'AT **mpp bit** or anthems for the whole year. 4. The EGZIABEHER NAGS Anl. A. A. C. Jun or hymns for the Saints' Days of the whole year. 5. The GUBA'E MALKE' 7-9%: mALKE' a book of general hymns. In the manuscripts of these works in the British Museum (e.g. Add. 16195, Oriental 584) directions are given concerning the mode in which each hymn or anthem is to be sung, and over each line there are written very small letters of the Gĕĕz alphabet which indicate the tone, the pause, the accent, etc. In some MSS, special directions are given as to the singing of Hallelujahs in connection with certain hymns; thus the Hallelujah to one hymn is to be sung in the mode Ge'ez **7011**: the Hallelujah to another in the mode 'Arārāy huup' and the Hallelujah to another in the mode Ezel otta:. The voice of the cantor, Dabtarā **gart**. is naturally rough and harsh, and his singing has been often described as ill-pleasing. The singing of the congregation is accompanied by pipes 0311,4.2; a harp mh34:, cymbals, sistra and drums. Men and women alike clap their hands, stamp on the ground with their feet rhythmically, and make their bodies sway about; and on great festivals they dance and leap into the air, and sing throughout the night until the day breaks. Dancing is regarded as an act of worship, and children are made to learn dancing from their earliest years.

#### THE ROCK-HEWN CHURCHES OF LÂLIBALĂ II (OR III?) IN THE COUNTRY OF AKSŨM

From first to last, from the days of Frumentius to the present time, the churches that have been built in Abyssinia may be reckoned by hundreds if not thousands, but nearly all of them have been destroyed during the wars which the chiefs of the country waged against each other, or by the Arabs led by Grāfi, the "Lefthanded." Remains of the churches, etc. built by Father Pedro Paez are to be seen at Aksūm and Gondar, but of ancient purcly native architecture there is nothing to be seen anywhere. In spite of this Abyssinia contains the most remarkable churches in the world, and these are the group of rock-hewn churches at Lālībalā in Lāstā, which certainly deserve to be reckoned with the Seven Wonders of the world. All who have seen them marvel, not at their beauty, but at

ł

the mind of the man who conceived their design, and the colossal labour which was expended in their making. The site chosen by the architect-whose name, alas, is unknown-is the nearly flat side of a spur of a mighty mountain composed of solid rock. In this flat side, or plateau, huge trenches with perpendicular sides have been sunk in the rock to a depth of 40 feet, and in some places even more. Some of these trenches cut through each other at right angles, leaving mighty rectangular blocks of living rock, with perpendicular sides, standing without any attachment to the mountain. These blocks have been hollowed out, pillars and windows have been cut, aisles have been made, and the result is that each block has become a church. The rock-hewn temples of Rameses II at Kalābshah and Abu Simbel cannot be compared with the churches at Lālībalā, because no attempt was made to alter the shape of the hills of sandstone out of which the temples wcre hewn, and to make the temples resemble independent buildings.

The first to describe the temples at Lalibala was Father Francisco Alvarez (see Lord Stanley's Translation) who, having given many details about them, says: "It wearied me to write more of these works, because it seems to me that they will not believe me if I write more, and because as to what I have already written they may accuse me of untruth, therefore I swear by God, in Whose power I am, that all that is written is the truth, and there is much more than what I have written, and I have left it that they may not tax me with its being falsehood. And because no other Portuguese went to these works except myself, and I went twice to see them from what I had heard of them. This place is on the slope of the mountain, and from the peak of the mountain to this is a day and a half's journey of descent" (p. 130). The description of the churches at Lālībalā was summarized by Ludolf in his Historia Æthiopica, Frankfort, 1781, Bk. 2, chap. 5, § 10-12, who quotes a salām to Lālībalā from a native encomium on the king. But it seems that the writer had never seen the churches, for he speaks of them as being "built of dry stones without wet mortar," **AXA7**, Brh: A3NA: m& T: Cm. It is guite clear that he did not know that each church was a monolith, and that no mortar at all was used. Other remarks on the churches by Ludolf will be found

in his Commentarius, p. 235. The existence of the churches was well known to Bruce though he does not say that he visited them: but he speaks of "large columns which are formed out of the solid rock, and every species of ornament preserved, that would have been executed in buildings of separate and detached stones, above ground" (Travels, Dublin, 1791, vol. III. p. 170). Henry Salt had full information about the churches, and assigned a date to them, which is probably correct (Voyage, tom. II. p. 48). No native Abyssinian writer has described these churches accurately, probably because of his lack of knowledge of architectural terms. The great Ethiopic History of Lālībalā which is found in a manuscript written before A.D. 1434 (see Brit. Mus. MS. Oriental No 719) says that they are copies of the models of monolithic churches which God showed to the king when he was snatched up into heaven, These were ten in number. Some had small doors and some large, and some had small interiors and some large; the walls of all were to be long and high, but some were to be higher than others. All the churches were similar in construction, but they had different colours, and in one church the walls were decorated with bas-reliefs, which were rarely admitted into Abyssinian churches.

A somewhat fuller description of the churches than that of Alvarez is that given by Rohlfs, in Land und Volk in Africa, Bremen, 1870, p. 143, but the first really good account of them was published by Achille Raffray in Les Églises monolithes de la ville de Lalibala, Paris, 1882. His work is illustrated by careful drawings of the monoliths themselves, and by sketches of their internal sculptures and decorations. From these it is possible to understand something of the character of the designs found in them, and the art which they represent, and to trace their connection with Byzantine originals which had been modified somewhat in Egypt. Raffray's work is a valuable contribution to the literature of the Lālībalā churches. Another very useful work is that of Simon, L'Éthiopia, ses mœurs, ses traditions, les Églises monolithes de Lalibéla, Paris, 1885. In this book we find plans of the churches as well as drawings of the sculptures, and on the narratives of Alvarez, Raffray, and Simon the following short descriptions of the churches are based. The photographs of the exteriors of some of the churches with their porches by Mr Harold Jones published by

Mrs R. Forbes, in *From Red Sea to Blue Nile*, London, 1925, facing p. 262 ff., are good and interesting, but all will regret that so expert a photographer did not manage to secure photographs of the interiors of the most important churches.

The ten churches of Lalibala stand just outside a little town of that name, which lies in the middle of a group of ecclesiastical estates, and is governed by a monk. The town is off the beaten track and is visited chiefly by pilgrims who go to pray there, and to obtain a blessing, and by the sick and diseased who believe that the blessing of the saint will cause the water of the small stream which is there to work a cure on their bodies. It stands on the southern slope of Mount Abūna Yūsef, at an elevation of about 8000 feet, in 36° 45' 30" E. long., and 12° 5' 30" N. lat., and is about 80 miles due east of Lake Sana. The churches form literally integral parts of the mountain, to which they are attached by their bases. The architect excavated a series of quarries in the mountain side, and in the middle of each he left standing an enormous block of living rock. The sides of the blocks were hewn and dressed to look like walls, and the inside was chiselled out, care being taken to make the pillars substantial and the arches deep enough to support the roof. Finally windows were cut in the sides to admit light and air. The ten or eleven churches, which are all oriented to the east, fall into two groups:

Group I.

- The Church of the Saviour of the World, Madhanē 'Ālam.
- 2 The House of Mary, Beta Maryam.
- 3 The House of the Cross, Beta Maskal.
- 4 The House of the Virgins, Beta Danagel.
- 5 and 6 {The House of St Michael and Dabra Sina (Mount Sinai) Golgotha.


Group II.

- 7 The House of Emmanuel, Bēta 'Ammanuēl.
- 8 The House of Mercurius, Bēta Marķorēwos.
- 9 The House of Gabriel, Bēta Gabriēl.
- 10 The House of St George stands by itself.
- [11 The House of Abbā Matā'e, or Abbā Lībānos.]

#### 1. THE CHURCH OF THE SAVIOUR OF THE WORLD

#### (Alvaiez, p. 125)

This is the largest and best of the churches and is surrounded by a colonnade, before it is a platform which is approached by a flight of steps. Its principal entrance is on the west side. Its external dimensions are: length 33 50 metres, breadth 23 50 metres, internal dimensions, length 26 metres, blcadth 1950 metres. The greatest thickness of the walls is 208 metres. The church stands in an excavation 43 metres long, 38 metres broad, and 10 metres deep The church has five naves and eight transepts or bays, which are formed by rectangular pillais, with capitals united by deep aiches. At the end of each transept is a window in the upper part of which are 10 small circular openings, between which are four stars; above them is a series of cross-shaped and star-shaped openings, which were originally filled with coloured glass. The first transept is separated from the rest of the church by a wall, and forms a kind of vestibule; the seventh and eighth transepts are joined by a wall, and form the choir of the church. In each corner of the east end of the church is a small chamber which served as a sacristy: the sanctuary is approached by a flight of steps. On the left of the central nave, outside the sanctuary, are the tombs of Sidi Maskal, the master builder (architect?) and two of his companions, and close by, standing by a pillar, is the stone on which our Lord Himself is supposed to have baptized Lalibala. Alvarez adds the following details: The vaulted roofs are very well worked and of great height. The keystones are decorated with much tracery. The windows are long and narrow in the middle, with much tracery, and they are splayed. The canopy over the altar of the puncipal chapel is very high, with a support at each corner. The chapels in the other naves have no canopies. The principal door has at each side many and large buttresses, and the door commences with very large arches, and goes on narrowing with other arches until they reach a small door, which is not more than nine spans high and four and a half wide. The side doors are in this manner, only that they do not commence with so much width, and they end with the width of the principal door. On the outside part of the church are seven buttresses with arches, which are 12 palms distant from the

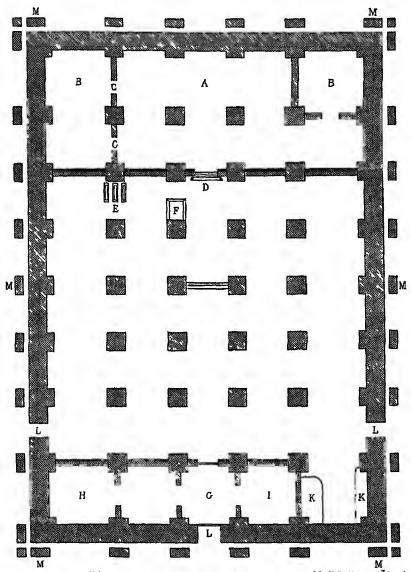


1 N 11 RIOK OF THE MONOLUHIC CHURCH DEDICALD TO THE SAVIOUS OF HIE WORLD HE WALLSHIELD OF CLEADING 5



IXIERIOR OF THE MONOFILIE CHURCH DEDICALLE TO THE TOP

wall of the church, and from buttress to buttress an arch, and above the church, on those arches, a vault constructed in such manner



Plan of the Monolithic Church dedicated to the Saviour of the World (Madhanē 'Ālam) in the town of Lālībalā. From A. Raffray, *Églises monolithes*, Paris, 1882, Plate 3. that if it were built of pieces and soft stone it could not be straighter nor better constructed, nor with more work about it.

These arches outside may be about the height of two lances. The entrance to this church is by a descent through the rock itself, 80 steps cut artificially in the stone, of a width that 10 men can go side by side, and of the height of a lance or more. This entrance has four holes above, which give light to the passage above the edges.

#### 2. THE CHURCH OF OUR LADY MARY (Alvarez, p. 126)

This church is approached by a passage from the court of the Church of the Saviour of the World. Its court is irregular in shape; the north and south sides are 36 metres in length, the east side is 37.50 metres, and the west side 21 metres. The church is rectangular, 15 metres long and 11 metres broad. It has three doors which face north, south and cast respectively, and three naves and three transepts. In this church only is a semi-circular gallery or tribune which has been hewn in the outer face of the wall and runs round the church. Tradition says that Lālībala sat here and watched the progress of the services through the openings cut in the wall. All the arches and capitals are carved and painted, several pillars are decorated with sculptures, and on the ceilings are frescoes. The window openings are of unusual form and are much decorated. Alvarez adds that the church has six buttresses on the exterior, with canopies over the arches. In front of the main door is a large house in which bread is distributed to the poor.

#### 3. THE CHURCH OF THE HOLY CROSS (Alvarez, p. 128)

This church lies a little to the north of the Church of Mary, and it is practically a cave hewn in the mountain. It is 19 metres long and 7 metres broad, has no naves, but has three columns in the middle. It has two doors, the principal one of which is "well wrought"; the other, on one side, according to Alvarez, is very handsome. It has no court and does not face outwards, but "only to a corridor like a path, which goes outside, underneath the rock, very long and very dark."

#### 4. THE CHURCH OF THE VIRGINS

This church lies to the south of the Church of Mary, and is practically a cave hewn in the mountain; it is 5 metres long and

5 metres broad. The most interesting feature in it is the dome above the altar. In the open space near are three baptisteries; one of these is square in form, and the other two have the form of Greek crosses.

## 5 and 6. THE CHURCH OF GOLGOTHA AND ST MICHAEL (Alvarez, p. 122)

This church is not completely separated from the mountain, and the level on which it stands is 6 metres below that of the Church of Mary, and 10.50 metres below the level of the rock. The west side of the church is 25 metres, and the south and east sides are 11 metres and 7.50 metres long respectively. The church contains two distinct churches, that of St Michael being on the south, and that of Golgotha on the north. Each transept terminates at each end in a niche in which is the figure of a saint larger than life size. In one of these niches, before which is an iron grating, is a figure of Christ with His Head resting on a Greek cross, and His Arms crossed on the breast. This niche symbolizes the tomb of Christ. In this church is a sort of cell, now sealed up, in which tradition says Lalibala was buried. In the corner, nearly facing Golgotha, is the chapel of Adrioth, which is abandoned. Alvarez says that the ceiling of this church rests on five supports, two on each side and one in the centre, like fives of dice, and the ceiling or roof is all flat, like the floor of the church. The sides also are worked in a fine fashion, also the windows, and the doors with all the tracery, which could be told, so that neither a jeweller in silver, nor a worker in wax, could do more work. The tomb of this king (i.e. Lālībalā) is in the same manner as that of Santiago of Galicia, at Compostella, and it is in this manner: the gallery which goes round the church is like a cloister, and lower than the body of the church, and one goes down from the church to this gallery. There are three windows on each side, that is to say, at that height which the church is higher than the gallery, and as much as the body of the church extends, so much is excavated below, and to as much depth as there is height above the floor of the church. And if one looks through each of these windows which is opposite the sun, one sees the tomb at the right of the high altar. In the centre of the body of the church is the sign of a door, like a trap door, it is covered up with a large stone, like an altar-stone, fitting very exactly in that door. They say that this is the entrance to the lower chamber, and that no man enters there, nor does it appear that the stone or door can be raised. This stone has a hole in the centre which pierces it through, its size is three palms [= 12 inches]. All the pilgrims put their hands into this stone (which hardly find room), and say that many miracles are done here. On the left-hand side, where one goes from the principal door before the principal chapel, there is a tomb cut in the same rock as the church, which they say is made after the manner of the sepulchre of Christ in Jerusalem. So they hold it in honour and veneration and reverence as becomes the memory to which it belongs. In the other part of the church are two great images carved in the wall itself, which remain in a manner separated from it. One of the images is of St Peter, the other of St John: they give them great reverence.

This church also possesses a separate chapel, almost a church; this has naves on six supports, that is, three on each side. This is very well constructed, with much elegance: the middle nave is raised and arched, its windows and doorways are well wrought, that is, the principal door and one side door, for the other gives entrance to the principal church. This chapel is as broad as it is long, that is 52 spans broad, and as many in length. It has another chapel, very high and small, like a pinnacle, with many windows in the same height: these are 12 spans long and 12 wide. This church and its chapels have their altars and canopies, with their supports, made of the rock itself, it has also a very great circuit cut out of the rock. The circuit is on the same level as the church itself, and is all square, and its walls are pierced with holes the size of the mouth of a barrel. All these holes are stopped up with small stones, and they say that they are tombs, and such they appear to be, because some have been stopped up since a long time, others recently. The entrance of this circuit is below the rock, at a great depth and measure of 13 spans, all artificially excavated, or worked with the pickaxe, for here there is no digging because the stone is hard.

All the five churches described above are connected with each other, and with the second group of churches, by subterranean passages.



BASRITIET IN THE MONOLLIHIC CHURCH DIDICATED TO SAINT MICHAFL AND GOLGOTHA FROM & RATERAL, OF CIT, MALL 7

# 7. THE CHURCH OF EMMANUEL (Alvarez, p. 128)

This church stands in an excavation 30 metres long, 50 metres broad, and 11:50 metres deep; the church itself is 17:50 metres long and 11.50 metres broad. The exterior is handsome, and the beauty of its appearance is greatly enhanced by its sub-base or plinth, which has steps. Alvarez says that it has three naves, the middle one high and vaulted; the side naves are unvaulted. The naves rest on five supports, four spans square, and the wall of the church, has four more. All the doors are well worked and of the same size. On the outside is a space (plinth?) of three steps, which go all round it, except at the doors, each of which has a wide space and five additional steps. This church has a choir, to which access is gained by a spiral staircase; no other church has a choir. The choir is low and has a flat ceiling, and in it are doorways which lead into little rooms or cells; the chests of vestments and church ornaments are stored in the choir, which is used for no other purpose. The chests must have been made in the choir. The outside walls of the church have tiers of walls, which bend inwards and outwards alternately. This wall is 52 spans high, and has the appearance of a town wall; in it are three good doors like the small gates of a walled town.

#### 8. THE CHURCH OF MERCURIUS

The Church of Mercurius is in reality a cave cut in the rock, 31 metres long, 25 metres broad, and from 6 to 8 metres high. The walls are decorated with frescoes representing the equestrian saints George and Mercurius, and the Virgin and Child.

#### 9. THE CHURCH OF ST GABRIEL


This church is 19.50 metres long, and 17.50 metres in its greatest breadth. The southern court is 9 metres deep, and the northern court, which is before the façade, is 15 metres deep. Each of its two doors opens on a platform, which seems to be a copy of the praetorium at Jerusalem. In the façade are five large niches, *en ogive*, separated from each other by a pilaster. There is a door in each of the niches at the end, and in each of the three intermediate niches there is an ogival window, with a capital. A subterrancan passage runs parallel with the bed of the stream, which

the monks have called "Jordan," extends towards the south, and at the point where the passage and the bed of the river meet is a large monolithic cross. Raffray thinks that the cross marks the spot in the mountain opposite where the subterranean passage leading to the Church of St George began.


#### 10. THE CHURCH OF ST GEORGE (Alvarez, p. 129)

This church is in the form of a Greek cross, and it stands in the centre of a rectangular courtyard which is 23 metres long, 22 metres broad and 12 metres deep. The church is practically a square edifice, its length being 12.50 metres and its greatest breadth 11 90 metres. It stands on a sub-plinth or pedestal and the seven steps, and the moulding upon it make it appear to have been built in stages. It has three doors, and an ogival window, with wellcarved ornamentations. The entrance is under the rock, and at the top of the flight of steps is a house, with benches running along its sides, where the poor assemble and receive alms. On the west side is a crypt in which the dead are burned. According to Simon (op. cit., p. 303) the dead are rolled up in the tanned hide of a bull, which is laced up with thongs, and being placed in the crypt became dry and so are preserved. The body of every native of the town of Lahbala who dies when away from home is brought back and buried in this crypt. A little further along are the chambers in which the officials of the church keep the musical instruments and other properties, and between the crypt and these chambers is the passage leading to the subterranean passage that runs parallel with the stream "Iordan," and serves as a means of communication with the other churches. On the left, in the open gallery, are six rough steps which are known as the "Ladder of Lālībalā." Tradition says that the king rode his horse down them into the courtyard, but there is no record that any man has tried to emulate his amazing feat of horsemanship. Close to the church are two baptisteries which are supplied with water from the stream " Jordan."

A number of details about the preparations which Lālībalā made for building these ten churches are given in the History of Lālībalā in the British Museum (see Perruchon's *Vie de Lalibala*, Paris, 1892), and from this we learn that it was in answer to a direct



INTERIOR OF THE MONOFFILM CHURCH DEDUCTED TO ST. GRORGE TROUX RALLEM (F. DEDUCTO)




EXIERIOR OF THE MONOLITHIC CHURCH DEDICATED TO ABBA LEBANUS FROM 4. PAFFRAD, OP. CIT, HALL 17

command from God that he began the work. He scoured the country to find tools for working in stone, picks, chisels, scrapers, dressers, etc., and then he collected workmen. He made each man tell him what wages would satisfy him, and the king gave them what they asked. Hewers, dressers, and labourers worked without interruption from the beginning to the end of the work. Angels from heaven assisted him in planning the churches and in fixing the dimensions of each church, and though as king he might have taken without payment the grounds necessary for his church, he paid the owners of the properties the sums they named as their price in gold. Angels took an active part in the construction of the churches, and they worked side by side with the men as hewers, dressers, carriers, etc., during the day, but by night they worked by themselves, and did twice as much as was done during the day. The Abyssinian scribe, after stating that no such churches have ever been built in any other country, goes on to say, "What tongue is capable of giving a description of them? I cannot explain to you the construction of their walls, and do not expect me to describe the interiors of the churches for I cannot. He who beholds them will never be able to gaze his fill, and his marvelling at them is so great that his heart is never tired in admiring them."

Modern travellers who have visited the churches disagree as regards the period when they were hewn; some think they are the work of the 5th century of our era, and others, judging from the decoration of the windows and the sculptured designs on the walls, attribute them to the 11th century, and the latter date is probably correct. The monks told Alvarez (p. 130) that all the churches were hewn in 24 years, and that they were the work of "Gibetas," which he explains by "white men," i.e. foreigners from the north whose complexions were, when compared with those of the natives, "white." There can be no doubt that by "Gibetas" we are to understand Egyptians, i.e. Copts, who were, as the remains of their churches in Egypt and the Sūdān testify, skilled architects and builders. They were well acquainted with the subterranean tombs and the rock-hewn mastabah tombs of their predecessors the ancient Egyptians, and the rock-hewn temples of Rameses II at Kalābshah and Abu Simbel. There is nothing left of their works which indicates that they had grasped the idea of a monolithic

temple, or tomb, but there is no reason why the idea should not have been suggested to them by the great monolithic shrines which still exist in some of the temples of Egypt. But the conception of the monolithic church, whether it originated with the Copts, or with Lālībalā, or with his clerk of the works Sīdī Maskal, is verv remarkable. For no Pharaoh, so far as is known, ever cut out of a mountain a monolith which, when all the waste was cut away from the top and sides, was sufficiently large to be hewn into a temple 110 feet long, 76 feet broad, and 33 feet high. The drawings and plans published by Raffray and Simon suggest that the mind of the master of the work was influenced by Egyptian and Byzantine architectural models, and that he was well acquainted with the details of the monasteries and churches erected by the Copts in Egypt during the 9th-11th centuries, and with Byzantine buildings in Jerusalem and other places in Palestine. The History of Lälībalā tells us that the king made a pilgrimage to Jerusalem after his marriage, and that he visited all the holy places. There he would see specimens of Byzantine architecture, and one tradition says that he brought 500 workmen from Jerusalem and Alexandria to his city.

The stone out of which the churches are hewn is a reddish, coarse-grained sandstone, and, according to Raffray, the tool chiefly employed in their construction was the pick. On no part of the work is found the smooth surface which is produced by the fine chisel. The unit of measurement seems to have been the pik (= 29.53 inches), and the cubit. Simon thinks that the hewing out of the churches occupied 200 years (not 24, as the monks told Alvarez), that some of them were begun in the 5th century, by Byzantine builders, and finished by Muslims in the 7th or 8th centuries, and that Lalibala only finished in the 11th century what others had begun in the 5th century. These views, it seems to me, cannot be substantiated. The important point to consider in connection with the ten churches is whether they are of native or foreign origin, and all the evidence available seems to me to indicate that the conception and planning and execution of the work is due to foreigners. As many as two hundred monolithic churches were known to Raffray, but all of them, even those of Sokota and Balbalā-Gīworgīs, were poorly executed, and were merely copies of those of Lalibala.



IVINHA MÄRYÄM AS SEEN IRON THE HIGHER GROUND

For an account of the reign of Lālībalā see the Historical Section.

#### 11. The Church of Abbā Lībānōs

This church is 9 metres long, 7 metres broad, and stands in a court 12 metres deep; it is attached to the mountain by its roof and base. A circular tunnel, 7 metres high, surrounds it and thus every part of it can be examined. The façade is decorated with four flat pilasters, and in the centre is a door, on each side of which is a window in the form of a Greek cross. Above the door and window on the right are two windows en ogive, and higher up still, above a cornice, are four openings with semi-circular tops. This church is said to have been built by Maskal Kebra, Lālībalā's queen, in memory of her husband. On one of the walls inside is a painting in which the king is seen standing between Maskal Gabra and Abba Lībanos; it is in a poor state of preservation, and the outlines of the king's face and figure have been strengthened with charcoal by a modern hand. If their tradition about the builder of this church be correct, Lālībalā's churches are ten in number, and not eleven as many have said.

# THE HISTORY OF ABYSSINIA

ABOUT the country of Abyssinia and its history no exact information existed in Europe until the close of the 15th century of our era. The fabulous accounts of Ethiopia (Abyssinia) which were written by classical historians and geographers were for centuries regarded as historical in character, and men were content to believe that "acgypans, and satyrs," and men with eyes in their breasts were among its inhabitants. And it was thought to be the home of bulls that lived entirely on human flesh, and of monster serpents and dragons that fed daily upon men's first born daughters, and great quantities of milk, and of composite monsters with winged bird-headed animal-bodies, and the claws of beasts of prey and tails that were living serpents. The country was a mystery, and, more remarkable still, it was believed to be ruled over by a Christian potentate who was commonly known as "Prester John." The historical original of this personage has been said to be "John, the Patriarch of the Indians," who visited Rome during the pontificate of Calixtus II, in the first quarter of the 12th century. He told many stories of the miracles wrought among the Christians of Malabar in India at the tomb of St Thomas, who was the first to convert the Indians to Christianity. Before the end of the 12th century popular rumour raised this Patriarch of the Indians to the rank of king, and attributed to him great and glorious conquests, and conferred upon him supernatural spiritual powers. The early geographers had always regarded Ethiopia as the western part of the great empire of India, and early in the 13th century, if not earlier, it was believed that Prester John's kingdom was Ethiopia, including Abyssinia. This was probably due to the letter which the Emperor Manuel received from "Presbyter Ioannes" in the second half of the 12th century, and which has been critically discussed and examined by Zarncke in his Der Priester Johannes, Leipzig, 1876-79. In this letter the

Presbyter" says he was king of 72 kings, and that he lived in a palace the model for which was provided by Thomas the Apostle.

# THE HISTORY OF ABYSSINIA

He was waited on by kings in relays of seven, 12 archbishops and 20 bishops sat about him, and 60 dukes and counts by the hundred ministered to his wants. His country produced gold and precious stones, spices and aromatic gums, and in it, among countless other wonders, was the well of the water of life which bestowed eternal youth on all those who bathed in it. The "Presbyter," who was proud to confess that he owed his kingdom to the might of God and the Lord Jesus Christ, stated that his one desire in life was to make a pilgrimage to Jerusalem and to employ his cavalry, 10,000 strong, and his army of 100,000 men in fighting the enemies of the Cross. By the middle of the 14th century Prester John's kingdom had been definitely transferred to Ethiopia, and we hear no more of him as king of China, India, or Tartary. See Oppert, *Der Presbyter Johannes in Sage und Geschichte*, Berlin, 1870; and Yule, *Ser Marco Polo*, 2nd ed. (Index).

It has been said that the title "Prester (or Presbyter) John" was first applied to the king of Abyssinia, but this is exceedingly unlikely. There was, in my opinion, an older historical original of "Prester John" than "John, Patriarch of the Indians" mentioned above. There were Christian kings ruling in Abyssinia in the 4th century of our era, and their successors were Christians until the 10th century, when the Zāgwē overthrew their dynasty. Anyone of these might have had a title which was misunderstood and translated "Presbyter" by foreigners, and John could quite well have been one of this king's names. Whether this be so or not cannot be said, but assuredly the history of Prester John must be based on some historical facts, which at one time were so well known as not to be thought worth recording, or were forgotten.

Among the many in Europe in the second half of the 15th century who were eager to know something definite about Prester John was John II, king of Portugal, and he selected as his envoy to Abyssinia Peres João Covilham, an able and energetic officer who had made treaties with the Moors which were very advantageous to the Portuguese. Covilham was born at Covilhao about the middle of the 15th century, and died after 1545. On setting out for the East in search of the "Ogani" or Prester John he took with him Alphonse de Payva, a man possessing great commercial knowledge. They joined a caravan at Fez and went to Tor in the

Peninsula of Sinai, and thence to Aden, where they separated. Covilham explored the seas of India and collected a vast amount of information which he sent back to the king of Portugal by the hands of two Jews, and a map showing that it was possible to sail to India by way of the Cape of Good Hope. Meanwhile A. de Payva went to Sofala and examined the gold mines, but was murdered at some place in southein Abyssinia. When Covilhain returned to Cano and heard of the murder of de Payva, he abandoned his project of returning to Portugal and went to Abyssinia instead. The king received him with great kindness, and found his knowledge and advice so useful to him that he would not let him return to Europe. He married and settled down in Abyssinia, but though he obtained great power and influence there among all classes, there was one thing which he could not do, i.e. leave the country. He lived in Abyssinia for thirty-three years, and was alive, though a very old man, in 1545. It is sad to relate that he left no written narrative of his residence in Abyssinia.

The first European to give any account of Abyssinia based on first-hand knowledge was Francisco Alvarez, who was boin at Coimbia towards the end of the 15th century, he was appointed chaplain to the Mission which the king of Poitugal sent to Abyssinia under the direction of Rodriguez da Lima, and chronicled the adventures of his party from 1520 to 1527, when he returned to Portugal. He published his work at Coimbra (?) in 1542 under the title Verdadera Informaçam das terras de Preste Joam, and translations of it have appeared in Italian (1550 and 1554), French (1556), Spanish (1557), German (1566), and English (see Purchas, his Pilgrimes, Pt. 11. 1625; and Lord Stanley, 1881). Another valuable work of the same kind as that of Alvarez appeared soon after (1565), namely the account of Abyssinia written by John Bermudes, who had been appointed Patriarch of Abyssinia by Paul III. He lived in Abyssinia for more than 30 years, and died at Lisbon in 1570. Ludolf praises the narratives of both Alvarez and Bermudes, because both had lived in Abyssinia, but he warns his readers to choose their descriptions of what they saw to their reports of things heard from others (modò praeferas da, quae ipsi viderunt, illis quae ex aliis audiverunt). Other accounts of Abyssinia appeared in the latter half of the 16th century, viz.



ABBA GREGORY, THE ABISSINIAN, THE TRIEND AND ITACHER OF LUDOIT

•

# THE HISTORY OF ABYSSINIA

those by Ludovicus Ureta and Jacobo Barrati, the former of whom has been shown by Ludolf, Godinho, and Thévenot to be "nugator insignis," as Ludolf calls him, and the latter a man who described things rather as he wished them to be than as they were.

The writers of these works were too much occupied with their duties as Jesuit priests to be able to give much time to the study of the ancient history of the country, the inhabitants of which they were trying to convert to Christianity, and it seems that the first attempt to write a "History of Abyssinia" was made by the Jesuit priest Baltazar Tellez, who was born in 1595 and died in 1675. His work, Historia geral de Ethiopia a alta ov Preste Joam e do que nella obraram os Padres da Companhia de Jesus: composta na mesma Ethiopia pelo Padre Manoel d'Almeyda, Abreviada com nova releyçam e methodo pelo Padre Balthesar Tellez, Coimbra, 1660, was welcomed by scholars in Europe with the greatest enthusiasm, for it was based upon the writings and reports of many learned Jesuit Fathers, all of whom had lived in Abyssinia and possessed firsthand information. An abridgment of this work was published in English under the title of Travels of the Jesuits in Ethiopia by Kaapton in 1711, and Thévenot published a long extract from it in Histoire de la haute Éthiopie écrite sur les lieux par le R. P. Manoel D'Almeida, Jésuite, in 1672. The principal source of information drawn upon by Tellez was the History of Abyssinia which was compiled by Manoel D'Almeyda (1580-1646), a Jesuit missionary who laboured in Abyssinia from 1622-1632. The abridgment published by Tellez shows that D'Almeyda's History was a large and important work, and that the historical portions of it were based upon documents which have now disappeared, and traditional information which is no longer available for study. Unfortunately, too, the abridgment of Tellez is a very scarce book, and Salt says (Travels, p. 481) that he only knew of three copies in England. D'Almeyda's History was never printed, and it seems to be lost. Ludolf attached the greatest importance to the abridgment of it by Tellez, and it was his chief authority for his statements about the history of Abyssinia. He complains, it is true, that Tellez extols too much the acts and works of the Jesuit Fathers, and that his criticisms of the Abyssinian ceremonies are too sharp, but he recognizes his "candour and sincerity" and, on the whole, goodwill

towards the natives. For Ludolf's criticisms of Tellez see his Commentarius, p. 9 f. As to the justness of his criticisms of the Jesuit Fathers and their works in Abyssinia, neither the present writer nor anyone else can decide, but that they are ungenerous is obvious. The Jesuit Missionaries in Abyssinia faied hard and worked hard, but their devotion to their high ideals and their love of learning made them triumph over their difficulties in a remarkable manner, and all that we know of Abyssinia from about 1480 to 1630 we owe to their Society, and our debt to them is great. The Jesuits helped the Abyssinians to reconstruct their kingdom, Church, and social life after the calamities and ruin which had been brought upon them by the Arabs under Graff, the "Lefthanded," and by the civilizing and religious influences which they introduced into Abyssinia, and their encouragement of native literature, they made the peoples of that country their debtors for all time. The Jesuits went to Abyssinia solely with the view of improving the spiritual condition of her people, and their bitterest enemies cannot show that they sought for concessions or any commercial or material advantage at the hands of "Prester John" or any of his princes and governors. The saving of souls was their one unalterable object, and the hardships, sufferings, persecutions, and martyrdom which they endured is undeniable evidence of their sincerity and their devotion to their work.

The man who is to be justly regarded as the founder of Ethiopic studies in Europe is Hiob Ludolf, who was born at Erfurt on the 15th of June 1624 and died in April 1704. He was a man of great learning and was credited with a knowledge of 25 languages. He seems to have gained a living by acting as tutor and as a teacher of languages. In 1649 he went to Rome to collect information for a patron, and whilst there (according to the statement which he makes in the Proemium to his *Hist Aeth.*, I. 17) he made the acquaintance of one Gregory, an Abyssinian, with whom he contracted a great friendship. This Gregory was a grave and learned man, and was more than 50 years of age, and was moreover an exile, because he had gone to India against the wish of the king. From him Ludolf says that he learned Ethiopic, and that through his teaching he had attained greater knowledge of that language than any of his predecessors; Tellez himself had no



#### HIOB LUDOIF, THE FATHER OF ETHIOPIC SIUDIES IN EUROPE

.

knowledge of Ethiopic. Ludolf was made a Councillor by the Duke of Saxe-Coburg-Gotha, and apparently soon after began to collect material for his great work Historia Aethiopica sive brevis et succinta descriptio Regni Habessinorum quod vulgò malè Presbyteri Iohannis vocatur, Frankfort, 1681. A commentary on this work appeared in 1691 and Appendices in 1694. He published an Ethiopic Grammar in 1661, an Amharic Grammar in 1698, and an Ethiopic-Latin Lexicon in 1699. He died in 1704. His Hist. Aeth. was translated into English (1682), French (1684), and Dutch; on the proposed Russian version see Ludolf's Commentary, pp. 47, 48. For some reason Willmann doubted the existence of the great friendship which Ludolf says existed between him and Gregory, but the Amharic letter which is printed with a Latin translation on p. 35 of the Commentary shows at least that Gregory sorrowed much over his separation from Ludolf. Gregory is often referred to and quoted in the Hist. Aeth., and it seems improbable that the friendship to which Ludolf refers was wholly fictitious. Ludolf's Ethiopian History was warmly welcomed throughout Europe, and was everywhere read and studied with great interest, and that interest was increased when the learned Commentary appeared. The sources on which the work was based were the abridgment of Almeyda's History, made by Tellez, a Commentary of Almeyda written in Ethiopia, the manuscript History of Ethiopia by Dom Alfonzo Mendez, the Latin Patriarch of Ethiopia, who arrived in the country in 1625, and a French translation of a work by Mendez, made by B. Cordose and entitled Relation du Reverendissime Patriarche d'Ethiopie Dom Alphonze Mendez touchant la conversion des âmes qui s'est faite en cet Empire depuis l'année 1629. Envoyé au Père Viteleschi, etc. Traduit du Portugais, Lille 1633.

For about two centuries Ludolf's *History* has been the source from which travellers and the writers of articles on Ethiopia for Encyclopaedias have drawn their information, for the value of Bruce's work has been sadly underrated, and foolishly neglected by those who read the criticisms on his *Travels*, published in six vols. in 1791. Notwithstanding the great increase in our knowledge of the Abyssinian languages which has been made within the last eighty years, and the publication of Ethiopic and Amharic texts

and documents bearing on the relations of Abyssinia with Rome and Portugal, the *History* of Ludolf is still indispensable for the Ethiopic and Amharic scholar, both for its varied contents and the accuracy of its information. How such a learned and comprehensive account of Abyssinia could have been compiled in the 17th century is a matter to wonder at.

After the expulsion of the Jesuits from Abyssinia (1632-1665) all relations between that country and Portugal and Italy were broken off, and whenever the kings of Abyssinia had the opportunity of showing their hatred for all Europeans they did so in no uncertain manner. Their treatment of du Roule's Mission, which will be mentioned in due course, is a proof of this. The importance of Ludolf's History cannot be over-estimated, but when its author died he left no one to carry on Ethiopic studies. He has been censured for not having trained pupils, but, had he done so they would have found nothing new to work at, for he had used up all the material available at that time. Thus Abyssinia and her languages passed out of men's minds, and it was not until James Bruce of Kinnaird (1730-1794) published his Travels to discover the Source of the Nile in the years 1768, 1769, 1770, 1771, 1772 and 1773, in six volumes, Dublin, 1790, that again attracted the attention of European scholars. This is not the place to insist on the value of his discovery of the source of the Blue Nile and of the great mass of information about Abyssinia which he packed into his delightful volumes, but here attention may well be called to the signal service which he rendered to Ethiopic learning, His experience of Oriental peoples, and wide knowledge of their manners and customs, and their cunning evasions and trickeries. and his tolerant behaviour towards their superstitions and weaknesses, enabled him to win the goodwill of the Abyssinians from their king downwards. They admired his skill in all sports and manly exercises, they appreciated his ready wit and caustic comments on men and things, and, above all, his humour and good nature; and it is clear that they feared his quick hot temper. He was a good Arabic scholar, and had a very useful working knowledge of Amharic, which enabled him to deal with the people in an easy manner. The king showed him great favour, and he won the queen-mother's gratitude and friendship by treating her children



JAMES BRUCE OF KINNAIRD, BORN AT KINNAIRD, STIRLINGSHIRE, ON 14 DEC, 1730, DILD 27 APRIL 1794 ING GREAT AFRICAN TRAVILLE

during an attack of small-pox from which, thanks to his skill, they recovered. The sick who trusted to a picture of the Virgin and a cross to heal them died. During the years in which he held a position of great honour in Abyssinia, he talked long and frequently with the priests and learned men about the history of their country, and he employed scribes to copy many of their most treasured manuscripts. The king and some of his officials gave him scveral manuscripts written in Ethiopic and Amharic, and in this way he acquired copies of the Holy Scriptures, the Canons of the Apostles, the Haymanot 'Abau, the Lives of the Saints, the Organon of the Virgin, the Book of Enoch (which survives in Ethiopic alone), and many other valuable works. All these manuscripts he brought with him to Europe, and some of them he presented to the Bibliothèque Nationale in Paris, and others to the Bodleian Library in Oxford. When Ludolf wrote his History he had access to none of these books, for they were unknown in Europe. Not content with collecting manuscripts in Abyssinia, Bruce devoted much time to an attempt to write the history of the country from native documents. From 'Amba Tāsūs, prince of Shoa, he obtained a list of the kings who reigned from the time of Christ to A.D. 960, and all the books of the Annals of Abyssinia. Another Chronicle was given to him by the king, and Rās Mīkācl, Governor of Tigray, gave him a copy of the Chronicle of Aksūm. With these and the help of priests and scribes he compiled the account of the kings and their reigns which he gives in the second and third volumes of his Travels. From this account most of the travellers in Abyssinia, English, French, Italian and German, have drawn their information about the history of the country from the middle of the 13th to the end of the 18th century, whilst for the earlier period of history they have had recourse to Ludolf's great work. Bruce was the first to show that he realized the importance of the native Chronicles, and the first to make the information contained in them accessible to everyone. By bringing the manuscripts which he acquired in Abyssinia, chiefly by payment, to Europe, and placing them in public libraries, he provided scholars with an abundance of new material and prepared the way for the development of Ethiopic Philology under Dillmann, Wright, Praetorius and Zotenberg, to mention only the illustrious dead. The dis-

tinguished traveller Henry Salt, following the example of Bruce, gave lists of kings in his *Travels*, London, 1814, p. 416 f., and a short summary of Abyssinian history, but these were inspired by Ludolf and Bruce, and have no special authority.

When the acrimonious discussions that were aroused by the appearance of Bruce's Travels had died down, Abyssinia and her literature dropped out of men's minds for about half a century, and it was not until August Dillmann (born 25th April 1823, died 4th July 1894) began to publish his works that a general interest in Ethiopic studies was re-awakened. He was a pupil of the great Ewald and Baur and devoted himself to the study of the Ethiopic MSS. in Paris, London and Oxford. He published a Catalogue of the Ethiopic MSS. in the British Museum, which included the MSS. collected by Isenberg and Krapf in 1847, and a Catalogue of the Ethiopic MSS in the Bodleian Library, Oxford, in 1848. Later he published two volumes of the Ethiopic text of the Bible (the Octateuch and the Books of Kings), the Book of Enoch, the Book of Jubilees, the Ascension of Isaiah, and an Ethiopic Chrestomathy and a Grammar of the Ethiopic Language (2nd edition, edited by Bezold, and English translation by J. A. Crichton, London, 1907). But the greatest of all his Ethiopic works is his Lexicon Linguae Aethiopicae, which appeared in 1865 (up to that date students had only the Lexicon of Ludolf to help them), and is a marvel of accurate learning. The Catalogues of Ethiopic MSS. published by Dillmann described the contents of 115 volumes, among which were some good copies of Chronicles, historical works and legendary compositions which were for the most part wholly unknown to scholars.

The fortunes of war enabled the British Army to take possession of and send to England some 350 of the one thousand manuscripts which King Theodore had collected from all parts of Abyssinia to form the Library of the Church of the Redeemer of the World at Makdalā. These were handed over to the Trustees of the British Museum on the 28th of August 1868, and were duly catalogued by Dr William Wright, then Assistant Keeper in the Department of Manuscripts in the British Museum. His Catalogue appeared in 1877 and contained descriptions of all the Ethiopic MSS. which had been acquired since 1848 as well as the Makdalā Collection, in all 408 MSS. This work gave a new impetus to the



#### CHRISTIAN FRIEDRICH AUGUST DILIMANN PROFESSOR OF THFOLOGY AT BERLIN BORN AT HILINGFN, 1828 DIED IN BERLIN 1894

study of Ethiopic for it placed at the disposal of scholars nearly all the literary material which Abyssinia could be expected to supply. The value of the descriptions of the MSS. was greatly enhanced by the long extracts from texts which Wright printed throughout the Catalogue, the copious indexes, and the autotype plates, the appearance of which marked the first attempt made to study Ethiopic palacography. In 1877 H. Zotenberg published his Catalogue of the Ethiopic MSS. in the Bibliothèque Nationale, Paris, and from this and the Catalogues of Dillmann and Wright, the contents of all the Ethiopic MSS. in Oxford, London and Paris, with the exception of the MSS. collected by d'Abbadie, were made known to scholars. Then began an era of publication of Ethiopic texts by students in Italy, France, Germany and England, and now the original texts of the more important Chronicles and the legendary history, to say nothing of the religious literature, of Abyssinia, are available for study. And many editors of texts have given translations of them with learned notes and commentaries.

The history of Abyssinia given in the following pages is based upon the statements made in the native Chronicles of the country, and on the legends and traditions which have been for many centuries, and still are, generally believed to be and are accepted as historical. The Abyssinians state as an undeniable fact that their kings are descended from Adam, who was the first king of their country, and whose name stands first in their Lists of Kings. They themselves can tell us nothing about the reigns of their antediluvian kings, and for their names they fall back upon the early genealogies given in the Book of Genesis. They claim that their post-diluvian kings were the descendants of Ham, the son of Noah, but they have no list of their native kings, and again fall back on the Book of Genesis. The antediluvian and post-diluvian kings are thus enumerated in Brit. Mus. MS. Orient. 821, fol. 366, col. 3, and in Bibl. Nat, MS. No. 142 published by Basset, Études sur l'Histoire d'Éthiopie, Paris, 1882:

Adam <b>hg:</b> 'Adam begot Seth.	Gen. iv. 25.
Seth ルオ・ Szt begot Enos.	iv. 26; v. 3.
Enos <b>2911:</b> Hēnēs begot Cainan.	<b>v.</b> 9.
187	

Cainan <b>P.G.T:</b> Käynän begot Mahalaleel.	Gen. v. 12.
Mahalaleel <b>MALA:</b> Malālēl begot Jared.	v. 15.
Jared <b>\$&amp; C::</b> Yārēd begot Enoch,	v. 18.
Enoch <b>241:</b> Hēnōk begot Methuselah.	v. 21.
Methuselah 77:14: Mātūsālā begot	
Lamech.	v. 25.
Lamech <b>120:</b> Lāmēli begot Noah.	v. 29.
Noah <b>fu:</b> Noh begot Shem.	v. 32.
Shēm 1999: Sēm begot Arphaxad,	xi. 10.
Arphaxad hat ing Alfasked begot	
Cainan.	Luke iii. 36.
Cainan PST: Käynän begot Salah.	iii. 35.
Salah <b>AA</b> : Sāla begot Eber.	Gen. xi. 14.
Eber <b>hAC:</b> 'Ebor begot Peleg.	хі. 1б.
Peleg <b>4.64:</b> Fālēķ begot Reu.	xi. 18.
Reu <b>&amp; 700-1</b> Ragwe begot Serug.	xi. 20.
Serug A4-A: Sērūķ begot Nahor.	xi. 22.
Nahor ShC: Nākor begot Terah.	xi. 24.
Terah <b>#4:</b> Tārā begot Abram.	xi. 26,
Abram hacyr: 'Abrēhām begot Isaac.	xxi, 3.
Isaac <b>£11-h</b> : Yeshāk begot Jacob.	xxv. 26.
Jacob <b>ያዕቶብ</b> ፡ <i>Yā kōb</i> begot Judah.	xxix. 35.
Judah <b>BU-A:</b> Yĕhūdā begot Pharez.	xxxviii. 29.
Pharez 4.61: Fārēs begot Hezrom.	xlvi. 12.
Hezrom hhcr: 'Esrom begot Aram.	Matt. i. 3, 4.
Aram h	Ruth. iv. 19.
Amminadab አሚናዳብ: 'Aminādāb begot	
Nahshon.	iv. 20.
Nahshon 3807: Na'ason begot Salmon.	iv. 20.
Salmon 🏟 🏞 Salmön begot Boaz.	iv. 21.
Boaz IAT : Bo'ez begot Obed.	iv. 21.
Obed A.P. B.C.: Lyöbed begot Jesse.	iv. 22.
Jesse <b>d''b.C.</b> : 'Eshēy begot David.	iv. 22.
188	

David **AQ1**: Dāwīt begot Solomon. 2 Sam. xii. 24. Solomon **in<sup>®</sup>77**: Salōmān begot 'Ĕbna Hakīm.

Now although this List of Kings appears in the native Chronicles, and with but little alteration in the great work the KEBRA NAGAST, or "Glory of Kings," it has, obviously, no historical value, and it can only have been drawn up in the first instance to fill the gap in the King List from Adam to Solomon. And it is clear that some at least of the sages of Ethiopia had grave doubts about it, for though they might believe that the Hebrew Patriarchs and their descendants were kings of Ethiopia de jure, they at the same time knew that during their lifetime there reigned in Abyssinia men who were not Hebrews and who were kings de facto. The Abyssinian Chronicles admit that during this early period only a section of the people followed the religion of the Hebrews, and that the rest worshipped 'Arwe **ACE**:, *i.e.* a serpent, or dragon, or beast of some kind. The tradition published by Littmann (Aksūm, I. 39) says that a Serpent called Waināba reigned over all Abyssinia for a period of four hundred years, and that all the people brought him tribute, viz. the eldest daughter of some man and about 50 quarts of milk at regular intervals. This Serpent was killed by one 'Angabō, who succeeded him on the throne and reigned for two hundred years, and married the "Oucen of the South," i.e. the Queen of Sheba, who visited King Solomon in Jerusalem. Thus for six hundred years before the birth of Solomon there reigned kings who were not Hebrews and were pagans and idolaters. We may note in passing that an early Egyptian king made a serpent to represent his Horus name, and



that the Era of Nubti is given as four hundred years.

Wiedemann thinks that that era was mythological in character, which is of course very possible. It may be wondered if the early Abyssinians had any knowledge of the Serpent king in Egypt, and of the 400 years Era of Nubti.

Abyssinian writers have never attempted to hide their belief that their ancestors were idolaters in the time of Terah the father

of Abram, or Abraham, and even earlier, and the KEBRA NAGAST describes how Abraham introduced into Abyssinia the worship of the One True God. Thus in Chaps. XII and XIII of that work, it is said that Peleg, Reu, Serug, Nahor and Terah "Made magical images. And they went to the tombs of their fathers, and made an image of gold, and silver and brass, and a devil used to hold converse with them out of each of the images of their fathers, and say unto them, 'O my son So and so, offer up unto me as a sacrifice the son whom thou lovest.' And they slaughtered their sons and their daughters to the devils, and they poured out innocent blood to filthy devils." The narrative goes on to say that Terah used to send his son Abraham out to sell the images that he made, but the young man had no belief in their powers, and decried the images which his father wanted him to sell, and no one would buy them. On his way back to his house he set down the images and called upon them to give him bread to eat and water to drink, and when they failed to do this he knocked them over and kicked them about and smashed them with stones, and refused to regard them as gods and saviours. Then, turning to the East, he stretched out his hands and called upon the Maker of the Universe, the Creator of heaven and earth, sun and moon, land and sea, the visible and the invisible, to be his God. In answer to his appeal a blazing chariot of fire appeared and Abraham was afraid, and fell upon his face (see Budge, Queen of Sheba, p. 10). This tradition is of interest for it shows that it was a convert from the Sabaean to the Hebrew Religion who brought the knowledge of the One True God into Abyssinia,

In the list of post-diluvian kings given above there is no mention of Ham whom some of the Abyssinians claim to be an ancestral king of Kūsh. And this is not to be wondered at, for the KEBRA NAGAST says that God "destroyed the seed of Ham," which He had condemned to be slaves (*Queen of Sheba*, pp. 102, 126). Clearly from this the Abyssinians preferred to be regarded as the sons of Shem, rather than of Ham, and Kūsh is not mentioned in the KEBRA NAGAST. But a tradition is current among the Abyssinians, as Littmann has shown (*Aksūm*, I. 38), that Ham begot Kūsh, and Kūsh begot Aethiopis, after whom the country is called Aethiopia, and whose grave is to be seen in Aksūm. And

Aethiopis begot 'Aksūmāwī, 'Aksūmāwī begot Malakyā 'Aksūm, Malakyā 'Aksūm begot six sons, viz. Sūm. Nafās. Bagī'ō. Kūdūkī. 'Akhōrō. Farhebā.

Where Aethiopis reigned is not known, but it seems that 'Aksūmāwī was the founder of Aksūm, the capital of Abyssinia, and the ecclesiastical capital of the country even at the present time. 'Aksūmāwī and his father, and son, and grandsons, were probably pagan Semites the object of whose cult was the Serpent. The six sons of Malakya 'Aksum are called the "fathers" of Aksūm, and they probably represent the Dynasty of the Serpent which was destroyed by 'Angabo, but they were never kings of Abyssinia, and no tradition says they were. The word 'Arwē **ACE:** means not only serpent, but beast, noxious beast and the like, and it was probably applied to idolaters and their cults as a term of abuse and contempt. Popular tradition, however, gave to the word its commonest meaning of "serpent," and native writers falling in with this view proceeded to describe the monster. Thus they said he was 170 cubits long, 4 cubits wide, each tooth was a cubit long, his horn was 3 cubits long, his body was like iron and lead, and his eyes were like flames of fire under jet-black eyebrows. Several mentions of such monster serpents are met with in Egyptian literature. On the ridge of the Mountain of Bakhau lived a serpent that was 30 or 50 or 70 cubits long, and the fore-part of him was covered with flints and plates of metal. His name was "Dweller in the fire," and the knowledge of it enabled the deceased to overcome Set (Book of the Dead, Chap. 108). The serpent on the enchanted island was 30 cubits long; its beard was 2 cubits long, its eyebrows were of lapis lazuli, and its body was covered with gold scales. The serpent Nehaher was 420 cubits long, and the monster in the Twelfth Division of the Tuat was 1300 cubits long, and the throne of Osiris was guarded by a monster serpent. The mere name of the serpent suggested evil both to the Egyptians and Abyssinians, and among the former the serpent Āpep was the personification of all evil and the everlasting enemy of the various Sun-gods of Egypt, Horus the Elder, Rā, and Horus, the son of Osiris and Isis. Āpep was never killed by any Sun-god but only paralysed temporarily, and the Abyssinian 'Angabō who slew the serpent Waināba did not kill him once and for all, for we read in the Chronicles that 'Arwē, the serpent, was killed about 2000 years later by the Nine Saints who came into Abyssinia in the 5th or 6th century A.D.

The unhistorical character of the List of Kings given above (pp. 187-8) is also proved by the fact that the Abyssinians have never attempted to supply a list of the years of their reigns. According to this list David. King of Israel, was the 34th king of Abyssinia from Adam, therefore in the interval between B.C. 5500 (when according to them the world was created) and the reign of David (about B.C. 1000), only 33 kings reigned, and the average length of their reigns was about 136 years, which is absurd. The aboriginal people of Abyssinia were Negroes, and the various districts of the country were probably governed by heads of tribes who were similar to the modern shekhs. The most powerful of these probably regarded themselves as kings, but it is very doubtful if any one of them ruled over all Abyssinia. About the period from Adam to Noah nothing is known, and Abyssinian tradition is silent about it. During the next period, i.e. from Abraham (say B.C. 2000 to 1900) to Solomon (say B.C. 970), according to the Chronicles the following kings reigned :

HEBREWS	ABYSSINIANS	
Noah		
Shem	Kūsh	
Arphaxad	Ham	
Cainan	Aethiopis	
Salah	'Aksūmāwī	Kūsh
Eber	Malakyā 'Aksūm	of K
Peleg	Sūm	Υ
Reu	Nafās	ast
Serug	Bagī'ō	Dynasty
Nahor	Kūdūkī	
Terah	'Akhōrō	
Abraham	Farhebā	/
	102	

HEBREWS	Abyssinians
Isaac Jacob Judah Pharez Esrom Aram Amminadab	'Arwē, and 20 or 30 kings of his race reigned 400 years în Tigray. <sup>1</sup>
Nahshon	'Angabō, ancestor of
Salmon	Māķēdā, Queen of Sheba, and slayer of
Boaz	the Serpent, reigned 평 200 years. 대한
Obed	the Serpent, reigned 200 years. Gēdūr reigned 100 years. Sēbadō reigned 50 years. Kawnāsya reigned one year. He was the
Jesse	Kawnāsya reigned one
David	father (?) of Māķēdā, Queen of Sheba, and
Solomon	reigned 50 years.

In the last line of the first section of the King List quoted above Solomon is said to have begot 'Ebna Hakīm **hfi: hft**: http:// or his son by Māķēdā, the Queen of Sheba. Now this name is the transcription into Ethiopic letters of the Arabic ابن المكيم , *i.e.* "Son of the wise man," *i.e.* Solomon, and the Abyssinians regard it only as a title of Menyelek, the founder of the line of kings of their country, who established his kingdom at Aksūm in the 10th century B.C.

The story of the journey of Māķēdā from Sābā to Jerusalem and her intercourse with Solomon is told in the KEBRA NAGAST, and it is convenient to give here a brief summary of it before we proceed to discuss the other sections of the King List of Abyssinia. Many eminent scholars have accepted the story as historical, and I think on the whole they were right, and it is believed to this day by all classes in Abyssinia, who really regard Solomon as the first real king of their country, and the founder of their holy city of Aksūm.

<sup>1</sup> In the middle of the last century the natives of Guendguendië, on the plateau of Agamy, to the north-east of Tigray, believed that a serpent called Gabella was an incarnation of evil, and that he dwelt in a cave in the mountains, where he had been driven by the prayers of the monks, who stoned him daily. See de Jacobis, *Annales de la propagation de la foi*, Sept. 1849.

ЪI

But it must be admitted that some consider the whole story as a legend invented at quite a late period to flatter the national vanity of the Abyssinians, and having no historical foundation. Others think that the legend is of Arabian origin, which has been borrowed by the Abyssinians and incorporated into their literature, but that parts of it may be distortions of actual historical facts. Others point out pertinently that 'Ebna Hakim, who lived in the 10th century B.C., cannot possibly have been the founder of Aksūm, because that city was not founded until the 1st century B.C. Neither Agatharcides, who flourished in the 2nd century B.C., nor Strabo, nor Pliny the Elder even mention it, and the name of Aksum is found for the first time in the Periplus. See Basset, Études, p. 214; Dillmann, Ueber die Anfange des axumitischen Reiches, Berlin, 1879; and Halévy, Mélanges d'épigraphie, Paris, 1874, chap. 17. But we may leave the anachronism of Aksūm out of the question here. The legend of the Queen of the South who came from the ends of the earth to hear the wisdom of Solomon is mentioned in the Gospels (Matt. xii. 42; Luke xi. 31) and was clearly well known in the 1st century A.D., and it is difficult to believe that it has no historical foundation.

#### THE VISIT OF THE QUEEN OF THE SOUTH TO SOLOMON

Our Lord Jesus Christ said, "The Queen of the South shall rise up on the Day of Judgment, and shall dispute with, and condemn, and overcome this generation who would not hearken unto the preaching of My word, for she came from the ends of the earth to hear the wisdom of Solomon" (see Matt. xii. 42). And the Queen of the South of whom He spake was the queen of Ethiopia. And in the words "ends of the earth" [He maketh allusion] to the delicacy of the constitution of women, and the long distance of the journey, and the burning heat of the sun, and the hunger on the way, and the thirst for water. And the Queen of the South was very beautiful in face, and her stature was superb, and her understanding and intelligence, which God had given her, were of such high character that she went to Jerusalem to bear the wisdom of Solomon; now this she did by the command of God, and it was His good pleasure. And moreover, she was exceedingly rich, for God had given her glory,

and riches, and gold, and silver, and splendid apparel, and camels, and slaves, and caravans, which trafficked for her by sea and by land, and in India and in Aswan (Syene). Now there was a certain captain of a caravan, one Tamrin, who possessed 520 camels and 370 ships. And when Solomon heard of this rich Ethiopian merchant, he sent him a message, and instructed him to bring him some of the produce of Arabia, red gold, and black wood that could not be bored by worms (ebony?) and sapphires. And Tamrin, the merchant of the queen of Ethiopia, went to Solomon with these things, and Solomon took them and paid for them liberally. Tamrin stayed several days in Jerusalem, and greatly admired the wisdom of Solomon, and the manner in which he ruled his people and administered his kingdom, and at his direct and ready speech, and the sweetness of his words which were like water to the thirsty, bread to the hungry, medicine to the sick, and clothes to the naked. Tamrin was amazed at his impartiality and justice, and dazzled by the handsome person of Solomon and the wealth and splendour in which he lived. Having disposed of his wares and stayed over long in Jerusalem, Tamrin with great regret left the city and set out to return to his mistress and to render an account of what he had done on her behalf. When he saw the queen he described to her the great temple that Solomon was building in Jerusalem, and how 700 carpenters and 800 masons were working on it, and the beauty of its decorations. Day by day he related to the queen stories of the power, and wisdom and justice of Solomon, and at length she began to question him about Solomon himself. The more she heard of him from Tamrin, the more she marvelled, and God planted in her the desire to go to Jerusalem that she might see the wonderful man, and above all that she might learn wisdom from him. The more she heard the more she longed to go, but the length and the difficulty of the journey terrified her. Finally her longing to go to Jerusalem became so great, that casting all her fear about the length, and hardships and fatigue of the journey from her, she announced to her people that she desired wisdom and understanding, and was smitten with love for the former, and constrained by the cords of the latter, and that she intended to go and learn both from Solomon. Her people answered, "Lady, wisdom is not lacking in

13-2

thee, and it is because you are wise that you love wisdom. As far as we are concerned, if you go we will go too: if you stay here we will stay also. We will die with thee and will live with thee." Thereupon Tamrīn made ready her caravan which consisted of 797 camels, and countless mules and asses, and the queen set out on her journey with great pomp and majesty, and an enormous baggage train.

When she arrived in Jerusalem Solomon welcomed her cordially, paid her great honours, and gave her apartments in his palace. His cooks supplied her and her suite with food both morning and evening, and sent her wine, honey and sweetmeats from his own table. A company of 25 singing men and 25 singing maidens provided, presumably, with harps of various kinds, pipes, castanets, cymbals and tambourines, waited upon her to discourse sweet music to her day by day. Solomon paid her visits, which pleased him, and she returned his visits and was delighted with the courtesy of his behaviour towards her, and his wisdom, and judgment, and sweet voice, and his eloquent and fluent speech. "Everything that he spake was perfect," and she thanked God Who had made her to tread on the threshold of his gate, and to hear his voice. When she went to inspect the building of the House of God she noted that he set out the measurements for the builders, and estimated the weight of material required, and showed the carpenters how to use hammer, drill and chisel, and the masons how to use the square, and the circle-measure, and the cubit rule; and she learned later that he knew the languages of beasts and birds, and that he possessed Words-of-power which compelled the spirits and the devils to appear and to do his will. This great wisdom God gave him because he had not asked for fame, or riches, or triumph in battle, but wisdom. Solomon and Makeda conversed long and frequently, and the chief burden of every discourse of his was the beauty of wisdom. His words sank into her heart, and at length she consulted him about her religion. She admitted that she was a Sun-worshipper, though others adored stones, trees, and graven images, and she said that she had heard of the God of Israel, and the Ark of the Covenant and the "Tablet" of Moses the Prophet. When Solomon had explained to her the might and power of God the Creator, the God of Israel, the queen abandoned

the worship of the Sun, and became a follower of the One True God, the Creator of the heavens and the earth.

Mākědā passed six months in Jerusalem and visited Solomon and was visited by him at frequent intervals, and her knowledge of the Religion of Israel increased greatly. At the end of this time she sent a message to the king telling him that she wished to rcturn to her own country, though, she said, she would rather remain in Jerusalem to receive further instruction in the acquisition of wisdom. When Solomon received her message, he pondered deeply in his heart, and he conceived the idea of marrying Makeda, whom he considered to be "a woman of splendid beauty." In answer to the queen's message Solomon asked her if she really intended to leave Jerusalem without seeing the manner of his life in his palace, and he invited her to come and dwell with him for a season so that he might complete her instruction in wisdom. The queen accepted his invitation and removed to his house, and a place was specially prepared for her from which she could watch the great banquet which he had arranged to hold in her honour; she could see everything and not be seen. The chamber in which she sat was decorated with precious stones, costly carpets covered the floor, purple hangings covered the walls, and the air was redolent with the perfumes of oil of myrrh and cassia, which were sprinkled about, and with the scent of aromatic powders which were being burnt in vessels placed in the room. In this fragrant chamber she was served with a sumptuous meal, and she ate freely of the highly-seasoned dishes which were set before her, and drank her fill of spiced wine. Solomon intended that both the peppery meats and the spiced wine with its sub-acid flavour should both increase her appetite and make her thirsty, and they had this effect. When the royal banquet was ended Solomon came to the queen, and said to her, "Take thou thine ease here for love's sake until daybreak." And she replied, "Swear to me by thy God, the God of Israel, that thou wilt not take me by force. For if I, a maiden, be seduced, I should travel on my journey [back] in sorrow, and affliction, and tribulation." Solomon said, "I swear unto thee that I will not take thee by force, but thou must swear unto me that thou wilt not take by force anything that is in my house." And the queen laughed and said unto him, "Why being a wise

man dost thou speak as a fool? Thinkest thou that I shall steal anything, or carry off out of the house of the king, anything that the king hath not given unto me? Do not imagine that I have come hither through love of riches. Moreover, my own kingdom is as wealthy as thine, and there is nothing which I wish for that I lack. Assuredly I have come only in quest of thy wisdom." And Solomon said to her, "As thou wouldest make me swear, swear thou also to me, for swearing is meet for both [of us], so that neither of us may be unjustly treated. And if thou wilt not make me swear I will not make thee swear." And the queen said unto him, "Swear to me that thou wilt not take me by force, and I on my part will swear not to take by force thy possessions"; and he swore to her and made her swear.

Then the servants prepared a bed for Solomon on one side of that chamber, and a bed for the queen on the other. And Solomon told a man servant to wash the stand that held the water pots, and to set in it a vessel full of water whilst the queen was watching, and having done this to close the doors of the chamber and go to bed. This order was given to the manservant presumably in the Hebrew tongue, which the queen did not understand, and when it was carried out the young man went to bed. And the king went up to his bed and the queen to hers. The chamber was lighted by "shining pearls" which were set in the roof, and by their light, which was as bright as that of the sun, moon, and stars, Solomon watched the queen, who had dropped off into a light slumber. Presently Mākedā woke up and found that her lips and mouth and throat were dry, and that owing to the peppery food and wine of which she had partaken, her throat was parched, and she was exceedingly thirsty. Though she smacked her lips together and moved her tongue about, no moisture came to her mouth, and she determined to get up and drink water from the vessel which she had seen the young man place filled on the stand. For a time she lay watching Solomon carefully, and having made up her mind that he was asleep, she rose up silently and, making no sound with her feet, crossed the chamber to the door, and going to the water stand, took the vessel in her hand to drink from it. Now Solomon had not been asleep, and when he saw the queen go to the water pot, he leaped up, and seized the hand with which she was lifting the vessel to her lips and stopped her from drinking. And he said to her, "Why hast thou broken thy oath that thou wouldest not take by force anything that is in my house?" And being afraid she replied, "Is the oath broken by my drinking water?" And the king said, "Is there anything that thou hast seen under the heavens that is of more value than water?" And the queen said, "I have sinned against myself and thou art released from [thy] oath; but let me drink water for the sake of my thirst." And Solomon said, "Am I truly released from the oath which thou didst make me swear?" And the queen replied, "Be released from thy oath, only let me drink water." And he permitted her to drink water, and after she had drunk water, he worked his will with her, and they slept together.

After his union with Māķēdā Solomon had a dream in which he saw a brilliant sun come down from heaven in great splendour and tarry over Israel, and then it passed to Ethiopia over which it shone with still greater splendour; then he woke up and was greatly troubled in mind. And he marvelled as he looked on the queen, for she was vigorous in strength, and her form was beautiful, and she was a virgin undefiled; for she had reigned for six years in Sābā, and notwithstanding her gracious attraction, and her splendid form, had preserved her body pure. At length the queen said, "Dismiss me, and let me depart to my own country." And Solomon gave her rich gifts, and gorgeous apparel, and six thousand camels and wagons for traversing the desert, and a ship to sail on the sea, and a vessel "wherein one could traverse the air," which Solomon had made by the wisdom which God had given unto him. And he set her on her way with great pomp and ceremony, and taking her aside he gave her the ring that was on his little finger, saying, "Take [this] so that thou mayest not forget me. And if it happen that I obtain seed from thee, this ring shall be a sign of it, and if it be a man child he shall come to me. And the peace of God be with thee.....worship God with all thy heart and soul.....and may God be with thee. Go in peace." So Māķēdā went on her way, and when she came to Bālā Zadīsārevā, the pains of child birth seized her and she brought forth a man child nine months and five days after she left Solomon. When the days of her purification were ended she came to her own country with great pomp and ceremony, amid general rejoicings. To her nobles she gave gifts of gold and silver, and purple and hyacinthine robes of honour. She administered her country with wisdom, and God made her kingdom strong. Her son by Solomon grew and flourished, and she called him Bayna Lehkem, *i.e.* Ibn al-Hakīm or "son of the wise man." (See Budge, *Queen of Sheba*, pp. 19-38.) The mention of the gift of a ship by Solomon suggests that the queen would have to cross the sea on returning to her own country, and that her native land of Sābā was on the western and not eastern coast of the Red Sea.

In the History of the Kings of Dabra Yohannes (published by Conti Rossini in Ricordi di un soggiorno in Eritrea, Asmara, 1903) we have the following: Saul reigned 40 years, David reigned 40 years. David begot Solomon, Solomon reigned 40 years. The Queen of the South [was] the daughter of 'Agābos honn. The Queen of the South with her father and the Blessed Ones slew 'Arwe Medr ACE: TC:, and after he died she went to Solomon the king. And he said to her, "Whence comest thou?" And she answered and said, "I am from the country of Ethiopia," And after she had spoken to him he showed her all the Ten Laws of the Kingdom. And he gave her strong meat and drink. And Solomon slept. And there was water which he had set out there in his wisdom, and as he woke up from his sleep, the queen was pouring out some of that water into her bowl so that she might drink. And Solomon seized her hand and said to her, "Was there not an oath between us? I swore not to approach thy vessel, and thou didst swear not to approach mine." And she said to him, "Let me alone. After I have drunk thou canst fulfil thy desire." Solomon begot 'Ebna Hakim by the Queen of Sheba, 'Ebna Hakim was born in the Hamasen Month?. His royal name was Menilek FLAN:. He reigned 15 years. [The place where he was born is pointed out near the village of Addi-Shmagali, a few hours northwest of Asmara. R. Sundström in a letter to Littmann,]

Such is the story of the journey of Mākedā to Jerusalem as told in the KEBRA NAGAST, but other versions are widespread in Abyssinia, and among them as worthy of special mention is the account which the Rev. R. Sundström, of the Swedish Mission in the Colonia Eritrea, sent to Littmann who published it in his

Bibliotheca Abessinica, I. Leyden, 1904. This version of the legend was heard by a man of the Bet-Dyuk, a Tigray tribe, at Aksūm, and was written down at Gheleb by an evangelist of the Swedish Mission. An Arabic version of the legend was printed by Bezold (Kebra Nagast, Munich, 1905), and a French paraphrase of it was given by Amélineau (Contes et Romans, Paris, 1888, tom. I. p. 144 ff.), and an English translation of Bezold's text in Budge, Queen of Sheba, p. xxxix. According to Sundström's text, the mother of Solomon's son was called 'Etyō 'Azēb, i.e. "Queen of the South," and she was a native of Tigray, where the people worshipped a Serpent, to whom each man in turn gave his eldest daughter and 300 litres of mead and 300 litres of milk. When 'Etyo 'Azeb was tied up to a tree waiting for the dragon to come to devour her, some saints appeared, and having found out where the Serpent was, they went and attacked him, and smote him with the Cross and killed him. Whilst they were doing this a drop of the Serpent's blood fell on her heel, which immediately became an ass's heel. The saints set her free and told her to go back to her village. When she arrived there the people drove her away, and she went and passed the night in a tree. She went back the next day and when she persuaded the people to follow her and had shown them the dead serpent, they made her their queen. Soon after this she heard that King Solomon in Jerusalem cured every one with a disease who came to him, and she determined to go to him in order to get rid of her ass's heel.

She and her minister, a girl, dressed their hair like a man's and set out for Jerusalem. When the queen came to the king's door her foot became as it was before. When they entered the presence the king ordered bread, meat and mead to be brought, but as they ate little the king suspected they were women. In the evening he ordered beds to be made for them both in his chamber, and he hung a skin of honey with a hole in it over a bowl so that it might run down into it. The king slept with his eyes half open, and when he was awake he shut them. When his eyes were shut the women said, "Now he is asleep," and they got up and began to lick the honey from the bowl. Then the king knew they were women, and he got up and took them and slept with them both. This done, he gave each a staff of silver and a ring, saying, "If it be a girl let her take this staff and come to me; if it be a boy let him take this ring and come to me." The queen bought a mirror, and both returned to Tigray with child, and each gave birth to a son.

When the boys were grown up the queen gave her son the mirror, and told him that his father was like him, and that when he went to Jerusalem the king would set one of his subjects on his throne and hide himself; and she warned him not to salute the man he would see on the throne. Both boys went to Jerusalem, and when they arrived at the palace Solomon said, "If they are my sons let them wait"; and he kept himself from them for three years. At the end of this time he seated one of his subjects on his throne, and having dressed himself in rags hid himself in a stable. When the boys were brought into the throne room, the queen's son made no movement, for he knew from his mirror that the man was not Solomon, but the other boy saluted him that sat on the throne. Solomon peeped out of the stable, and the queen's son catching sight of him he went up to him and saluted him. Then Solomon said, "My true son! The other is also my son, but he is a fool." Solomon associated the queen's son with him in ruling the kingdom, and the people complained, and asked him to send Menyelek back whence he came. The king said, "He is my eldest son, let your eldest sons join him, and let them all go to Ethiopia together"; to this they agreed.

Now there were two Arks in Jerusalem, the Ark of Michael and the Ark of Mary, and Solomon told Menyelek to take the Ark of Michael and depart. But Menyelek exchanged the covers on the two Arks, and taking the cover of Michael and the Ark of Mary he and his companions set out for Ethiopia. When Solomon found out the deceit which his son had practised, he sent messengers ordering him to give back the Ark of Mary; but Menyelek refused to do so, and continued his journey. At Kazh Kör the deacon who was carrying the Ark, Gabra Heywat, died, and the Ark would not allow itself to be moved until he was buried canonically. At length they reached Tigray and came to Aksūm, where the Devil was building a house in which to fight God. The party arrived just at the moment when he had raised a huge stone upright, but when they told him that Mary had come he ran away leaving the stone standing where it was. Then they built a church to Mary with the stones that the Devil had collected; the big stone is to be seen at Aksūm to this day. The stone here referred to is of course one of the well-known "obelisks" of Aksūm which have been described by Bruce, Bent, Littmann and many other travellers.

The Kur'an, in the Surah on the Ant, tells the story of how the Queen of Sheba was converted to Islām. The existence of the queen was first made known to Solomon by the lapwing, who reported to him that she and her people were Sun-worshippers. Muslim writers call her Balkis, and make her the daughter of Al-Hudhād ibn Sharhabil, or Sharabil ibn Mālik, and a descendant of Yārab ibn Kahtān; she is said to have been the twenty-second ruler of Yaman. Solomon sent a letter to Balkis by the lapwing, and the bird dropped it into her bosom when her army was gathered about her. The letter was scented with musk and sealed with the king's famous seal. In it he ordered her not to fight against him, but to surrender herself and her people to him, i.e. to embrace Islam. The queen decided to send gifts to him, and despatched to him 500 men slaves, 500 women slaves, 500 bricks of gold, a gold crown set with pearls, and large quantities of musk, amber, ctc. The boys who went with the gifts she dressed as girls and the girls as boys, and they carried to Solomon an undrilled pearl, and an onyx with a crooked hole in it. Solomon received Balkis in a courtyard surrounded by a wall built of gold and silver bricks, and when she entered it she saw there her throne which she had locked up in a strong fort guarded by soldiers. Solomon's Wazīr Asaf had pronounced the ineffable name of God, and had thus brought the throne from Sābā in the twinkling of an eye. When the queen went into the palace she had to pass over a glass floor laid over running water in which fish were swimming: thinking that she would have to step into the water she raised her robe, and so discovered her hairy ass's foot, which however Solomon had already seen in his magic mirror. When the queen saw Solomon and his splendour she said, "I resign myself unto God. the Lord of all creatures." Solomon wished to marry her, but on thinking of her ass's leg he hesitated, and it is doubtful if he did so even after the devils by means of a magic depilatory had removed

all the hair from her leg. See the translations of the Kur'ān by Sale, Wherry and Rodwell.

#### THE ABYSSINIAN KING LISTS

The line of kings who were descended from Solomon and his son by the Queen of Sheba was broken about A.D. 950, and for about 300 years the throne was occupied by the Zāgwē. After the restoration of the Solomonic line about the middle of the 13th century, great literary activity prevailed in Abyssinia, and during the 14th century the chronologers and scribes compiled histories of their country to which they prefixed lists of its kings from Adam downwards. Their sources of information are unknown to us, but though their King Lists bear evidence that many parts of them were based upon legend and tradition, other parts suggest that the scribes had access to chronological and historical documents of some kind. It is probable that such documents were written in Coptic or Arabic, and were brought into Abyssinia by the monks who fled from Egypt and Nubia before the Arabs, and sought asylum in Abyssinia. The Ethiopic MSS. in London, Paris and Oxford contain several lists of kings, and an examination of these shows that the Abyssinians never possessed an authoritative and complete King List. Some lists give the names of the kings beginning with Adam and ending with the kings who were reigning when they were written. Others begin with David, king of Israel, and end with reigning kings; and these make David's grandson, 'Ebna Hakim, the first king of Aksum. In both classes many variant spellings of names occur, and the order and numbers of the kings are rarely the same. Both classes of King Lists make it clear that in the 13th and 14th centuries the chronographers of Abyssinia did not know how many kings had reigned over their country, or the exact order of their succession. The kings who reigned over Abyssinia from the time of Mākĕdā, the Queen of Sheba, to the present time may be divided into five groups, or if we consider Adam to be the first king of the country, six.

I. The kings who reigned from Adam (B.C. 5500, when the world was created) to 'Ébna Hakīm, or to give him his throne name Menyelek I, about B.C. 950.

II. The kings who reigned from Menyelek I to Bāzēn, or Tāzēn, in the 8th year of whose reign Christ was boin.

III. The kings who reigned from Bāzen to 'Abrehā, who died about A.D. 356 (?).

IV. The kings who reigned from 'Abrehā to the time of the break in the Solomonic line, about A.D. 950.

V. The Zāgwē kings, who reigned from about A.D. 950 to A.D. 1260.

VI. The kings who reigned after the Zāgwē to the present time.

Some chroniclers have declined to regard the Zāgwē rulers of Abyssinia as kings, and in consequence have omitted them from the King Lists which they compiled.

The first Europeans to publish lists of the kings of Abyssinia were Marianus Victor and Tellez, who flourished in the 17th century; the list of the former contained about 132 names, and that of the latter 99 names. Tellez laughed at the list of Marianus, which included the names of the Zāgwē kings, and the names of some others which were wanting in his own list, and Ludolf (*Hist. Aeth.* II. 5. 2) was justified in censuring Tellez for excluding the Zāgwē from his list.

The next European to publish a list of Abyssinian kings was Bruce, who spent much time, trouble and money in acquiring the splendid Ethiopic MSS., now Nos. XXV—XXXII in the Bodleian Library, Oxford. His list is based chiefly on the information which he derived from native scribes, but he had no belief in its authenticity or completeness, and from his remarks in his *Travels* (II. 118 f.) it seems that he regarded the list he gave and all the others which he saw as wholly untrustworthy. In 1809–10 Henry Salt compiled a list of kings in much the same way as Bruce had done, and printed it in his *Voyage to Abyssinia*, London, 1814. According to the lists of Bruce and Salt the kings of the first group of kings of the Solomonic line were:

	BRUCE	Years	SALT	Years
I	Menilek, or David I	4	I Menilek, or Ibn Hakim	29
2	Hendedya, or		2 Za Hendedya	I
	Zagdur	I	*	
3	Awida	II	3 Awda	11
			205	

BRUCE	Years	SALT	Years
4 Aufyi	3	4 Za Awsyu	3
5 Sawé	31	5 Za Tsawe	3. IO m.
6 Gefaya	15	6 Za Gesyu	🛃 a day
7 Katar	15	7 Za Maute	8.4m.
8 Mouta	20	8 Za Bahse	9
9 Bahas	9	9 Kāwuda	2
10 Kawida	2	10 Kanazi	10
11 Kanata	10	11 Haduna	9
12 Katzina	9	12 Za-Wasih	I
13 Wazeha	I	13 Zah-dir	2
14 Hazer	2	14 Za Awzena	I
15 Kalas	б	15 Za Ber-was	29
16 Solaya	ιб	16 Za Mahasi	r
17 Falaya	26	17 Zabaesi Bazen	ıб
18 Aglebu	3	In the 8th year c	of his
19 Asisena	I	reign Christ was i	born.
20 Brus	29		
21 Mohesa	I		
22 Bazen	16		
22 kings reigned 2	31 ( <i>sic</i> )	17 kings reigned 135	years
years.		Io months and $\frac{1}{2}$ a	day.

Bruce and Salt derived the names in these lists from a List of the Kings of Aksūm similar to that given in Brit. Mus. MS. Oriental No. 821, fol. 28 b, which is as follows:

			Years
I	'Ebna 'Ĕl-Ḥakīm	ዕብን፣ አልሐኪም ፡	24
2	Za Handadyū	ዘሐንደድዩ፡	8
3	Za 'Āweda	ዘዓው.ይ፣	11
4	Za 'Awesyō	ዘአውስዮ፣	3
5	Za Şawĕ'	ዘጸሙዕ፣	31
б	Za Gasyō	ዘንስዮ፣እስከ፣ቅትር፣	🛓 a day
7	Za Mawat	ዝመወጥ፣	20. I m.
8	Za Baḥas	ዘበሐስ፣	9
9	Za Tāwedā	ዘታውጓ፣	2
10	Za Ķanaz	ዘቀንዝ፡	10
11	Za Hadēnā	ዘሐይና፣	9
12	Za Wan <u>h</u> ā	H0331	I
		206	

		Years
13 Za Hadēnā	ከሐይና፣	2
14 Za Kal'ākū	ዘክልዓኩ።	6
15 Za Satyō	ዘስትዮ፣	16
16 Za Fīlyā	наази	26
17 Za 'Aglebū	ዘአንልቡ፣	3
18 Za 'Awsīnā	ዘአውሲና፣	I
19 Za Birwās	ዘቢርዋስ፡	29
20 Za Māhelē	ዘማህሌ፣	I
21 Za B'esī Bāzēn	ዘብእሲ። በዜን።	іб

22 kings reigned 228 years I month and  $\frac{1}{2}$  a day.

But between the first year of Menyelek's reign to the birth of Christ is a period of about 950 years, during which at least 62 kings, each reigning on an average 15 years, must have reigned. Therefore each list only contains a selection of king's names, a fact which suggests either that the scribes did not know the names of the other kings, or that they wilfully omitted to chronicle them. Since the time of Bruce and Salt good authoritative lists of the kings of this period have become available, and from among these the following names are derived. The list A is taken from Brit. Mus. MS. Oriental No. 821, fol. 36*a*, and the list B from the *History of the Kings of Dabra Yāḥanes*, edited by Conti Rossini (*Ricordi*, Asmara, 1903).

	х.
4	r

I 'Ĕbna Hakīm Anh: Ah.?

- 2 Tomās font:
- 3 Zagdūr HILC:
- 4 'Aksūmāy hnh-76-
- 5 'Awsāyō **አውሳዮ**፡
- 6 Tahawāsyā thens:
- 7 'Abrālyūs hakafa:
- 8 Warada Dahāy OLL: OHL:
- 9 Handadyō M7 C. P.

В

- I Menilek **\$2An**: reigned 15 years
- 2 Tomāy **499**, or 'Ab-Rákīd **hn: 4h.£**; reigned 15 years
- 3 Zagdūru H75,4:
- 4 'Aksūmāy hnh org:
- 5 'Awsābyōs ho-hnp-h:
- 6 Handar M7 gC:
- 7 Tā'āsyā **"hhis**"
- 8 Walda Mehrat ወልይ፡ ምሕረተ፡
- 9 Warada Dahāy OLL: O.h.C.

#### A

10 Warada Nagāsha @2, 1, 7 Ti

- 11 'Awesyā **አመ-ስያ**፡
- 12 'Elālyon ዀላሌዮን፡
- 13 Tomās Dahay & Miode
- 14 Basyo Anr.
- 15 'Awetet horr:
- 16 Zawārī Nebrat HP6: 7.n.27:
- 17 Safāy Ni-C.
- 18 Ramhay 49 de:
- 19 Handū 13.
- 20 Safēlyā ALAS:
- 21 Aglebēl kala:
- 22 Bawāwel **NPO-A:**
- 23 Bawaris Amen:
- 24 Mahasē mhis:
- 25 Nālkē SAL
- 26 Tāzēn 78.7:
  - In the 8th year of his reign Christ was born.

13 Abreha and Atzbeha

- B
- 10 'Asānyā አሳንያ:
- 11 Ilalyos A.AAPh
- 12 Tomā Seyon #7:893:
- 13 Bā'os Akh:
- 14 'Awesiet ho-hTT:
- 15 Zawārē Nebrat HP6: 3127:
- 16 Safāy nr.
- 17 Ramhay 47 78.
- 18 Safalyā na s
- 19 'Engeleb 332A11:
- 20 Gawras 70-Lh.
- 21 Bawel ADA:
- 22 Henden ABC7:
- 23 Mahasi Maha.
- 24 Lākā 11:
- 25 Bazen AH.7:

In the 8th year of his reign Christ was born.

THE KINGS FROM BÁZĒN TO 'ABREHĀ (FROM THE NATIVITY TO B.C. 333)

BRUCE'S LIST (Travels, II. 141) = LIST IN BRIT. MUS. MS. OR. 821 1 Bāzēn I Tāzēn (sic) +117: 2 Tzenaf Segued 2 Senfa 'Ar'ad & 76. ACDE . 3 Bāher [A]sgad AAC: hore: 3 Garima Asferi 4 Saraada 4 Germā 'Asfarē 7C7: Kil6.6: 5 Tzion 5 Sharguāy *wC***?***C*: 6 Sargai 6 Zar'ay IIChe: 7 Bagamai 7 Sabe' 'Asgad Ank: kh7g. 8 Jan Segued 8 Seyon Geza RP3: 71: 9 Tzion Heges 9 'Agdur h92 C. 10 Moal Genha 10 Senfa 'Ar'ad X74. ACOC: 11 Saif Araad II 'Abrehā and 'Asbeha Anc?: ወአጽብሐי 12 Agedar

208

The TARIK published by Conti Rossini gives the following variant:

- I Bāzēn ALZ:
- 2 Germā Sõr **9C9:** whose throne name was Kālēb **h&A:**
- 3 Sharguāy ሥርጓይ፡
- 4 Zarāy H&B:
- 5 Seyön Gezā XP-7: 7H:

SALT'S LIST (Voyage, p. 401)

```
6 Sabe' 'Asgad ሰብለ፡ አስግድ።
```

- 7 'Ahendīr ħħንዲC:
- 8 Tāzēr JHC: whose throne name was Sayfa 'Ar'ad ħL.: hChC::
- 9 'Abrehā and 'Aşbeha

LIST IN BRIT. MUS. OR. 821, fol. 28 b

p. 401)	101, 200	
Years		Years
26	1 Za Sartu HACM-:	2б
10	2 Za L'as ዘለአስ።	ю
6	3 ZaMüseneh Har. h3A:	6
9	4 [Za] Shetet [H]/"TT:	9
10. бm.	5 Za 'Adgasā Hkg.74:	16 <b>. 6m.</b>
6т.	6 Za 'Agābos ዘአ,ጋቦስ፡	бm.
6	7 Za Malik HopA.n.	4 (?)
13	8 Za Haklī HAPA.	13
10	9 Za Demāķē <b>HC.A.</b>	ю
2	10 Za 'Awtet HAD-TT:	2
30		
	<i>ካ</i> ው-የነ፡	30
a 40	12 Bezțā and Zemārē	
	<b>ብዝጣ፡ወዝማሬ፡</b> 20	[each?]
I	13 Za Gafalī HILA.	I
4	14 Za Be'sī Sark HANA.	
	ሰርቅ፡	4
76	15 Za Ela-Azgwāgwā	
		76
21	16 [Za] Ela-Herkā[H]ħA:	
	ሕርካ፣	21
	Years 26 10 6 9 10.6m. 6 13 10 2 30 a 40 I 4 76	Years         26       I Za Sartu HİCM:         10       2 Za L'as HAAA:         6       3 Za Müsēneh Hm·h?h:         9       4 [Za] Shetet [H], "TT:         9       4 [Za] Shetet [H], "TT:         10.6m.       5 Za 'Adgasā HAR.'A:         6       7 Za 'Adgasā HAR.'A:         6       7 Za Malīk HmA.N:         13       8 Za Haķlī H.HAA.:         10       9 Za Demāhē HR.'A.:         30       11 Za El-'Āwedā HAA:         40       12 Beztā and Zemārē         11       13 Za Gafalī H7.'A.         4       14 Za Be'sī Sark H.'IAA.:         4       14 Za Be'sī Sark H.'IAA.:         76       15 Za Ela-Azgwāgwā

SALT'S LIST (Voyage, (continued)	p. 401)	LIST IN BRIT. MUS. OR. 821, fol. 28 b (continued)	
	Years	Years	s
17 Za Baesi tsawera	I	17 Za Be'sī Ṣāwēzā <b>川们</b> <b>冼九:98H:</b> 1	
18 Za Wakena	2 days	18 Za Waknā Honr: 2 day	7S
19 Za Hadus	4m.	19 Za Hadāwesā HAA	
	•	ውሳ። 2n	n.
20 El Segel	2	20 Za Ela-Sagal HAA:	
		ሰገል። 3	
21 El Asfeh	14	21 Za Ela 'Asfehā IIAA:	
21 151 1151011	14	<b>አስፍሓ</b> 10	
on El Terreto		22 Za Ela Șegāb HAA:	
22 El Tsegaba	23	01-0.	
		-	
23 El Semera	3	23 Za Ela Samrā HAA:	
		ሰምራ። 3	
24 El Abreha or		24 Za Ela 16	
Aizana and	26.6т.		
25 El Atzbeha		25 Za Ela Eskendī IIAA:	
or Saizana J		<b>እስከንዲ</b> ፡ 36	
26 El Aiba	ιб	26 Za Ela Şaham IIAA:	
		<b>ጽሐም።</b> 9	
27 El Iskandi	36	27 Za Ela Sãn HAA: 17: 13	
28 El Tshemo	9	28 Za Ela 'Aygā IIAA:	
	Ţ	<b>አይጋ፡</b> 18	
29 El San	13	29 Za Ela 'Amīdā <b>IIAA:</b>	
		<b>አሚዳ፡</b> 30.8r	n.
30 El Aiga	18	30 Za Ela 'Aḥyawā #ħħ:	
20 DI 11184	10	<u>ነጎ በጠ.</u>	
31 El Ameda	40, 8m.	31 Za Ela HAA:	
J	4-1-1-1-1	'Arbeha AC.A.	
an El Abianno	•	26.6	n.
32 El Ahiawya	3	32 Za Ela ( 0/K 20.01	
		'Asbehal nh:	
		whose mother was	
		'Eguālā 'Anbasā	
		<u>አ</u> ንሳ፣አንበሳ፣	
		210	

THE KINGS FROM 'ABREHA TO DELNA'AD (A.D. 333-960) Bruce (Travels, II. 141) and Salt (Voyage, p. 427) give the following lists: BRUCE SALT r Asfeha I Ameda 2 Tazena 2 Arphad 3 Caleb 3 Amzi 4 Guebra Mascal 4 Araad 5 Constantinus 6 Wusen Segued 5 Saladoba 7 Fré Sennai 6 Alamida 8 Adreraz 9 Akul Woodem 7 Tezhana 10 Grim Sofer 8 Caleb (A.D. 522) 11 Zergāz 9 Guebra Maskal 12 Degna Michael 13 Bakr-Akla 10 Constantine 14 Gouma IT Bazzer 15 Asgoungum 12 Azbeha 16 Let-um 17 Thala-tum 13 Armaha 18 Woddo Gúsh 14 Jan Asfeha 10 Izoor 15 Jan Segued 20 Didum 16 Fere Sanai 21 Woodm asfar 22 Armah 17 Aderaaz 23 Degna Jan 18 Aizor 24 Ambasa Woodim 25 Dilnaad 19 Del Naad (A.D. 960)

The first of the following list (A) is taken from Brit. Mus. MS. Or. 821, and agrees substantially with that given in the Chronicle published by Basset (*Études*, p. 97 f.), and the second from the TARIK published by Conti Rossini.

A	В	
'Abrehā <b>አብርሃ</b> :	'Aşbeha <b>አጽብሐ</b> ፡	
'Asfeh <b>አስፍሕ</b> ፡	'Asfeh አስፍሐ፡	
'Arfed hcf.c.	'Arfäsked AC4-nhe:	

211

14-2

#### A

'Amsē **አምሴ**፡ Saladobā AABA 'Al-'Āmēdā አልዓሚዳ፡ Tāzēnā ナルイ・ Kālēh **hh-fi**: Gabra Maskal 796: mhta: Kuostantinos thom 30.50 Wasan Sagad Ø17:172: Ferē Shanāv & G: wSg: 'Adre'az he Chili Akla Wedem hnh: o.g. ?: Germā Safar 9C9:04C: Zergāz HCJHI Degnā Mikāči 2.75: 2hh.A. Baher Ikla AAC: KhA. Güm 7.9": 'Asguomgum hhppppp Letem ATT: Talatem 1179: Oda Sasa 99: 11: 'Ayzūr heltci Dedem R.R.T. Wededem O.C.P.T. Wedem 'Asfarē ውድም፣ አስፈሬ፣ Armah ACMA: Degna Jan 2.75:763: 'Anbasa Wedem አንበስ፣ @.e.9" : Delna'ad L'ATAC:

B 'Amse አምሌ፡ 'Aladeb hoen 'Almēdā **AAB**: Tazēna **MG** Kālēb han 40 vears Gabra Maskal 7-02: mhta: 40 years Yeshak Enho (Constantine) Ferē Shanāya F&: PFB: Wasan Sagad **DAT: 172:** Degnā Mikāēl 275: 2hha: Derāz EGAI: Degzan Enlin Germā Sor 7C7: 0C: 'Akāla Wedem hhn: ..... Bahra 'Ekala Ahk : " hh. Gum 79: 'Ashāgūm hur??? Latem ATT: Talātem 117: 'Adhsha he in . 'Ayzūr hell'C: reigned 1 a day 'Awdamdem hogener: Wedem Masfere D. g. mit F61

'Armāḥ **አርማሕ፡** Degjān **ድግዦን፡** 'Anbasā Wedem **አንበሳ፡ ውድም**፡

Delnā'ād **£A59£**: he reigned. 40 years

#### THE ZĂGWĒ

About the middle of the 10th century, whilst Delna'ad was reigning, a religious revolution broke out in Abyssinia, with farreaching consequences. The authors of the revolution were the Falāshas, who were of Jewish origin and practised Judaism, and the Zāgwē, a tribe or section of the Agāws, who were Christians. The Abyssinian Chronicles make no mention of any revolution, but the King Lists say that after Delna'ad, the kingdom passed to "another people who were not of the tribe of Israel" MAA: ሕዝብ : እለ : ኢኮን : እምንንደ : እስራኤል :. These successors of Delna'ad are everywhere in the Chronicles called "Zāgwē," or "Zāgwā," and modern historians have written the most strange and contradictory things about them. The traditions recorded by Bruce (Travels, II. p. 167) state that the leader of the revolution was a princess called Judith (some say Esther, and the natives called her 'Esat **hit:** *i.e.* "Fire"), who was the wife of the governor of the district of Bugna near Lāstā. She determined to overthrow the Christian Religion, and with it Delna'ad, who was descended from the Oueen of Sheba and King Solomon, and to set her son on the throne instead of Delna'ad who was then an infant. She caused her emissaries to take the guardians of the rock of Damo, where the royal princes were kept shut up, by surprise, and it is said that she murdered 400 of them. Some loyal subjects took the child Delna'ad, the only survivor of his race, to Shoa, where he was received kindly and taken under the protection of the principal chiefs of that province. Judith seized the throne and reigned for 40 years, during which time she laid waste Aksum, and covered the whole country with the ruins of churches and monasteries. The Abyssinians agree that the whole period of her 1 eign was "one scene of murder, violence and oppression." On the death of Judith the throne passed to her descendants, and these were kinsmen of the group of kings who succeeded them, and were members of a noble family of Lāstā. Among the last named were Christian kings like Lālībalā, whose name is, and always has been, held in great veneration throughout the country, but they were not of the race of Solomon, and the Abyssinian Annals do not include them among the rightful kings of the country. The Chronicles say the

Zāgwē kings were eleven in number, but they omit any mention of Judith, and that their rule lasted for a period of 354 years. Bruce was so much troubled by the difference in the characters and deeds of earlier and later Zāgwē kings that he divided them into two groups, one containing five Jewish, or pagan kings, the descendants of Judith, and the other six Christian kings, from a noble family of Lāstā. As eleven kings are said to have reigned 354 years, the average length of each king's reign was a little over 32 years, which is far too high. But the whole period of the Zāgwē is, as Bruce said, "involved in darkness."

Such is the story of Queen Judith and her evil deeds which Bruce was told by the Abyssinians towards the close of the 18th century. He had doubts about its authenticity, but he accepted it on the whole. His belief was not influenced by what European authors might say or had said about it, for they could have had no other authorities than those which he had seen; therefore any difference between their version and his must be the "fruit of idle imagination, and ill-founded conjectures of their own." Salt (Voyage, p. 472) recorded the existence of the woman Gudit who overthrew the reigning dynasty and destroyed Aksum, and subsequent writers were for many years content to follow Bruce and Salt. De Castro (Nella Terra dei Negus, I. p. 100) thinks that Gudit (Giuditta) overthrew the Aksūmite dynasty, and formed a new kingdom, probably Jewish, in Lästä. And Morié (Histoire, II. p. 181) states boldly that she was a Falasha or Jewish queen, and that she and her daughter Judith II formed the Falāsha Dynasty which lasted from 937-977. Further, that she removed the seat of government to Lāstā, that she destroyed Aksūm, and that her "bloody persecutions of the Christians," and the supporters of the legitimate dynasty have stirred up all Abyssinia against her, Morié says that Judith II was called Terda'e Gabaz, but Mariano Vittorio only mentions one Judith, and it is to her that he gives the name Terda'e Gabaz.

We may now consider what evidence exists which would support or modify the above story. Renaudot translates (*Hist. Pat. Alex.*, Paris, 1713, p. 381) a passage from the work of an Arab writer who mentions a queen who ruled over Ethiopia in the 10th century. This passage is found in a letter which was sent by

the king of Abyssinia to George of Nubia, asking him to use his influence with Philotheus, Patriarch of Alexandria (981-1002), so that he might send an Abūna to his country, which had been without one for a long time. And the king goes on to speak of a queen who has invaded the country and is burning the towns and destroying the churches, and has driven the king from one place to another. For the Arabic text see Guidi, Giornale della Soc. Asiat. Italiana, tom. III. pp. 164-181. No name is given to this queen, but she is described as a queen who follows the Jewish religion din al-Yahūdīyah. The early readers of the Arabic text blundered because these two words were indistinctly written, and Yahūdīyah suggested to them the name Judith, which they proceeded to bestow upon the queen. Whether the queen was a Jewess or not cannot be verified, but she was certainly no Christian, for in another passage in the letter quoted by Conti Rossini (Sulla Dinastia Zague, Rome, 1897) the king says that he is afraid that the Christian Religion din Nasrāniyah will be rooted out and destroyed among them. From these two passages we may conclude that the queen was a pagan and that she was not called Judith. In answer to the king's demand for an Abūna the Patriarch sent one Daniel, and after the arrival of this ecclesiastic the Arabic text says that the "government of this woman came to an end." But Perruchon thinks (Vie de Lalibala, Paris, 1892, p. xii), and Rossini agrees with him (Sulla Dinastia Zague), that the words which Guidi emended into din al-Yahūdīyah should be read Bani al-Haghwiyah, and would translate "Queen of the sons of the Haghwivah," i.e. the original inhabitants of the country, or the Agaw. Rossini clinches the matter by pointing out that the word Haghwiyah would be correctly transcribed in Ethiopic letters by ?2: Hāgwā, and that the scribe confusing Y with H, i.e. Hā with Zā, wrote HJ: Zāgwā instead of Hāgwā. As for the name of the queen the Arabic text gives it as elis, i.e. "Eve." We are now pretty certain that the queen was called Eve, and that she was probably a pagan, and in the eyes of the king of Abyssinia a heretic, and that she belonged to the great Zāgwā tribe of the Agāw. If she had any religion at all it was almost certainly Jewish in character. Halévy points out that all the Zāgwē princes save one bore Christian names (Revue des Études Juives, 1889, p. 457).

Returning to Bruce's narrative (*Travels*, II. p. 173) we are told that whilst the Zāgwē were reigning at Lāstā the line of Solomon had been continued at Shoa from Delna'ad who had escaped the massacre of princes at Dāmō under Judith. Now one of the last Zāgwē kings was Na'akuetō La'ab, a just and peaceable prince, and the famous ascetic Takla Hāymānōt proposed to him that he should abdicate in favour of Yekuenō 'Amlāk, a prince of Shoa of the Solomonic line. The Zāgwē king agreed to the proposal and a treaty was drawn up to this effect with the following stipulations:

I. That Na'akuetō La'ab should resign in favour of Yekuenō 'Amlāk.

II. That in return estates in Lāstā were to be transferred to him and his heirs for ever; that his titles should be King of Lāstā and King of Zāgwē; that he should be free from tax, service, homage, and demands of all kinds, and his descendants likewise; that he should sit on a gold stool equal in size to that of the king of Abyssinia; that the globes of his flags and the points of the spears of his bodyguard should be of silver; and that he should have two silver kettledrums as marks of his sovereignty.

III. That one-third of the kingdom should be ceded absolutely to the Abūna for the maintenance of his state and dignity, and the support of the churches and clergy, monasteries and monks. The year when this arrangement was made was the first of the "Era of Separation."

IV. That no native Abyssinian should thereafter be chosen as Abūna, even though he was chosen by the Patriarch of the Copts and sent to Abyssinia from Cairo. If the man chosen was a foreigner he would have to become naturalized.

Wonderful to relate this treaty was faithfully observed for nearly 500 years, but it was broken in 1768 during the war of Begamder by Allo Fafil, who murdered treacherously the prince of the Zagwe. The gift of one-third of the country to the Abūna has been diminished from time to time under various pretexts of the kings.

A little light is thrown on the history of the period by the following extract from the TARIK of Dabra Lībānōs (ed. Rossini, p. 5): "Now Delna'ad was troubled by his daughter, because his faithful (or, believing) ones told him that she would seize his kingdom. And the king said, 'If she would seize my kingdom cast her

into the sea'; and they cast her into the sea placed in a wooden chest. And there was a young man, a servant of the king, of the men of the city of Hamāsēn; and that young man whose name was Takla Hāymānōt took out that maiden secretly (?). And he said to the king, 'O my Lord, swear to me that thou wilt fulfil for me my heart's desire'; and the king swore to Takla Hāymānōt that he would do what he wanted done. And after the king had sworn to him Takla Hāymānōt said to him, 'Give me thy daughter.' And the king was sorry both for the sake of his oath and because of that daughter, and he gave her to him with great difficulty (i.e. reluctance), and he set the young man over this city. And as Takla Hāymānōt was walking through the city over which he had been appointed, all the soldiers of the king followed him, for the king was angry and had given them orders to seize Takla Hāymānōt, and when they were unable to do so, the king himself went to fight with him. And Takla Hāymānōt killed Delnā'ād and seized the kingdom, and he took the kingdom of Israel.

Now the name of Takla Hāymānōt as king was 'Zawěgē.' And he begot three men children and one girl. The name of one boy was Janseyūm, of another Germāseyūm, of the third Gēmpāwedamō, and the name of the girl was Terde'ana Gabaz **TCC.'i:?INI:**. Takla Hāymānōt reigned 40 years, Janseyūm reigned 40 years, Germāseyūm reigned 40 years, Gēmpāwedamō reigned 40 years, Yemrehā reigned 40 years, Gabra Māryām reigned 40 years, Lālībalā reigned 40 years, Na'akuetō La'ab reigned 40 years, Yetbārak reigned 9 years. These are they who reigned righteously. The period during which these nine reigned was 343 **[I]DOF:** years. And Lālībalā said unto Maskal Kebrā his wife, 'Go thou to the country of Ḥamāsēn.' And she went, taking her child Tasfā Īyāsūs Waldā Dewabana'ad(?) to Yekuenō 'Amlāk. And the kingdom of Israel returned to Yekuenō 'Amlāk, who reigned 15 years."

According to this narrative the princess who conspired against Delna'ad was his own daughter whom, much against his will, he gave to one of his soldiers or servants called Takla Hāymānōt to wife. Takla Hāymānōt was not an Israelite, and he only obtained the kingdom after killing his father-in-law. The name of the princess he married is not given, but his daughter was called Terde'ana-Gabaz. As his royal name he adopted "Zawēgē," and

this became the name of his dynasty, which, however, only contained *nine* kings, and not eleven as the King Lists say. We may note that in one of the Paris MSS. (No. 64) the Zāgwē are said to have been *five* in number, and that the period of their rule began in 1145 or 1147, and ended in 1268 or 1270. The princess was a Christian and not a pagan like the alleged Judith, or Eve, and her descendants would probably have Christian sympathies, though their father was no Israelite. Her sons leigned and she undoubtedly helped to found a dynasty, if the story told above is to be believed. In it we have no mention of the burning of towns and churches, and the destruction of Aksūm, and nothing is said about a treaty between the last or last but one of the Zāgwē and Yekuenō 'Amlāk. Still both traditions are found in the Ethiopic manuscripts, and who is to say which of the two more nearly represents the truth?

Whilst the Zāgwē kings were reigning at Lāstā Delna'ad and his successors were reigning at Shoa; the names of the kings of the contemporaneous dynasties are as follows:

The ZAGWE	Kings at Shoa
(Bruce, Travels, II. p. 45)	(Basset, <i>Études</i> , p. 98)
PAGANS (?)	
Totadem	Mahbara Wedem <b>MUNL: w.g.T.</b>
Jan Shum	Agbēa Şeyōn
Garima Shum	Senfa 'Ar'ad & 74. ACAC'
Harbai	Nagāsha Zāiē 1,71146:
Marari	'Asfeh አስፍሕ
CHRISTIANS	
Tecla Haimanout	Yā'akōb <b>ያዕቶብ</b> ።
Kedus Harbé	Bahr 'Asgad AAC Khoe
Itibarek	'Edem 'Asgad አይም አስጋድ ፡
Lalibala	Yekūno 'Amlāk Bh-f : hm h:1
Imeranha Christos	•
Naacueto Laab	

<sup>1</sup> In the TARIK of Dabra Libanos we have 1 ማሀበረ፡ውድም፣ 2 አስ ፋሕን፡ 3 ያዕቀብ፡ 4 ነጋሽጀሬ፡ 5 ጽንፈ፡እርአድ፡ 6 አውድማ፡ስንደ፡ 7 ድልናንድ፡ጀተ፡

Then follows the 1emark "These are the 44  $\Im m \hat{g}$  kings (*i.e.* the whole list of the Shoa kings), and one woman whose name was Masoba Wark  $m \hat{n} \hat{n} : m \hat{c} \hat{l} : ...$ "

THE ZAGY	νĒ		
I		2	
		THE TARIK OF	
BRIT. MUS. MS. OR. 821, fol. 28 <i>b</i>		Dabra Lībānōs	
	Years	Years	
Takla Hāymānōt <b>ትክለ፡ሃይማኖት</b> ፡	3	ተክለ፡ሃይማኖት፡ 40	
Tatadem mmg	40		
Jān Sheyūm 77. P.P.	40	<i>ግንስ</i> ዮም፣ 40	
Germā Sheyūm 767: PFT:	40	ግርማስዬም፣ 40	
Yemrehna Krestos & CUS: hChfh	40	<b>ጌምጰ፡ውድም፡</b> 40	
Kedus Harbe #%. n. hCh:	40	<b>ይምርሃ</b> 40	
Lalībalā 11.11:	40	<b>ንብረ፡ማርያም፡</b> 40	
Na'akueto La'ab 1811-4-1881:	48	ሳሊበላ። 40	
Yetbārak <b>BTNZh:</b>	40	<b>ነአኩ-ቶ፡ለአብ፡</b> 40	
Mayrārī mg.6-6:	15	ይትባረክ፡ 9	
Harbay <b>MCAR</b> :	8	These are they who	
The total duration of their reigns		reigned righteously.	
was 354 years, and they were		The period during	
eleven in number.		which these nine	
		reigned was 343	
		(sic) frogf: years.	

It will be seen that the list in the TARIK omits Țatadem, Kedūs Harbē, Mayrarī and Harbay, and inserts Gēmpāwedem and Gabra Maryām.

The reader has now before him a list of the kings of Abyssinia who reigned from B.C. 5500 to A.D. 1268 or 1270. The various sections of this list have been taken from the list which is found in the Bodleian MS. No. XXVI, fol. 100, and which agrees with the lists given in Basset's *Études*, and in the Bodleian MSS. Nos. XXVIII and XXIX, and the Bibl. Nat. MS. No. 141, and in the Brit. Mus. MS. No. 821, fol. 36. In the Bodleian MS. No. XXVI, fol. 90, there is another list which professes to give a list of the kings of Aksūm, and which agrees with the lists found in Brit. Mus. MS. fol. 28, the Bibl. Nat. MS. No. 143, the d'Abbadie MS. No. 118. The total

number of the names given in the lists as reigning between B.C. 5500 and A.D. 1268 is less than 200; therefore each king reigned on an average 34 years, which is impossible. And scores of kings must have reigned besides these. It may be that the lists only contain the names of the kings who were descended from the Hebrews, and that the scribes made no attempt to record the names of those who were of purely native, unmixed origin. Racial and religious feeling was always very intense in Abyssinia. The First period of Abyssinian History (B.C. 5500-B.C. 1000) is mythical; the Second period (B.C. 1000 to the Nativity) is traditional, or legendary; the Third period (the Nativity to A.D. 1268) is semihistorical; and Abyssinian History only begins with the accession of Yekūno 'Amlāk in 1268 or 1270. All Abyssinian tradition, and the most ancient manuscripts call him the "restorer" of the Solomonic dynasty. But Conti Rossini, one of the first authorities on Abyssinia and her languages and history, regards this dynasty as comparatively modern. He says, "In realità, la dinastia salomonien è recente: essa non rimonta oltre la seconda metà del secolo XIII...in lui devesi ravvisare il fondatore della dinastia" (Sulla Dinastia, p. 11). The names of the kings who reigned from A.D. 1268 to the present time are given each at the head of the section devoted to him in the historical summary in the following pages.

#### THE LEGENDARY HISTORY OF ABYSSINIA

According to a tradition current everywhere in Abyssinia and universally accepted, Abyssinian History begins with the founding of the city of Aksūm. One form of the tradition says that Malakyā 'Aksūm, the son of 'Aksūmāwī, the grandson of Aethiopis (after whom the country took its name), the great-grandson of Kūsh, and the great-great-grandson of Noah, had six sons, and that they were the "fathers of Aksūm," whatever that may mean. Their names were Sūm, Nafās, Bagī'ō, Kūdūkī, 'Akhōrō and Farshebā, and each settled down there on his own land. Hence it was believed that Aksūm was founded within a century after the Flood, and the tradition indicates that the town, even at that early period, had a special significance for the Abyssinians. How and why it acquired this significance it is impossible to say, but there must have been

some good reason for it. Some time later the town acquired special importance as the home of 'Angabo, who slew in it the dragon Waināba, that came there from Tamben to the south of Aksum, and buried him there, the grave of the monster being known at the present day. 'Angabō and his descendants reigned there for two hundred years, among them being Mākedā, the "Queen of the South," who visited Solomon in Jerusalem. From the "Book of Aksūm" much is to be learnt concerning the history and importance of the city in later times. Bruce mentions this work in his Travels. e.g. I. p. 120, but the "Book of Axum" to which he refers is really the KEBRA NAGAST, or the "Book of the Glory of Kings," and it is very doubtful if he ever saw or heard of the Book now to be described. The "Mashafa 'Aksum" is a large work which contains a description of the city of Aksūm and its churches, obelisks, wells, etc., and then goes on to speak of the Cathedral, and the building of it, and its glories, and adds a list of its endowments made by kings and others, and its estates, properties, etc. The Ethiopic texts have been edited, with French translations, by Conti Rossini, "Liber Axumae," in Corpus Scriptorum Christianorum Orientalium (Series Altera, tom. VIII. Paris, 1909-10). According to this work the "Church of our Mother Syon," the Cathedral of Aksum, was first built at Mazeber, where the tomb of Aethiopis was, and it remained there for a long time. When Mākedā came to the throne, she made many changes and built (i.e. rebuilt) the town in the territory of 'Aseba **300**, and it was for this reason that the Book (*i.e.* Bible) calls her "Queen of Sābā," and also "Queen of 'Azēb" (i.e. South). The visit of Mākĕdā to Solomon has already been described (see p. 196) and the circumstances by which her son 'Ebna Hakim, or Menyelek (I) became king of Abyssinia may now be summarized.

When the prince was twelve years old he asked his friends who his father was, and they told him Solomon. He asked his mother the same question several times, and as the result of his importunity she admitted the fact, but told him Solomon's country was a long way off, and travelling thither difficult, and suggested to him that he was better where he was. Ten years later, when he had grown into a handsome man, and had become a skilled horseman and bold hunter of wild beasts, he announced to his mother that he was going to see his father Solomon. Thereupon Māķēdā summoned

Tāmrīn, her chief man of affairs, and told him to take her son to Jerusalem to see the king and to bring him back to rule over the land. She had decided to abolish the matriarchate, and that henceforward her son and his seed after him should be the kings of her country. She had also put down idolatry and suppressed the art of the diviners, and commanded her son to root out any man who worshipped the heavenly bodies and practised divination. But she coveted the possession of the fringes of the Ark of the Covenant in Jerusalem. As her son was starting on his journey she took him aside, and gave him the ring which Solomon had taken from his little finger and given to her, so that the king might have no doubt about the young man being his son.

Then 'Ebna Hakīm set out on his journey and arrived in Gāzā. and the people knew at once from his form and features that he was the son of Solomon; some went so far as to say that he was Solomon himself, and sent messengers to find out whether the king was in Jerusalem or not. Finding him there they reported to him that a merchant had arrived in Gaza who was the image and counterpart of himself. In answer Solomon sent off a party to bring the merchant to him, and when they returned with him, and brought him into the royal presence, the king knew at once that the young man was his son. And he embraced him and kissed him on his forehead and mouth and eyes, and said, "He is handsomer than I am, and his form and stature are those of David, my father, in his early manhood." Then he arrayed him in gorgeous apparel, and gave him a belt of gold and set a crown on his head, and a ring on his finger, and seated him with him on the throne as his equal. And the people said, "He is an Israelite of the seed of David, being fashioned perfectly in the likeness of his father's form and appearance; we are his servants, and he shall be our king." Then 'Ebna Hakim gave to Solomon the ring which he had brought from his mother, and asked in return for a portion of the fringe of the covering of the Ark of the Covenant so that the Mākědā and her subjects might worship it for ever. After a time Tāmrīn took a message to Solomon from Māķedā, saying, "Take the young man, anoint him, consecrate him, bless him, and send him away in peace." But to send him back to his mother was not Solomon's intention, and he took every opportunity of impressing upon him that it was

better for him to live with him in the country where the Tabernacle of the Law of God was than in Sheba; and he arrayed him in splendid apparel of gold and silver, and sent him dainty meats morning and evening. Now the luxury with which Solomon surrounded him, and the life in Jerusalem did not appeal to 'Ebna Hakīm, and he told Solomon that he wanted to get back to the mountains of the land of his mother, and he repeated his petition for a gift of a piece of the fringe of the covering of the Ark of the Covenant. In vain Solomon remonstrated with him, and promised him the kingdom of Israel after his own death, for his son replied, "My lord, it is impossible for me to abandon my country and my mother; I swore to her by her breasts that I would return to her quickly, and that I would not marry a wife here." When Solomon realized how inflexible was his son's determination, he summoned his councillors and confessed to them that he could not persuade his son to remain in Jerusalem. He then proposed to them to make 'Ebna Hakim king of Ethiopia, and that each of them should send his eldest son with him to serve him in that country in the same way that their fathers served Solomon in Jerusalem. And to this the councillors agreed.

Then they took 'Ebna Hakim into the Holy of Holies, and he laid his hands on the horns of the altar, and Zadok the priest, assisted by Joas (Benaiah) anointed him king, and bestowed upon him the name of David. And they set the young man on Solomon's mule, and he rode about the city amid the blowing of horns, the beating of drums, the twanging of harps, and the pipings of flutes and pipes. Cries of joy and gladness filled the air everywhere, and the people cried out to him "Bah," i.e. "Hail Long Life." A little later Zadok instructed him in the way in which he should rule his kingdom, and imparted to him a summary of the Religious, Moral and Civil Law of Israel. And Solomon gave to his son horses and chariots, camels, mules, wagons, gold and silver, byssus and purple, gems, pearls, and semi-precious stones, and in fact everything necessary for the founding of Israel's new kingdom in Ethiopia, And the councillors prepared their eldest sons for their journey to Ethiopia, but though they pretended to Solomon that they were doing it with good will, they cursed him for robbing them of their sons. The names of the young noblemen who were selected to go

with 'Ebna Ilakim, or David II, are given in full in the KEBRA NAGAST, § 43. (Budge, *Queen of Sheba*, p. 61.)

### HOW 'EBNA HAKIM STOLE THE ARK OF THE COVENANT

Whilst preparations for the departure of 'Ebna Hakim were being carried on hurriedly, the young nobles who were to leave their native land met together to discuss their positions and their future, which they regarded with foreboding and dismay, for it was clear to them that they were going into perpetual exile. Most of all they dreaded leaving the city where dwelt the Ark of the Covenant, and the Shrine of Zion, the veritable abode of God Himself, and the going to a country where there was no God. After much discussion Azarias, the son of Zadok the priest, having sworn all his fellow emigrants to the greatest secrecy, said to them, "Let us take with us our Lady Zion. ie, the Ark of the Covenant, when we depart. How shall we take Her? I will show you how to do this. If you adopt my plan, and will carry it out, we shall be able to take our Lady with us. If they find out what we are doing, and slay us, let us not trouble about that, for we shall die for our Lady." Azarias then collected money from his companions, and went to a carpenter and told him to make him planks for a framework of good wood of exactly the same size as the Ark of the Covenant, saying that he intended to use it as a raft should the vessel they were going to sail in sink. When the carpenter brought the planks for the framework to Azarias he took them to the sanctuary of Zion and hid them under the covering of the Ark. Acting under the instruction of an angel who appeared to him that night, he told 'Ebna Hakim to ask his father's permission to offer up a sacrifice to the Ark, the Lady Zion, before he left Jerusalem. When Solomon heard his son's request he rejoiced, and gave him 100 bulls, 100 oxen, 10,000 sheep, 10,000 goats, and large quantities of bread and flour, and commanded that Azarias should present the offering to the Ark. On the night after the offering was made Azarias, accompanied by the Lord, called his friends, and they took the planks of wood and went into the sanctuary-now they found all the doors unlocked and open-and laid them down by the side of the Ark. Then four of them lifted up the Ark and carried it into the house of Azarias, and hid it in the ground, and set lamps to mark its place, and sacrificed sheep, and burnt incense to it. Spreading a purple covering over it they left it there hidden for seven days and seven nights. This done Azarias returned to the sanctuary, and he and his companions put together the planks on the place where the Ark had stood, and covered the wooden framework, which was of exactly the same size as the Ark, with the covering which had been on the Ark, and then Azarias having the keys locked all the doors, both the inner and the outer, and he and his friends went to their houses. When everything was ready 'Ebna Hakīm went and bade his father farewell and received his blessing.

Before Azarias and his party set out on the road they set the Ark they had stolen upon a wagon, together with a mass of stores and dirty clothes heaped about it so that the people might not recognize it. Immediately before their departure Solomon, remembering the petition of Makeda that a portion of the fringe of the covering of the Ark might be sent to her, told Zadok the priest to go and bring to him the covering that was on the Ark, and to lay on the Ark instead a new covering which he gave him. Zadok went and brought the covering to Solomon, and he gave it to his son, who rejoiced exceedingly. Then the wagons and beasts were loaded up, and Ebna Hakim and his party set out on their journey under divine auspices. Michael the Archangel marched in front, and made a way for them by land and by sea, and his wings screened them from the fierce heat of the sun. Neither man nor beast touched the ground as they travelled, for they and the loaded wagons were lifted bodily into the air, some a span and some a cubit, and through the might of Michael no one suffered from fatigue or from the discomfort which usually accompanies travelling. The party halted at Gāzā, which Solomon had given to Mākědā when she visited him, and a day later they arrived in Egypt, having travelled in one day the distance which caravans took thirteen days to cover. There Azarias and his fellow-conspirators revealed to 'Ebna Hakim the fact that they had stolen the Ark of the Covenant and had it with them there. They told him that it could not be sent back, and that Solomon could not seize it, for the Ark had come of its own free will, which was the Will of God. Then they dressed the Ark for him to see, and thanking God for His mercies he stood up before it, and he capered about before it like a young sheep and a

ΒI

kid of the goats, and his men clapped their hands and pranced about and smote the ground with their feet like "young bulls." Then he saluted the Ark and made obeisance to it, and prophesied before it, and rejoiced greatly. Then Azarias and his men dressed the Ark in purple, and set it upon a wagon, and the trumpeters and drummers and players on pipes made great music, and the people shouted and cried out, and even the Brook of Egypt was astonished at their rejoicings. The cat-headed and dog-headed idols, and the statues of the gods, and the pylons and obelisks fell down and were broken in pieces when Zion, *i.e.* the Ark, approached them.

When the party resumed their journey, men, beasts and wagons were again lifted up above the ground to the height of a cubit, and when they crossed the Red Sea this height was increased to three cubits, and the fish came up out of the sea, and the birds gathered together, and all creatures sang praises to Zion. The party halted opposite Mount Sinai whilst the angels sang praises, and then they passed on through Medyām and came to Bölöntos, and the frontier of Ethiopia.

Meanwhile Solomon had related to Zadok, the high pricst, the dream which he had had on the night of his union with the Queen of Sheba, and when the aged man realized what it portended his knees began to tremble, for he suspected that the Ark had been carried off to Ethiopia. When Solomon asked him if he had looked to see if the Ark was there when he laid the new covering upon it, he said that he had not, and the king told him to go at once and find out. When the high priest entered the sanctuary he found there nothing but the hollow wooden framework which Azarias had substituted for the Ark, and he swooned and fell to the ground, When Solomon heard that the Ark had been stolen he sent out horsemen to pursue Azarias and his party, and in due course he himself with a company of soldiers set out on the road to Ethiopia, and arrived in Egypt. There he questioned the subjects of Pharaoh about his son's party, and they told him that they had left Egypt nine days previously. Disappointed and depressed Solomon returned to Jerusalem, and he and the elders wept bitterly over the loss of the Ark.

When 'Ebna Hakīm arrived off the coast of Ethiopia, he sent

messengers by ship to announce their safe arrival and to report that they had brought with them the Ark of the Covenant, the Lady Zion. The queen sent out a herald to proclaim the glad tidings, and she and her soldiers set out to meet the young king. They marched to the "City of the Government," i.e. to Aksum, and there she made ready to receive him. Her son came by the 'Azyābā Road to Waķērōm, thence to Masas and Būr, and thence to Aksum, which the queen herself had built and called DABRA MAKEDA. When the queen saw the Ark, shining like the sun in heaven, she bowed her head, beat her breasts, clapped her hands, laughed loudly and danced before it. Tents and pavilions were pitched on the plain, and 32,000 stalled oxen and bulls were slain for the feast which followed. The Ark was set on the fortress of Dabra Mākēdā, and 1300 men were detailed to keep watch over the pavilion in which it was placed. Three days after the arrival of the Ark Mākēdā abdicated in favour of her son, and he became the master of 17,700 horses suitable for military purposes, 7700 brood mares, 1000 she-mules, 700 fine mules, robes of honour, gold and silver, and everything of value, and her throne. And she made her nobles swear that they would never set a woman again on the throne of Ethiopia, and that only the seed of David, the son of Solomon, should reign over Ethiopia; and the nobles and governors and councillors swore as she wished. Then the queen made Azarias high priest, and Elměyās keeper of the Law, i.e. Zion, and the Ear of the King. And the people abandoned augury, divination, and magic, and augury by birds, and they adopted the woiship of the One True God.

Such is the story of the stealing of the Ark of the Covenant by the son of the Queen of Sheba, as told in the KEBRA NAGAST.

#### THE REIGN OF 'EBNA HAKIM OR MENYELEK I

Though Māķēdā made the law that in future days no woman should sit on the throne of Abyssinia, and though she handed over the kingdom to 'Ěbna Hakīm on his return from Jerusalem, she did not at once cease to rule the country. On the contrary she built a tent or tabernacle at Aksūm to hold the Ark of the Covenant, and exerted all her authority in suppressing Sabaeism and in establishing the Religion of Israel. Her reign of 25 years was glorious, and

the Abyssinians hold that she was the greatest of their queens, and they venerate her as a saint. She is said to have reigned in all fifty years, and to have died about B.C. 955, aged about 60 years. 'Èbna Hakīm was her only child.

On the death of the queen, presumably, Azarias, now high priest of Aksūm and all Abyssinia, decided that the sovereignty of 'Ebna Hakīm must be "renewed," *i.e.* confirmed, and that he must be anointed once more with the oil of sovereignty. The priests assembled in the tabernacle built by Māķēdā, and Azarias took the king there and anointed him with the holy oil, and proclaimed him king, and all the people rejoiced greatly. The crowds sang and danced, and played games, and great displays of horsemanship took place, and eating and drinking and feasting at the king's expense went on for some days.

'Ebna Hakim adopted MENYELEK as his throne name, probably when Azarias anointed him a second time before the Ark of the Covenant, but some think that this name was substituted for 'Ebna Hakim at a much later date. He at once began to model his government and policy on the lines of the rule of the Ilebrews, and he appointed Twelve Judges, according to the number of the tribes of Israel. Azarias drew up a code of laws and regulations based directly upon the laws of Moses, and tradition says that this code was the source of all subsequent legal decisions and ordinances. Menyelek tried to make his kingdom a duplicate of that of king Solomon, and in fact to legislate in every way like his father. Some writers say that he was called the "Wise," but this is a mistake, for 'Ebna Hakim does not mean "wise son," but "son of the wise man," i.e. Solomon. According to the KEBRA NAGAST Menyelek engaged in several fierce wars, and was victorious. Three months after his anointing he left the "city of the Government" with the Ark and Mākědā, and marched and encamped at Māya 'Abaw: his soldiers marched before and behind the Ark, and on both sides of it, and as they advanced they sang hymns. The next day the Abyssinians attacked their old enemies in Zāwā and Hadeya, and they slew all the people there and laid waste their lands. Marching on, they came to Gerra, and they laid waste the city that was inhabited by man-faced vipers, that had the tails of asses attached to their loins. They rested for three months, and

then returned to Aksum. Then they marched to the country of Sābā, which was usually a march of 30 days, in one day, and laid waste the country of Nobā (Nubia), and they ravaged Sābā up to the very frontier of Egypt. And the kings of Medyam and Egypt were so terrified at Menyelek's invincible power that they sent gifts to him. A little later he returned to Aksūm, and from there he set out on an expedition against the Indians, and the king of India, fearing his approach, came to the place where Menyelek was, and brought tribute to him and bowed down in homage before him, All these conquests seem to be wholly imaginary, but it is quite possible that Menyelek found himself obliged to give his subjects proof of his bravery in war by embarking on a few raids, from which he brought back loot in the ordinary Abyssinian and Egyptian fashion. Or he may have subsidized certain tribes to attack the hereditary foes of his adopted country, and shared with them the loot, whilst reserving for himself the credit of great "conquests." Instances of such proceedings are not unknown in the Abyssinian Annals. According to the King Lists he reigned 24 years and died about B.C. 930, aged about 50 years. Whether Menyelek married a Hebrew or an Abyssinian woman is not known, but he begot a son called Tomai or Tomas (i.e. Thomas), who reigned after him. Of this king and his successors nothing whatever is known, and judging by the fact that two different lists of them exist, we can only conclude that there were rival claimants to the throne. The most authoritative King Lists give the following 25 names, presumably of kings of Ethiopia as opposed to kings of Aksüm.

1 Tōmās	9 Warada Nagāsh	17 Ramhay
2 Zagdūr	10 'Awesyā	18 Handē
3 'Aksūmāy	11 'Ēlālyōs	19 Safēlyā
4 'Awesyō	12 Tōmās Şaḥay	20 'Aglebēl
5 Tahwāsyā	13 Bāsyō	21 Bawāwel
6 'Abrālyūs	14 'Awțeț	22 Bawaris
7 Warada Sahay	15 Zawārī Nebrat	23 Maḥasē
8 Handadyō	16 Safāy	24 Nālkē
		4

25 Bāzēn, in the 8th year of whose reign Christ was born. These 25 kings reigned about 950 years, and the 22 kings of Aksūm (for their names see above, p. 205) reigned 188 years.

Abyssinian tradition tells us nothing about any of these kings, and how their names came to be preserved is not known. Evidently neither list is complete. At present there is no information to be obtained about the history of Abyssinia from the beginning of the ninth century B.C. to the end of the first century B.C. The Egyptian texts tell us nothing, though it is possible that the Egyptians traded with the Abyssinians during the whole period, both by caravans, which travelled between Egypt and the countries near the Blue Nile, and by ships engaged in the Red Sca trade. Even under the Old Kingdom Egypt had expeditions to Punt for myrrh, gold, incense, ivory, ebony, etc., and the trade in such things between Egypt and the countries near the southern end of the Red Sea must always have been very considerable. But the country to the north of Punt, i.e. the southern parts of Abyssinia, must always have produced large quantities of such commodities, and it would seem that in very early times there must have been ports on the western shore of the Red Sea, at which sea-captains could call and load up their ships as they returned from the south. The western coast of the Red Sea belonged to Abyssinia in Pharaonic times. and her people were able to carry down to it from the plateau such products as they wished to export without let or hindrance. When the Ptolemies became masters of Egypt they determined to develop the trade of the country to its fullest extent, and Ptolemy II (B.C. 285-247) was probably the first to realize how great that trade was. The products of Nubia and the Eastern Sūdān came down into Egypt as before, but in ever increasing quantities, for Ptolemy took care that caravans were not pillaged or molested. He opened up the old caravan road from the Nile to the Red Sea via the Wādī Hammāmāt, and made it safe for caravans. He paid special attention to the Eastern Delta, where he went in person to consider what could be done to facilitate trade and commerce there generally. In the sixteenth year of his reign he dug a canal, which began at the north of Heliopolis and ended in the Lake of Scorpions and was used in connection with the Red Sea trade. He founded the town of Ptolemais Epitheras on the western coast of the Red Sea, not far from the modern town of Sawākin, and in the centuries following it became a busy seaport.

To obtain full information about the markets in the countries at the southern end of the Red Sea hc sent a fleet of four large ships keben, manned by crews of brave, strong men, down the "Great Black Water" 5, i.e. the Red Sea, and they sailed southwards as far as the country of the Blacks. From Khemtit (?) and other places they brought back the products of the South to the joy of Ptolemy and his queen. At Ptolemais he settled soldiers, and artisans of all kinds, who built a temple and the houses of the town, and men to till the fields, and over them all he set officials to direct and control their labours. The soldiers went inland and made friends with the natives, who he ped them to catch "many elephants"  $\square$   $\square$   $\square$  and these were brought down to the coast and shipped to Egypt, whence they were drafted into Ptolemy's army. By such means of peaceful penetration he succeeded in getting authority over the country to the east of the plateau of Abyssinia, and the districts further to the south where the elephant was found. Whether his soldiers came in conflict with the kings of Aksūm or with the kings of other parts of southern Abyssinia is not known, but the general tenor of his inscription on the great stele of Pithom discovered by Naville (for the text see Sethe, Urkunden, Leipzig, 1904, II. p. 103, ll. 23-26) suggests that they did not. The merchant classes would rejoice in the impetus given to their trade by the methods of the Greeks, and the people generally. The Egyptian merchants in the Delta quickly saw that new markets on the western coast of the Red Sea were open to them, and that it was easier, quicker and cheaper to send their goods by sea than by the long desert route to the South by way of the Valley of the Nile. The isolation of the Abyssinians was at an end for many centuries.

Ptolemy III, Euergetes I, who reigned from B.C. 247 to 242, continued the good work in connection with the Indian and Red Sea trade which his predecessor had begun, and he himself seems to have sailed down the Red Sea and founded, or refounded the town of Adule, or Adulis, which stood on a bay of the Red Sea called Adulicus Sinus, now known as Annesley Bay. Its modern equivalent is Zulla, or Azule, in north lat. 15° 35', which is nearer

the sea than the old town. The earliest inhabitants were Abyssinians, and it is probable that ebony, ivory, gold dust and skins were exported by them from a very early period, but at a later time runaway slaves from Egypt and Arabia made their home there. Ptolemy III seems to have been master of the town, for he says in an inscription that the Adulitian and Ethiopian troops which accompanied him in his great Asiatic campaign came from this neighbourhood. This inscription is written in Greek letters and is commonly known as the "Monumentum Adulitanum," because it was found at Adulis by Cosmas "Indicopleustes" in the first half of the 6th century A.D. Cosmas was originally an Egyptian merchant who was engaged in the Indian trade, and in the prosecution of his business he sailed all over the Mediterranean Sea, the Red Sea and the Persian Gulf, and he travelled in India and Ceylon. After many years spent in trafficking, he became a monk, and devoted the last years of his life to writing down an account of the countries he had seen and a description of the peoples among whom he had travelled, and their history and antiquities. The only work of his extant is his Xpioriavikh Tomoypapia, which contains his copy of the inscriptions on the Stele of Adulis. The complete text was first published by Montfaucon in his Coll. nov. Patrum, tom. II. p. 141, and scholars recognized its importance immediately. The text was found cut upon the white marble base or pedestal of a throne, at the back of which was a large slab of stone; both the base and the slab were inscribed. When scholars began to examine the text they were greatly puzzled, for the first part of the inscription was in the third person, and the second part in the first person, and some authorities considered it to be a forgery. The difficulty was cleared up by Henry Salt (see his Voyage, p. 412), who showed that Cosmas had copied parts of two distinct inscriptions, and run them together as if they were one. The part in the third person was an inscription of Ptolemy III, and that in the first person was an inscription of a native Abyssinian king. Cosmas inadvertently passed from one inscription to the other in his copy, and unfortunately omitted the opening line, or lines, of the second inscription which contained the Abyssinian king's name. Salt believed, as the result of his discovery of an inscription of Aizanes in Greek at Aksūm, that the second inscription on the Stele of Adulis recorded the conquests of Aizanes, but this is doubted by Littmann, who is probably right.

The inscription of Ptolemy III says that Ptolemy (III), the son of Ptolemy (II) and Arsinoe, the Brother Gods, the offspring of Ptolemy (I) and Berenice, the Saviour Gods, descended through his father from Herakles, the son of Zeus, and through his mother from Dionysos, the son of Zeus, having received from his father the sovereignty of Egypt, Libya, Syria, Phoenicia, Cyprus, Lycia, Caria, and Cyclades, departed on an expedition into Asia. He took with him foot soldiers, and horse soldiers, and a naval contingent, and Troglodyte and Ethiopian elephants, which his father and himself had captured in their [native] countries, and had brought to Egypt and drilled for service in the army. Having conquered all the country about the Euphrates, Cilicia, Pamphylia and Ionia, and the Hellespont and Thrace, and possessing all the armies and elephants in these countries, and having made the kings of all these countries his subjects, he crossed the River Euphrates, and having subdued Mesopotamia and Babylonia and Susiana and Persia and Media and all the rest as far as Bactriana, and having sought out whatever sacred things had been carried off by the Persians from Egypt, and having brought them back with the other treasures from those countries to Egypt, he sent forces through the canals...... The Greek text reads:

Βασιλεύς μέγας Πτολεμαΐος, υίος βασιλέως Πτολεμαίου καλ βασιλίσσης 'Αρσινόης θεών 'Αδελφών, τών βασιλέω[ς] Πτολεμαίου και βασιλίσσης Βερενίκης θεών Σωτήρων, ἀπόγονος τὰ μὲν ἀπὰ πατρὸς Ἡρακλέους τοῦ Διός, τὰ δὲ ἀπὸ μητρὸς Διονύσου τοῦ Διός, παραλαβών παρὰ τοῦ πατρὸς τὴν βασιλείαν Αἰγύπτου καὶ Διβύης καὶ Συρίας καὶ Φοινίκης καὶ Κύπρου καὶ Λυκίας καὶ Καρίας καὶ τῶν Κυκλάδων νήσων, ἐξεστράτευσεν εἰς τὴν 'Ασίαν μετὰ δυνάμεων πεζικών καὶ ἱππικών καὶ ναυτικοῦ στόλου καὶ ἐλεφάντων Τρωγλοδυτικών καὶ ἰππικών, οῦς ὅ τε πατὴρ αὐτοῦ καὶ αὐτὸς πρῶτο(ι) ἐκ τῶν χωρῶν τούτων ἐθήρευσαν καὶ καταγαγόντες εἰς Αἴγυπτον κατεσκεύασαν πρὸς τὴν πολεμικὴν χρείαν. κυριεύσας δὲ τῆς τε ἐντὸς Εὐφράτου χώρας πάσης καὶ Κιλικίας καὶ Παμφυλίας καὶ 'Ιωνίας καὶ τοῦ 'Ελλησπόντου καὶ Θράικης καὶ τῶν δυνάμεων τῶν ἐν ταῖς χώραις ταύταις πασῶν καὶ ἐλεφάντων Ἰνδικῶν, καὶ τοὺς μονάρχους τοὺς ἐν τοῖς τόποις πάντας ὑπηκόους καταστήσας διέβη τὸν Εὐφρά-

την ποταμόν καὶ τὴν Μεσοποταμίαν καὶ Βαβυλωνίαν καὶ Σουσιανὴν καὶ Περσίδα καὶ Μηδίαν καὶ τὴν λοιπὴν πάσαν ἔως Βακτριανῆς ὑφ' ἐαυτῶι ποιησάμενος καὶ ἀναζητήσας ὅσα ὑπὸ τῶν Περσῶν iepà ἐξ Αἰγύπτου ἐξήχθη καὶ ἀνακομίσας μετὰ τῆς ἄλλης γάζης τῆς ἀπὸ τῶν τόπων eis Αἴγυπτου δυνάμεις ἀπέστειλεν διὰ τῶν ὀρυχθέντων ποταμῶν......See Dittenberger, Inscriptiones Selectae, vol. I. p. 84, No. 54.

St Jerome, in his Commentary on Daniel xi. vv. 7 and 8, says that Ptolemy took from the kingdom of Seleucus 40,000 talents of silver, and 2500 cups and images of the gods, among which were those which Cambyses carried off from Egypt to Persia. And he adds that the Egyptians, an idolatrous race, called him "Euergetes," because he had brought back their gods after many years. The bringing back of the Egyptian gods from Persia to Egypt is also mentioned in the Stele of Canopus (II. 10 and 11).

The inscription of Ptolemy III at Adulis proves beyond all doubt that he and his father possessed great power in Eastern Abyssinia, a fact which suggests either that the kings of Aksüm were powerless to stop the invasion of the Greeks into Abyssinia, or that they had become tributaries of the Ptolemics. Ptolemy IV followed the policy of his predecessors in collecting elephants in Abyssinia for military purposes, and this fact is proved by a votive inscription in the British Museum (No. 1207). The text is in Greek and is a dedication to the god Ares by Alexandros, the general of the elephant hunt in the Sūdān, and his officers Charimortos and Lichas. It was first published by Hall (*Classical Rev.* vol. XII. 1898, p. 274).

#### THE KINGS FROM BĂZĒN TO 'ABREHĀ AND 'AȘBĒHĀ a.d. 3 TO a.d. 333

The synchronism of the Chronicles for this period of Abyssinian history is absolutely false. The more authoritative Chronicles state that Christ was born in the 8th year of the reign of Bāzēn, and that Christianity was introduced into Abyssinia in the year 333. (Basset, *Études*, p. 97; Dillmann, *Geschichte des abyssinischen Reiches*, p. 343 f.) Bāzēn reigned 17 years, and during the period A.D. 12– 333, according to the Chronicles followed in this book, the following kings reigned :

- 1 Senfa 'Ar'ad (I)
- 2 Bāḥr Sagad
- 3 Germā 'Asfarē
- 4 Sharguāy
- 5 Zar'ay

- б Sab'a 'Asgad
- 7 Şeyōn Gezā
- 8 'Agdūr
- 9 Senfa 'Ar'ad (II)
- 10, 11 'Abrehā and 'Asbēhā.

And the chroniclers add, "During the period of their rule, and whilst they were at Aksūm, Christianity appeared. At that time there were no Turks. The father of Salāmā (*i.e.* Frumentius) was the merchant (*i.e.* Meropius) with whom came Abbā Salāmā." The statements are quite clear and definite. But the other King Lists say that 30 kings reigned during the period between Bāzēn and 'Abrehā and 'Asbēhā, and the two classes of Lists are irreconcilable.

If we judged by the silence of the Abyssinian Chronicles, we might think that nothing of historical importance happened in Abyssinia during the first 330 years of the Christian Era, but the Greek inscriptions on the marble throne at Adulis, and the Greek inscription found by Salt at Aksūm, and the monuments inscribed in Sabaean and Ethiopic discovered by the German Expedition to Aksūm tell a very different story. After the elephant hunters of the Ptolemies had opened up the country, merchants of many nationalities, Greek, Roman, Jew and Arab, took their wares to the new seaports on the western coast of the Red Sea, and some of them settled down there, and began to send their caravans into the interior. Adulis became the chief northern port and the seat of the large slave market which provided caravans and independent merchants proceeding inland with carriers. Thither came from the south and west ivory and tusks of the rhinoceros, hippopotamus and rhinoceros hides, tortoise-shell brought from the great lakes of Central Africa, apes and baboons, gold dust, gum, spices, slaves, etc. One of the first towns in Abyssinia to profit by the great development in trade and commerce which began soon after the establishment of the Greeks as kings in Egypt, was Aksūm. The town must have been from a very early period a halting-place for caravans, and a market-place of considerable local importance, though no writer mentions it until about the middle of the first century A.D., when it had become a great and wealthy town with a large population, among which were so many Greeks that Greek was the language commonly used. Its seaport at that time was

Adulis, 120 miles distant, in much the same way as Alexandretta is, or was, the seaport of Aleppo. The Abyssinian writers tell us that Aksūm was founded by the immediate descendants of Kūsh and refounded by the Queen of Sheba, but they were, and are, mistaken: their geographical, and we may add chronological knowledge was very faulty.

We know now that the great city of Aksum known to the Greek and Roman historians was not founded until the beginning of the 1st century A.D., and that the Axūmite kingdom did not reach the zenith of its power till the middle of the 4th century. The rise of the Axūmite kingdom synchronizes with the downfall of the kingdom of Napata through the defeat of Queen Candace by Petronius, the Roman Prefect of Egypt, about B.C. 23, and the conquest of the Sabacans by the Himyarites about the same time. The name of the founder of the Axūmite kingdom is unknown, but he may well have been the king whose fragmentary inscription in Greek is published by Littmann (Aksūm, IV. No. 2). This inscription appears to have been written in the 1st century A.D., and commemorates the building, or rebuilding of a shrine in honour of Ares, the Sabaean Mahram, as a thank-offering for the victory which he gained over the Sabaeans, who lived on the eastern side of the Red Sea.

One of the near successors of this unknown founder of Aksum was probably the king whose exploits are described by himself in the Greek inscription which follows that of Ptolemy III on the Stele of Adulis. Cosmas, who copied it into his notebook, unfortunately omitted the first line and a part of the second, and therefore the king's name is unknown. It is clear from the inscription itself that the king was not the founder of the Axūmite kingdom, but it is probable that he lived in the second half of the 1st century A.D. Some authorities have identified him with the  $Z\omega\sigma\kappa a\lambda\eta s$  who is mentioned in the Periplus maris Erythraei (ed. Müller, Geographi Graeci Minores, tom. I. Cap. 5, p. 261). Dillmann thought (Abhandlungen der konigl. Akad. d. Wissen. 1877, p. 195 f.) that Zoscales was an immediate successor of the founder, and was not to be identified with the king of the Adulis inscription. The question has been fully discussed by Dittenberger (Inscriptiones Selectae, Bd. I. pp. 285, 286), Glaser (Skisse, Bd. II. pp. 471-564), D. H. Müller (*Denkschriften*, Bd. XLIII. 1893, No. III. p. 3 ff.), and others. The inscription describes four series of raids, or campaigns.

In his first campaign (ll. 1–10) he conquered the Gě'ěz people, whose original home was Southern Arabia, 'Agāmē, Sogaet, Adua ('Adawā, Adowa), Zingabēne ( $Z_{i\gamma\gamma\alpha\beta\eta\nu\dot{\epsilon}}$ ), 'Angabō, Tiamo, Gambela, 'Atāgau, Kalaa (site unknown), Semēn (or Semiēn), and the region of the Takaze (Nile). All these places are situated to the north and east of Aksūm.

In his second campaign (ll. 10-15) the king went to Lasiné, Zaá, and Gabala, where there were hot springs, *i.e.* to the region now called Mansa' and Habāb, and he vanquished the people of Atalmō, the Bega tribes, later called Blemmyes, and the Tangatōor, all of whom dwelt in the deserts between Upper Egypt and Nubia and Abyssinia and the Red Sea.

In his third campaign (ll. 16-25) the king attacked the peoples who lived to the east and south of the plateau of Abyssinia. The countries called 'Approve and Merrore's are to the east of the steep side of the plateau, and bore the same names in the time of Cosmas (6th century). Seséa, Littmann thinks, were the dwellers in the Saho or Shoho of to-day, where stands the inaccessible mountain of Kohaito. The old caravan road ran not over Kohaito, but through Koloë at its foot. The peoples of the 'Paúσων and  $\Sigma \omega \lambda a \tau \dot{\epsilon}$  were dwellers in the incense-bearing countries near and in Somaliland.

The king's last great warlike effort was to dispatch an army across the Red Sea to punish the 'Appaßlras or Himyarites, and the Kivaidokolmiras, or dwellers in Arabia as far to the south as Aden (11. 26-29). The latter had been in the habit of plundering merchants by sea, and were in fact pirates, and the former pillaged caravans marching from Hadramaut northwards.  $\Lambda even$  $\kappa \omega \mu \eta$  was probably a port near the southern end of the land of the Nabateans, and is thought to be the modern Al-Haurā (Littmann, Aksūm, Bd. I. p. 44). In 11. 26-29 the king says that he has conquered all the countries on his borders as far as the land of  $\Sigma d\sigma ov$ . This country lay to the extreme south-west of Abyssinia, and beyond that lay the great World Ocean; it is said to have been rich in gold, which was called  $\tau d\nu \chi a \rho os$ . Conti Rossini has found this word in the Beja and Nuba languages under the form "dungāra" (see his Florilegium, p. 148). In the last lines of

his inscription the king says that he has dedicated the throne on which it is cut to Zeus, the god of heaven, and to Poseidon, the god of the sea, and to his tribal god Mahram, here called Ares: curiously enough he has omitted Baher, or Medr, the Earth-god. The king was a pagan, and worshipped the gods of the Sky, the Earth and the Sea, and his statement is a sufficient answer to the tradition that Christianity was introduced into Abyssinia about the year 70 by the eunuch who was baptized by Philip. The Abyssinians say that the eunuch was the chief steward of Candace, and that he was stationed in Gaza to administer the properties there which had been given to the Oueen of Sheba by Solomon. But Candace (see above, p. 62) was a title of the queens of Meroe, not Abyssinia. In the first line of his inscription, which is wanting, the king probably stated of what town or country of Abyssinia he was a native; as the rest of the inscription supplies no information on this point it may be assumed that he was purely African, and perhaps of the same stock as the later Nubian kings who founded the Merottic kingdom. The methods of warfarc of the Abyssinian and Nubian kings about this time were the same, and their Annals are couched in much the same phraseology. The object of the kings of Aksum and the kings of Meroe was to kill the peoples they attacked, to lay waste their land, and to carry off as many cattle and slaves as possible. The Annals of the Nubian kings Hersatef and Nastasen make this clear.

The following rendering of the Aksūmite king's inscription at Adulis will give a general idea of its contents, and a transcript of Dittenberger's text (*Inscriptiones Selectae*, I. No. 199) is added.

.....and having commanded the peoples who lived near to me to keep the peace, I waged war fiercely and overthrew the following peoples. I fought the  $\Gamma \dot{a} \zeta \eta$  people, then the 'Ay $\dot{a}\mu\epsilon$  and the  $\Sigma_{\nu\gamma}\dot{v}\eta\nu$ , and when I had vanquished them I set apart the one half of their possessions and of their inhabitants as my share. Having crossed the Nile I overthrew A $\dot{v}\dot{a}$  and the  $Z_{\nu\gamma\gamma\alpha}\beta\eta\nu\dot{\epsilon}$ , and 'A $\gamma\gamma\alpha\beta\dot{\epsilon}$ , and  $T\iota a\mu\dot{a}$ , and the 'A $\theta a\gamma a o\dot{v}_{5}$ , and the Ka $\lambda a\dot{a}$ , and the  $\Sigma e\mu\eta\nu\epsilon$ , a people who live on the other side of the Nile, among inhospitable mountains that are covered deeply in snow, having frozen snowdrifts everywhere, and deep snow in which men sink up to their knees.

Then I overthrew the  $\Lambda \alpha \sigma_{i\nu} \dot{k}$ , and the Zaà, and the  $\Gamma \alpha \beta \alpha \lambda \dot{a}$ , who live in a range of mountains, from the sides of which springs of hot water gush forth and pour down the sides of the mountains. Then I overthrew  $A\tau \alpha \lambda \mu \dot{\omega}$ , and the Beyà, and all the people who camp round about them. And having overthrown the Tayyaïrŵv, who occupy the country as far as the frontier of Egypt, I turned away from my own territories and marched to Egypt. Then I fought with the 'Avvive and the Merive, who live on precipitous mountains, and the people of  $\sum e \sigma \epsilon \dot{\alpha}$ , who had fied to a very high and impassable mountain. I camped round about them and made them prisoners, and I took what I wished for of their young men and young women, and their youths and maidens, and all their possessions. I overthrew the peoples of 'Paú $\sigma\omega\nu$ , who live in districts in the interior with the Barbarians who traffick in incense on vast waterless plains, and the people of  $\sum \omega \lambda a \tau \dot{\epsilon}$ , and I commanded them keep guard over the sea-beaches. When I had fought and overthrown in battles, wherein I myself took part, all these peoples who were protected by mighty mountains, I permitted them all to keep their lands as tributaries. Now the greater number of these people submitted to me voluntarily and paid tribute. I sent a naval force and soldiers against the 'AppaBiras and the Kivailorodmiras, who live on the other side of the Red Sea, and when I had overthrown all their kings, I commanded them to pay tribute for their country. and to go about their business by sea and land in peace. I made war from  $\Lambda \epsilon \nu \kappa \eta$   $\kappa \omega \mu \epsilon$  to the land of the Sabaeans. All these peoples have been conquered by me, the first and only one of the kings who were before me, through the grace which [I have found] before my august god Ares, who has also begotten me, and who has made subject to my sovereignty all the peoples who adjoin my land in the East as far as the Land of Incense, and in the West as far as the lands of Ethiopia and the  $\Sigma \acute{a}\sigma ov$ , some against whom I myself marched and fought, and some against whom I sent [troops]. And having established peace in all the world which has been conquered by me I have come to Adulis to offer up sacrifices to Zeus and Ares, and to Poseidon on behalf of the sea-faring folk. And having collected and gathered together my troops, I establish this throne on this spot and offer it to Ares as a pledge in the twenty-seventh year of my sovereignty.

- 2 .....μεθ' à ἀνδρείως (ας) τὰ μὲν ἔγγιστα τοῦ βασιλείου μου
- 3 έθνη είρη νεύεσθαι κελεύσας ἐπολέμησα καὶ ὑπέταξα μάχαις τὰ
- 4 ὑπογε|γραμμένα ἔθνη· Γάζη ἔθνος ἐπολέμησα, ἔπειτα Ἀγάμε καὶ
- 5 Σιγύην, καὶ | νικήσας τὴν ἡμίσειαν πάντων τῶν παρ' αὐτοῖς καὶ
- 6 αὐτῶν ἐμερισάμην. Αὐὰ | καὶ Ζιγγαβηνὲ καὶ ᾿Αγγαβὲ καὶ Τιαμὰ
- 7 καὶ ᾿Αθαγαούς καὶ Καλαὰ | καὶ Σεμῆνε ἔθνος πέραν τοῦ Νείλου
- 8 έν δυσβάτοις και χιονώδεσιν δρεσιν οἰκοῦντας, έν οἶς δια παντός
- 9 νιφετοί και κρύη | και χιόνες βαθείαι ώς μέχρι γονάτων καταδύνειν
- 10 ἄνδρα | τὸν ποταμὸν διαβὰς ὑπέταξα. ἔπειτα Λασινὲ καὶ Ζαὰ καὶ
- II |Γαβαλά, οἰκοῦντας παρ' ὄρε[σ]ι θερμῶν ὑδάτων βλύοντι
- 12 καλ | καταρρύτω, 'Αταλμώ και Βεγά και τά σύν αὐτοῖς ἔθνη πάντα
- 13 | Ταγγαιτών τους μέχρι τών της Αιγύπτου όρίων οικούντας ύποτάξας
- 14 |πεζεύεσθαι ἐποίησα τὴν δδὸν ἀπὸ τῶν τῆς ἐμῆς βασιλείας τόπων
- 15 μέχρι Αλγύπτου έπειτα 'Αννινέ καλ Μετινέ, έν αποκρήμνοις
- 16 οἰκοῦν|τας ὄρεσιν, Σεσεὰ ἔθνος ἐπολέμησα, οῦς καὶ μέγιστον καὶ
- 17 δυσβατώτατον όρος ἀνελθόντας περιφρουρήσας κατήγαγον καὶ ἀπελ-
- 18 εξάμην | έμαυτῷ τούς τε νέους αὐτῶν καὶ γυναῖκας καὶ παίδας
- 19 καὶ παρθένους καὶ πᾶσαν τῆν ὑπάρχουσαν αὐτοῖς κτῆσιν. ἑΡαύσων
- 20 ἔθνη|μεσόγεια λιβανωτοφόρων βαρβάρων, οἰκοῦντα ἐντὸς πεδίων
- 2Ι μεγάλων | ἀνύδρων, καὶ Σωλατὲ ἔθνος ὑπέταξα, οἶς καὶ τοὺς
- 22 αἰγιαλούς τῆς θα λάσσης φυλάσσειν ἐκέλευσα. ταῦτα δὲ πάντα
- 23 τὰ ἔθνη ὄρεσιν ἰσχυ|ροῖς πεφρουρημένα αὐτὸς ἐγὼ ἐν ταῖς μάχαις
- 24 παρών νικήσας καὶ | ὑποτάξας ἐχαρισάμην αὐτοῖς πάσας τὰς
- 25 χώρας ἐπὶ φόροις. ἄλλα δὲ πλεῖστα ἔθνη ἑκόντα ὑπετάγη μοι ἐπὶ φόροις.
- 26 καὶ πέραν δὲ τῆς Ἐρυθρâς | θαλάσσης οἰκοῦντας Ἀρραβίτας καὶ
- 27 Κιναιδοκολπίτας στράτευμα ναυτι κον καλ πεζικον διαπεμψάμενος

- 28 καὶ ὑποτάξας αὐτῶν τοὺς βασιλέας φό|ρους τῆς γῆς τελεῖν ἐκέλευσα
- 29 καὶ ὁδεύεσθαι μετ' εἰρήνης καὶ πλέεσθαι, ἀπό τε Λευκῆς κώμης ἕως
- 30 τῶν Σαβαίων χώρας ἐπολέμησα. πάντα δὲ ταῦ|τα τὰ ἔθνη πρῶτος καὶ
- 31 μόνος βασιλέων των πρό έμου υπέταξα δι' ήν έχω | πρός τόν μέγιστον
- 32 θεόν μου "Αρην εὐχαριστίαν, ὄς με καὶ ἐγέννησεν, δι' | οῦ πάντα
- 33 τὰ ἔθνη τὰ ὁμοροῦντα τῆ ἐμῆ γῆ ἀπὸ μὲν ἀνατολῆς μέχρι | τῆς Λιβανωτοφόρου, ἀπὸ δὲ δύσεως μέχρι τῶν τῆς Αἰθιοπίας καὶ
- 34 Σάσου | τόπων, ὑπ' ἐμαυτὸν ἐποίησα, ἁ μὲν αὐτὸς ἐγὼ ἐλθὼν
- 35 και νικήσας, δ δè | διαπεμπόμενος, και έν εἰρήνη καταστήσας
- 36 πάντα τον ύπ' έμοι κόσμον | κατήλθον είς την 'Αδουλί τῷ Διί
- 37 καλ τῷ Αρει καλ τῷ Ποσειδῶνι θυσιάσαι ὑπερ τῶν πλοιζομένων.
- 38 άθροίσας δέ μου τὰ στρατεύματα καὶ | ὑφ' ἐν ποιήσας, ἐπὶ τούτφ τῷ
- 39 τόπφ καθίσας τόνδε τὸν δίφρον παραβθήκην τῷ Αρει ἐποίησα ἔτει τῆς ἐμῆς βασιλείας εἰκοστῷ ἑβδόμφ.

Very little is known of the history of Aksūm in the 2nd and 3rd centuries, and though the names of a few of her kings are found on coins and in inscriptions, it is impossible to put together any connected statement about the period. A fragment of Greek inscription found at Dagoi Mahari says that Sebruthes, CEBPOYOHC, or Sembruthes, CEMBPOYOHC, "king of the kings of Aksūm," came there and set up that inscription in the 24th year of his reign, but when that was cannot be said. It is uncertain whether he is to be identified with the Ella-Shamara of the King Lists, who only reigned three years (see Dillmann in Zeit, Deut. Morg. Gesellschaft, Bd. VII. p. 344, No. 23). The inscriptions of 'Ezānā give us the name of another king, viz. 'Ella 'Amīdā ha:0"29:, but as he was the father of 'Ezānā, who reigned during the first half of the 4th century A.D., his date can be fixed approximately. From coins we obtain the names of the kings Aphilas, Endybis, 'Ezānā and Alalmiryis  $AAAMIPVIC = AAAAMI\Delta IC$  or 'Ella 'Amīdā(?). All these kings were pagans, and their coins have on them signs for the solar disk and the crescent moon Q. On all pagan, and on some Christian coins a king's head wearing a crown appears on the

BI

obverse, and a king's head bound with a fillet or bandlet appears on the reverse. Various theories have been formed about the significance of the second head, and they are summarized by Littmann in Aksum, Bd. I. p. 46.


We have seen from the Adulis inscription that the dominions of the king who set up his throne at Adulis in the 1st century A.D. extended from Aksum in the north to Somaliland in the south, and from the Nubian frontier on the east bank of the Nile to Himvar on the east coast of the Red Sea. It is doubtful to what extent the sule of the kings of Aksum was effective during the 2nd and 3rd centuries, but their hold on the countries round about the Takaze was so weak that the Negro peoples on the south seized many provinces of the Meroitic kingdom, and eventually destroyed the power of the Candace Queens and threatened the security of Abyssinia. Such was the state of affairs when 'Ella 'Amīdā, of whose acts we know nothing, came to the throne, and when his son 'Ezānā succeeded him, he realized that the chief work of his life would be the re-conquest of all the countries which, in the time of his predecessor who set up his throne at Adulis, had been included in the kingdom of Abyssinia,

#### EZANA **2HT** OF HALEN **AG7**, EARLY FOURTH CENTURY

The date of the birth, and the date of his death, and the number of the years of the reign of ' $\dot{E}z\bar{a}n\bar{a}$  are not known. He was the greatest of all the kings who reigned over Aksūm, and under his rule the kingdom of Abyssinia attained its greatest extent, and the people reached a height of prosperity hitherto unknown. Aksūm became the chief centre of trade and commerce in north-east Africa, and merchants of many nationalities thronged its streets. Aksūm was to Abyssinia at that time what Alexandria was to Egypt. Every inscription of any importance found in Aksūm was set up by ' $\bar{E}z\bar{a}n\bar{a}$ , and his Annals are written in Greek, Abyssinian and Sabaean, or Himyaritic; like Darius the Great he intended men to read his exploits each in his own language, when they visited his capital. Judging by the number of his campaigns, and the great distances which he marched with his army, his reign must have been long, and it was certainly glorious. He was not



A SERVICE HEED OUTSIDE A CHURCH IN ADASSINES ON VIDAS OF FESTIVAL



THE FOUR PITTARS OF THE THRONE CANOPY OF A KING (TZÄNÄY) AT AKSUM POK KRENCKERS HOROSED LECASITICIUM, SIT THEMAN AND FAOULTER (DEUTSCHERKSUM ENTERHON, BAND II, 1 G.

only a great soldier, but a careful tactician, as his Annals show, and that he was clear-headed and long-sighted politically is proved by the fact that he adopted Christianity as the official religion of his country. The King Lists tell us that Christianity came into Abyssinia during the joint reigns of 'Abrehā and 'Asbēhā, but of these kings they tell us nothing. They were considered by the authors of the Lists members of the so-called "Solomonic" line of kings, but they certainly were not de facto kings of Abyssinia for. as said above, it was 'Ezānā who proclaimed Christianity the religion of Abyssinia. And he himself became a Christian, and abandoned the worship of the old Sabaean gods, which were adored by the greater number of his people. This is made quite certain by his inscriptions, some of which were written when he was a pagan. and some after he had adopted Christianity; and on the coins struck during the later years of his reign the cross **X** is substituted for the solar disk and lunar crescent (see above, p. 146). The Emperor Constantius addressed a letter to Algavas and Salgavas in the year 356, and these brothers are undoubtedly the 'Ezānā 245: and She'āzānā Man of the Greek, Sabaean and Ethiopic inscriptions published by Dillmann, D. H. Muller and Littmann. Who then were 'Abrehā and 'Aşbēhā? It has been thought that their names are either corruptions of the names 'Ezānā and She'āzānā, or secondary names of the king and his brother, but neither view seems probable or possible. None of the chroniclers mention 'Ezana and his brother She'azana, and it seems as if they wilfully ignored them, and claimed the conversion of their country for two members of the so-called Solomonic line of kings.

All the inscriptions of ' $\bar{E}z\bar{a}n\bar{a}$  begin with the statement that he was King of Aksūm, Himyār, Raydān, Saba', Salhēn, Ṣiyāmō, Begā, and Kāsū, and he claims as his heavenly father the invincible god Maḥram. His method of dealing with the various peoples of his, country at the beginning of his reign is described succinctly in an early inscription (Müller, *Epig. Denk.*, pp. 29-35; Littmann, *Aksūm*, No. 8) thus: "He who said, I will obey, was safe; he who refused was killed." As he passed through the country on his first campaign king after king came out to meet him, and brought him gifts, and did homage to him, and after he had given them a set of commands, he allowed them each to return to his own country.

1б-2

He opened up roads in some places, and made existing caravan tracks safe, not only for the passage of men but of women also. He took great care of his soldiers, and whenever they came to a town he made the enemy prepare an abundant supply of food for them. After a fight with the enemy he held a sort of roll-call, and enlisted recruits to make good his loss of men. When he came to the land of Matata (?) **orthin**: he did battle with the people thereof, and made them cease from their bloody raids; and they swore oaths of fealty to him, and their king brought him gifts. It may be noted that the Nubian King Hersatef made war on the king of Mtt, a country called Mtit, a (1. 78), and another Nubian king, Nastasen, mentions a country called Mtit, a (1. 61). By a judicious mixture of conciliation and fighting 'Ēzānā brought order among the lawless peoples of his kingdom.

The Bega tribes who lived in the deserts to the north of Abyssinia, and who were during the reign of 'Ezānā receiving a subsidy from the Romans, gave him a great deal of trouble. Wild and lawless by nature, and lovers of fighting, they pillaged caravans with impunity, for the Meroïtic kingdom had fallen, and near them there was no power strong enough to restrain and punish them. 'Ēzānā sent his brothers She'āzānā and Hadēfā dg.4. against them, and having subdued them, deported six of their kings, together with all their camp and sheep and cattle, and 4400 men, and settled them in a district called in Greek, Matlia, and in Ethiopic, Dawala-Byrn **god: 1921**: (vowels uncertain). The transport of this host to Aksum occupied four months, and 'Ezana supplied them with meat, bread, beer, wine and water during the journey. Having provided the six kings with apparel and food he sent them and their tribes to their new home, and gave them 25,140 cattle to stock their farms. 'Ezānā was so grateful to Ares for his success in this matter that he dedicated five statues to him, one in gold, one in silver and three in copper (bronze?). The inscription recording these facts is extant in three versions, Greek, Ethiopic and Sabaean. The Greek version was discovered by Salt and published and translated by him in his Voyage, London, 1814, pp. 410, 411; and in Valentia's Travels, London, 1805, vol. 111. p. 174 ff.; see also Müller, Epig. Denk., 1894, p. 16; Dittenberger

Inscriptiones Selectae, Bd. I. p. 298 ff.; and Littmann, Aksūm, Bd. IV. p. 4. The Sabaean version was discovered by J. T. Bent (Sacred City, London, 1896, p. 214 ff.), and the Ethiopic by Littmann, who has published and translated all three (Aksūm, Bd. IV. Nos. 4, 6, 7). Dittenberger's Greek text reads:

Ι 'Αειζανάς βασιλεύς 'Αξωμιτών κα[ί] 2 'Ομηριτών καί τοῦ 'Ραειδάν και Αίθ-3-ιόπων και Σαβαειτών και του Σιλεή 4 και του Τιαμώ καί Βουγαειτών κ[αί] το[ΰ] 5 Κάσου, βασιλεύς βασιλέων, υίδη θεοῦ 6 ἀνικήτου \*Αρεωη, ἀτακτησάντων 7 κατὰ καιρὸν τοῦ έθνους τῶν Βονγαει-8-τῶν ἀπεστ[ε]ίλαμεν τοὺς ἡμετέρους 9 ἀδελφοὺς Σαϊαζανά καὶ τὸν Ἀδηφά[v] 10 τούτους πολεμήσαι καὶ παραδεδω-ΙΙ-κότων αὐτῶν ὑποτάξαντες αὐτοὺς Ι2 ήγαγον πρὸς ἡμᾶς μετὰ καὶ τών θρεμ-13-μάτων αὐτών βοών τε τΡΙΒ καὶ προ-14-βάτων βῶΚΔ καὶ κτηνών νωτοφόρω[ν] Ις θρέψαντες αὐτοὺς βόεσίν τε καὶ ἐπισιτ[ισ]-Ιό-μ $\hat{\omega}$  άννών[ης], ποτίζοντες αὐτούς ζύτ $\omega$  τε 17 καὶ οἴν $\omega$  καὶ ὑδρεύμασιν πάντας [e]is γορ-18-τασίαν οίτινες ήσαν τον άριθμον βασιλ[i]-19-σκοι έξ σύν τῷ όχλφ αὐτῶν τὸν ἀριθμὸν ΔΥΚ 20 αννωνευόμενοι καθ' έκάστην ήμέραν άρ-21-τους σιτίνους  $\chi_{1}$  κ[a] οίνον έπι  $\mu \hat{\eta} \nu a_{S} ... 22 ... \dot{a} \chi \rho [e] i_{S} o \ddot{v} \dot{a} \gamma \dot{a} \gamma \dot{o} \nu \sigma i \nu a \dot{v} \tau o \dot{v}_{S} \pi \rho \dot{v}_{S} \dot{\eta} \mu \hat{a}_{S} \tau o [\dot{v} - 23 - 1] \dot{v} \dot{v}_{S} \dot$ τ]ους οῦν, δωρησάμενοι αὐτοῖς πάντα τὰ ἐπι-24-τήδ[ε]ια κ[al] ἀμφιάσαντες αὐτοῖς, μετοικήσαντ[ες] 25 κατεστήσαμεν [ε]ἴς τινα τόπον τής ήμετέρας χ[ώ]-26-ρας καλούμενον Μάτλια, κ[al] έκελεύσαμεν αύ-27-τούς πάλω άννωνεύεσθαι, παρασχόμενοι 28 τοις έξασιν βασιλείσκοις βόας μβθρμ ύπερ δε ευ-29-χαριστίας του μ[ε] γεννήσαντος ανικήτου "Αρεως 30 ανέθηκα αυτώ ανδριάντα χρυσούν [έν]α  $\kappa[al]$  åργύ-3Ι-ρ[ε]ου ἕνα  $\kappa[al]$  χαλκοῦς γ' ἐπ' ἀγαθώι.

#### 'ÉZĀNĀ DEPORTS SIX REBEL BEGĀ KINGS TO MATLIA. TRANSLATION

r 'Ēzānā, King of Aksūm and 2 of Himyār, and of Raidān, and of 3 Ethiopia, and of Saba', and of Salhēn, 4 and of Ṣiyāniō, and of Begā, and of 5 Kāsū, the King of Kings, the son of the 6 invincible god Ares. As the 7 peoples of the Begā had rebelled, 8 we sent our 9 brothers Shai'azānā and Hadēfān 10 to make war on them. And having 11 laid down their arms, [our brothers] subdued them and 12 brought them to us with their camp-followers, 13 [and] 3112 cattle, 14 and 6224 (?) sheep and pack animals, 15 giving them cattle and 16 grain to cat, and beer and 17 wine and water to drink to the 18 full according to their number, 19 [that is to say] six tributary kings with their people, in number 4400. 20 They received each day 21 22,000 wheaten cakes and wine for 22 [four] months whilst they were bringing them to us. These 23 we allowed, having provided them with all kinds of food 24 and given them apparel, to depart, 25 and they settled in a district belonging to our 26 dominion, which is called Matlia. And we commanded 27 again that food should be given to them, and we 28 granted to the six kings 25,140 cattle. To 29 obtain the favour of my begetter, the invincible Ares, 30 I have set up to him one statue in gold, and 31 one in silver, and three in copper, for good (or benefit).

In the Sabaean and Ethiopic versions of this inscription the last paragraph, dealing with the dedication of the statues, is longer, and it is stated that they were dedicated to the gods 'Astar **OhtC:** and Behër **ThhC:**, or Madara **mgC:**, and to Mahram **mhC?**:, *i.e.* Ares. Then comes another paragraph containing a curse on the man who shall destroy, injure or overthrow what the king has set up there: he shall die and his offspring and posterity shall be rooted up out of the land. On the other hand the man who shall pay them honour shall be blessed. And the king prays that men shall tell the story of what he has done, and recount the glory of his city [Aksūm] for ever. He concludes by saying that he has brought to Mahram (*i.e.* endowed him with) a large piece of ground and an estate(?), **2mi: mlg.h:**.

Another important campaign of 'Ēzānā is made known to us by an inscription discovered by Littmann (No. 9). The king marched into districts to the east and south-east of Aksūm, and soon after he set up 'Aba'alke'ō **hhaan?** the king of the 'Aguēzāt **h2:17:** and his men came to meet him and brought him gifts. Marching on into 'Atāgau **h: 70:**, he collected camels and beasts of burden and men and women and food for a march of 20 days. On the third day 'Ēzānā discovered treachery in 'Aba'alke'ō, and he stripped him naked **lin:** and had him bound in fetters with those who carried his throne. 'Ēzānā went to several places, or sent his troops to them, and imposed his will on the peoples everywhere. The end of the inscription is mutilated, but it seems that the king was satisfied with his campaign.

The next campaign of 'Ezānā was undertaken for punitive purposes. It seems that the Sarane, a wild, lawless and disaffected people, whose kingdom was 'Afān, among their other hostile acts had attacked a merchant caravan and killed all the people in it. Where 'Afan was situated is not known, but it lay probably far to the south, so far from Aksum that its people were not afraid to carry on their lawless practices. 'Ezānā sent three of his armies against them, and he himself followed and joined them in 'Alāhā, and the usual slaughter took place. He then went on to attack four allied tribes of the Sarane, and captured the ringleader, 'Alita, and his two sons. A fierce fight took place, and hundreds of men and women were killed, and about two hundred men, women and children were taken prisoners. 'Ezānā carried off as spoil nearly thirty-two thousand cattle and about eight hundred beasts of burden. The campaign was very successful, and the king was so well satisfied that he set up a throne in Shado, and thanked his gods 'Astar and Beher and Meder for his victory, and gave to Mahrem one hundred cattle and fifty prisoners. The style of the narrative resembles that of the inscriptions of Hersatef and Nastasen, and it is probable that 'Ezānā treated the peoples of 'Afān in precisely the same way, and for the same reasons, as these Nubian kings had done a few hundreds of years earlier. The inscription is typical, and a transcript is given with an English translation.

#### INSCRIPTION OF 'EZĂNĂ (AIZANES) WHEN A PAGAN (Littmann, No. 10)

- I [ዔ]ዛና | ወልደ | አሌ(sic) | ዐሚዳ | ብእስየ |
- 2 [ሐ ሌን | ንጉሥ | አክሱም | ወዘ | ሕሜር |
- 3 [0] 11 | 22.83 | 01 | 107 | 01 | 10
- 4 ሔን ወዘ ጽያሞ ወዝ በጋ ወዝ ካሱ
- 5 [ወ]ልደ | መሕርም | ዘአይትመዋእ | ለ
- 6 [0]ር | ፀብኡ | ጸረኔ | መንግሥቶሙ | አ
- 7 [ፋ]ን | ሶቤ | ንፋዐን (sic) | ወቀተል (sic) | ንጋዲ
- 8 [ተ]| ወእምዝ| ፀበእናሁ | ወእምቀዳ[ሚ][|]
- 9 ፊነውነ | ስራዊተ | ስርዌ | መሐዛ | ወ
- 10 ሰርዌ | ዳኴን | ወሰርዌ | ሐራ | ወለሊ

```
II ነ ተለውነ ወኅደርነ ምግባእ መ
13 ነ ወቀተልዎ | ወፄወው ዎ | ወመሀር
14 ከም | ወቀተልነ | ሰዕኔ | ወጸወንቴ
15 ወጌማ | ወዘሕተን | አርበዕቱ | አን
16 28 | ወአኅዝነ | አሊታሃ | ምስለ | ክ
17 እኡ | ደቁ | ወኮን | ቅትለ | ዕድ | ዘአ[ፋ]
18 7 | <u>EFF</u> | 07717 | EFE | 077 | 27E |
19 $ዋ| ዕድ | ወአንስት ክበበ | 70ዘ | ዕ
20 ድ | ፵ | ወአንስት | ወደቂቅ | ፻፷ሯ | ወ
21 h1 072 | PUCh | AUP | CB7707
22 92 እንስሳ 0ውድ | ፰፻፳፻ | ወተ
23 መይጡ | ዳኅነ | ምስለ | እሕዛበ.ሆሙ |
24 ወተከሉ ( መንበረ | በዝየ | በሥዶ | ወ
25 አመሐ | 0ንዎ | ለዐስተር | ወለብሔ
26 ር | ወለምድር | ለአመ | በዘ | ንሥቶ | ወ
27 ነቀሎ | ውእቱ | ወብሔሩ | ወዘመዴ | ለ
28 ይተነቀል | ወይትነውት | አብሔሩ |
29 ለይሢእ | ወቀፋኩ | አኩቴት | ለመሕ
30 CP | 110AP.m | AUP | 2 | 02P | 2 |
```

#### TRANSLATION

- I 'Ezānā, the son of 'Ella 'Amīdā, of the family of
- 2 Halen, King of Aksum, and of Hemer (Himyar),
- 3 and of Raydan, and of Sab' and of Sal-
- 4 hēn, and of Şeyāmō, and of Begā, and of Kāsū,
- 5 the son of Mahram, who cannot be conquered by the
- 6 enemy. He made war on the Saranē, whose kingdom is 'A-
- 7 fan, after they had fought against us and killed a merchant
- 8 caravan. And then we made war upon them, first of all
- 9 we sent armies, the army of Mahazā, and
- 10 the army of Dākuēn, and the army of Harā, and then we
- II ourselves followed, and we encamped at the place where
- 12 the troops were assembled in 'Alāhā, and we made our soldiers

- 13 set out from there. And they killed, and made prisoners, and despoiled
- 14 them. And we attacked Sa'nē, and Ṣawantē,
- 15 and Gēmā, and Zahtan, four
- 16 peoples (or, tribes), and we took prisoner 'Alītā with
- 17 his two children. And a slaughter took place, of the men of 'Afān
- 18 503, and women 202, in all 705.
- 19 Of his camp-followers there were taken prisoners, men
- 20 40, and women and children 165, in all
- 21 205. As spoil were carried off 31,900 and
- 22 57 cattle, baggage animals 827. And [the king]
- 23 returned in safety together with his people.
- 24 And he set up a throne here in Shado, and
- 25 committed himself to the protection of 'Astar, and Beher,
- 26 and Meder (the Earth). If there be anyone who would overthrow him
- 27 and remove him, that person, and his land, and his race,
- 28 shall be overthrown and removed, and he shall be rooted out
- 29 of his country. And he (*i.e.* the king) offered as a thankoffering to
- 30 Mahram, who had begotten him, 100 cattle and 50 prisoners.

The last campaign of 'Ezānā, which is made known to us by the important inscription in Ethiopic published by Littmann (Aksām, Bd. IV. No. II), seems to have been the greatest of all his military expeditions. It was directed against the Nobā, *i.e.* the people who dwelt on the southern side of the Takaze or Atbarā, and on the Sēdā or Nile, and against the Kāsū or Kushites, or peoples of the regions which had once formed the kingdom of the Meroltic kings and queens. The Kāsū were old offenders, and the inscription suggests that they had been made subjects of the king of Aksūm at an earlier period, either by 'Ēzānā himself or one of his predecessors. The fragment of a Greek inscription found at Meroë and published by Sayce (*Trans. Soc. Bible Arch.*, vol. VIII. 1909, p. 190) states that a king of Aksūm had been to Meroë, and laid waste the country, and set up a statue to Ares, and that king may quite well have been 'Ezānā. Both the Nobā and the Kāsū had rebelled, and 'Ezānā was obliged to set out and crush the rebellion with a strong hand. The Noba had attacked the peoples of Mangurto, Khasa and other peoples who were under the protection of the king of Aksum, and believing that 'Ezānā would never take the trouble to cross the Atbarā, continued to do so with impunity. Thrice had they sworn with solemn oaths, presumably to 'Ezānā, not to attack those peoples, and thrice had they broken their oaths, and had killed the Black Folk and the Red Folk without the smallest justification or provocation. Complaints of their outrages had been made to 'Ezana at Aksum, and he had sent his officers to enquire into the matter, and when these reached the territory of the Noba, the rebels disarmed them by taking away their weapons of defence, and stole their goods and stripped them of everything they had. Time after time 'Ezana warned them, but his warnings fell on deaf ears, and their only answer was to curse the king and to rob and steal and murder as before.

'Ezānā marched to the Atbarā, and engaged them at the ford of Kemalke, but the fight was inconclusive, for they broke and fled, thinking in this way to escape his vengeance. But 'Ezānā pursued them and continued to do so for twenty-three days, during which he killed many rebels, and took prisoners and seized such spoil as came in his way; and his soldiers brought back to him after their attacks more prisoners and spoil. The Noba included people who were not merely naked savages, for some of them dwelt in houses made of sun-dried bricks, and some in houses made of reeds, and there were statues of gods in their temples. The Aksumite soldiers seized the Noba's stores of grain and food and their copper and iron and bronze (?) and their cotton trees and cast them all into the Nile. Thus it is clear that some of the Nobā were civilized to a certain extent, for they possessed the art of working in metals, and knew how to make bricks and to build houses. The mention of the cotton tree tut m.T is of great interest, and suggests that the Nobā cultivated the cotton tree (Gossypium arboreum) systematically, though it has always grown wild in many parts of Abyssinia and tropical Africa. The word survives in Amharic under the form of tett TT:, and Guidi identifies it with Gossypium vitifolium punctatum (Vocabolario, col. 834). A fight took place on the Nile

also, and many men "died in the water," *i.e.* were drowned. It seems that many of the Nöbā tried to escape in boats, for those which 'Ezānā's soldiers sank were crowded with both men and women.

Two chiefs, called Yesakā and Būtālē, who, disguised as merchants and mounted on she-camels, came as spies, and the notable who was with them, were captured by the king himself, and put to death. Five other chiefs called Danökö, Dagale, 'Anakō, Hawārī, and Karkarā and one priest were also captured, and were put to death. The priest was wounded in the general fight which took place at the capture of the party, and the soldiers stripped him of his clothing and took from him the little gold case in which he kept his fetish, and which was probably fastened to his body by a silver chain. After this 'Ezana fought a battle with the Kasu at the mouth of the Atbarā and captured many prisoners. On the following day he sent his troops up the Nile, and they destroyed the cities of 'Alwa and Daro, and laid waste all that portion of the island of Meroe. They killed many people, and captured prisoners, and threw numbers of the natives into the Nile, and then returned in peace, having conquered their foes by the might of the Lord of Heaven. Then 'Ezānā sent his soldiers down the Nile to lay waste the country of the Noba, who had captured the towns of Negus (?), Tabito and Fertoti; they advanced northwards as far as the country of the Red Noba, and then returned in peace. This done 'Ezana set up a throne at a place near the junction of the Atbarā with the Nile, probably on the right bank, where are the ruins of the famous old town of Ad-Dänias, in the name of the Lord of Heaven, Who, he acknowledges, had made him king. And to Him he gave thanks for his victory, and for what He had given to him, viz., 1387 men and women and children, killed or made prisoners, 10,560 cattle, and 51,050 sheep. In the last lines of the inscription there is no mention of 'Ezānā committing himself and his throne to the care and protection of 'Astar, Behēr, or Meder, and no record of a gift of lands and cattle and prisoners to Mahram, such as we find in the inscriptions which were set up by him when a pagan. On the contrary he readily admits that the Lord of Heaven had helped him, and he beseeches Him to stablish him in the kingdom which He had given to him. And he promises the Lord of Heaven that

he will rule his people with righteousness and justice and will not oppress them. Still more remarkable, he prays that his people will protect the throne which he has set up to the Lord of Heaven, and the land on which it rests. But following this prayer comes the curse on the man who shall overthrow or destroy the throne, and the old threat that he and his seed shall be rooted up out of the land. A transcript of Littmann's text of this very important inscription and a translation are here given.

### INSCRIPTION OF 'ĒZĀNĀ (AIZANES) WHEN A CHRISTIAN (Littmann, No. 11)

- ɪ [በ]ኀይለ | አግዚአ | ሰማይ | [ዘበ] | ሰማይ | ወምድር |መዋኢ | ለዘ | ኮነ | ዔ
- 2 [ዛ]ና | ወልደ | እሌ | ዐሜዳ | ብእስየ | ሐልን | ንጉሥ | አክሱም | ወዘ | ሕሜ
- 3 [C] | ወዘ | ረይዳን | ወዘ | ዕበአ | ወዘ | ዕልሔን | ወዘ | ጽይሞ | ወዘ | ባ.ጋ | ወ
- 4 [ዘ] | ካሱ | ንጉሥ | ነገሥት | ወልደ | እሌ | ዐሚዳ | ዘአይትሙ ዋእ | ለዐር |
- 5 [በ]ኀይለ | እግኪአ | ስማይ | ዘወሀበኒ | እግኪአ | ዘለ | ዘልፍ | ፍጹ[መ |]
- 6 [ይነግ]ሥ | ዘአይትመዋ[እ] | ለፀር | ቅድሜየ | አይቁም | ፀር | ወድኅሬየ |
- 7 [አ]ይትሉ | ፀር | በኅይለ | አግዚአ | ዙሉ | ፀበእኩ | ኖባ | ሶብ | አዕረረ[|]
- 8 [አ]ሕዛበ | ናባ | ሶቤ | ተመከሐ | ወኢይደለዉ | እምተከዚ | ይቤ | እሕዛ
- 9 [በ] | ኖባ | ሶቤ | ንፋዐ | እሕዛበ | መንጉርቶ | ወግሳ | ወባርያ | ወጸሊ[ም |]
- 10 [ሰ]ብአ | ቀይሕ | ፀብአ | ወአማሰን | ከዕበ | ወሥልስ | ለመሐ ላሁ | [ወኢ]
- II [አ]ክሪም | ይቀትል | አግዋሪሁ | ወተንባለን | ወሐዋርያን | ዘፌን ]
- 12 ውስ- | ሎቱ | ይስምዕዎ | ሂዶሙ | ወበርበሮሙ | ንዋዮሙ | ወስ ረቆሙ |

- 13 [ዅያ]ንዎሙ | ሶቤ | ልኢክየኒ | አስምዐኒ | ወአበየ | ኅይን | ወሐመየ
- 14 ወተጎለፈ | እምዝ | ፀበእኩዎሙ | ወተንሥእኩ | በኅይለ | እግዚአ |
- 15 ብሔር | ወቀተልኩ | በተከዚ | በመዕዶተ | ከመልኬ | ወእምዝ | **ን**ዮ| ወ
- 16 **ኢቆሙ | ወተለውኩ | ወትን | ዕሥራ | ወውሉስ | መዋዕለ |** 2C | 73H | 7
- 17 ቀትሎ | ወእፄውዎ | ወእመሀርኮ | በውእደ | ኅደርኩ | እንዘ | 29 0
- 18 ምሀርካ | ያንብአ | እሕዛብዮ | ዘወፈረ | እንዘ | አውዲ | አሀጉሪሁ |
- 19 ዘንድቅ | ወዘ | ሐሥር | ወይበረብሩ | እክሎ | ወብርቶ | ወኅደ.ኖ |
- ወና[ሕ]
- 20 🕴 ወያማስት | ሥዕለ | አብያቲሁ | ወመዛግብተ | እክል | ወጡፕ |
- ØЗ
- 2፤ ጸድፍዎ | ውስተ | ፈለን | ሲዳ| ወብኵኅ | ዘሞተ | በውስተ[|]
- ማይ [ ዘአ.[ያ]

- 22 አምር | ኍልቆ | ወእንዘ | እሕማሪሆሙ | ያሰዋሙ | እንዘ |

23 እ| ውስቴቱ| አንስት | ወዕድ | ወፄወውኩ | መገብተ | ክልኤተ |

24 መጽሑ | አዕይንተ | እንዘ | ይጸዐት | አርኩባተ | ወአስማቲሆሙ | 25 ይሰካ | ፩ | በታሌ | ፩ | ወአንገቤናዌ | ካብረ | ፩ | ወእለ |

26 ደኖከ | ፩ | ደንሴ | ፩ | አነከ | ፩ | ሐዋሬ | ፩ | ክርከራ | ፩ | ማሪ

27 ሰሎ | ወሰለብዎ | ቅዳደ | ብሩር | ወሕቀተ | ወርቅ | ከን | መገ

28 ምቱ | ፩ | ወማሪ | ፩ | ወበጸሕኩ | ካሱ | እንዝ | እቀትሎሙ |

g | 7 A |

ምቱ (?) | መንብት |

ሆሙ ፩ [አቍ]

ወእፄ ው ምሙ | በ

ብት | እለ |

- ምልአ | ሰብ

- 29 መኅበርተ | አፍላግ | ዘሴዳ | ወተከዚ | ወበሳሂተ | በጸሕኩ | ፈነው
- 30 [ኩ] መራደ ሰርዌ መሐዛ ወሰርዌ ሐራ ወደመወ ወሬ ልሐ ወጽራእ

- ግንየ | ሊተ | ፀ 48 ርዮ| በጽድቅ | ወበርትዕ | እንዘ | ኢእዔምፅ | እሕዛበ | ወአመሕፀ
- A.T | OCP [ ] ] 47 ለይማእ | ሊተ | ወእደ | ሖርኩ | ከመ | ዮም | ሞአ | ሊተ | ወአ
- t sic h 46 ግዚአ | ስማይ | የጽንዕ | መንግሥትየ | ወከመ | ዮም | ሞአ
- nne 45 ለ | እግዚአ | ስማይ | ዘውእቱ | አርደአኒ | ወወሀበኒ | መግንሥ
- 821 44 ፰ [ ] ወበግዕ | ሯዋ፻፻፶ | ወተከልኩ ] መንበረ | በዝየ | በሠዶ |
- ŹΪ 43 ፻፰ | ወኮነ | ደዋ | ወቅትል | ፲፻፫፻፹፯ | ወምሀርh | ለሀም
- 227D 42 ወቅትለ | ዕድ | ፳፻፪ | ቅትለ | አንስት | ወደቂቅ | ፻፺፯ [|] ከነ |
- 41 71LK | 179 | 29 | 0c | 8710 | 29 | k3h7 | 0716 | h7 |
- 116.8 0 40 ዘተከዜ | አንጻረ | ሀንረ | ንድቅ | ዘውስጠ | ዛደሴት | ዘወሀበኒ | እ
- ዚአ | ስ 39 ማይ | ወተከልኩ | መንበረ | ውስቴተ | መካበርተ | አፍላግ |
- አተዉ |እ 38 ሕዛብየ | የውዎሙ | ወቀቲሎሙ | ወመህሪከሙ | በጎይለ | እግ
- the 8 37 ፍርቶቲ | ፩ | ወበጽሑ | እስከ | ደወለ | ኖባ | ቀይሕ | ወዳጎን |
- 36 ሐመር | ፬| ንጉስ | ፩ | አህጉረ | ንድ(?)ቅ | ከስሱ | ዘኖባ | ንሥአ |
- 35 ስርዌ | ስበራት | ወፈልሐ | ወጽራእ | መትሕተ | ሲዳ | አህጉረ | 41 PP
- 34 [ዚ]አ | ብሔር | ወእምኔሁ | ፈነውኩ | ስርዌ | ሕሌን | ወሰርዌ | ለኬን | ወ
- ይለ | እ[9]
- 33 ማይ | ወዳጎነ | አተዉ | አፍሪሆሙ | ፀሮሙ | ወመዊኦሙ | በኅ
- ወ-ስቴተ |
- 32 ዘንድቅ | አልዋ | ፩ | ደሮ | ፩ | ወቀተሉ | ወፄወወ. | ወአጽደፉ |
- わりひとい |
- 3፤ [መ]ለዕልተ | ሲዳ | አህጉረ | ንድቅ | ወዘ | ሐሥር | አስማተ |

- 49 ጉ | ዘመንበረ | ዘተከልኩ | ለእግዚአ | ሰማይ | ዘአንገሥነ | ወለም
- 50 ድር | ዘይጸውሮ | ለአመቦ | ዘነቀሎ | ወአማሰኖ | ወነሥቶ | ውእቱ | ወ
- 5፤ ዘመዷ |ይሥረ[ው]| ወይትንቀል | አብሔር | ይሥረው | ወተከ ልኩ | ዘመ
- 52 ንበረ | በኅይለ | እግዚአ | ሰማይ

#### TRANSLATION

- I By the power of the Lord of Heaven, Who in heaven and upon the earth is mightier than everything which exists,
- 2 'Ezānā, the son of 'Ella 'Amīdā, a native of Halen, king of Aksūm and of
- 3 Hemēr (Himyār), and of Raydān, and of Saba, and of Salhēn, and of Seyāmō, and of Begā, and of
- 4 Kāsū, King of kings, the son of 'Ella 'Amīdā, who is invincible to the enemy.
- 5 By the might of the Lord of Heaven, Who hath made me lord, Who to all eternity, the Perfect One,
- 6 reigns, Who is invincible to the enemy, no enemy shall stand before me, and after me
- 7 no enemy shall follow. By the might of the Lord of All, I made war upon Nöbä, for the peoples of Nöbä had rebelled and
- 8 had made a boast of it. And "they (*i.e.* the Aksūmites) will not cross the river Takaze," said the peoples
- 9 of Nōbā. And they were in the habit of attacking the peoples of Mangurtō, and Khasā, and Bāryā, and the Blacks,
- 10 and of making war upon the Red peoples. And twice and thrice had they broken their solemn oaths, and had
- 11 killed their neighbours mercilessly (or, without sufficient reason), and they had stripped bare and stolen the properties of our deputies and messengers which I had
- 12 sent to them to enquire into their thefts, and had stolen from them
- 13 their weapons of defence. And as I had sent warnings to them, and they would not hearken to me, and they refused to cease from their [evil] deeds, and heaped abuse upon me

- 14 and then betook themselves to flight, I made war upon them. And I rose up in the might of the Lord of the
- 15 Land (*i.e.* God), and I fought with them on the Takaze, at the ford of Kemalkē. Thereupon they took to flight, and would not
- 16 make a stand. And I followed after the fugitives for twenty and three—23—days,
- 17 killing [some], and making prisoners [others], and capturing spoil wherever I tarried. Prisoners and
- 18 spoil my people who had marched into the country brought back to me. Meanwhile I burnt their towns [both]
- 19 those built of brick and those built of reeds, and [my soldiers] carried off its food, and its copper, and its iron, and its
- 20 brass (?), and they destroyed the statues (or pictures) of their houses (*i.e.* temples), and the treasuries of food, and the cotton trees, and
- 21 cast them into the River Sīdā. And there were many [men] who died in the water, their
- 22 number being unknown to me; and they (*i.e.* the soldiers) sunk their ships in the river whilst crowded with people,
- 23 there being on them both women and men. And I captured two chieftains-2-who
- 24 had come as spies riding on she-camels, and their names were
- 25 Yesakā—I—[and] Būtālē—I—; and I captured an Angabēnāwī nobleman—I—. And these died: the chieftains
- 26 Danōkō—1—, Dagalē—1—, 'Anakō—1—, Hawārī—1—, Karkarā—1—, their lord (*i.e.* priest)—1—, whom [the
- 27 soldiers] had wounded, and they took away from him a *kedāda* of silver and a small case [made of] gold. The chieftains who
- 28 died were five—5— and one priest—1—. And I came to Kāsū and I fought a battle and made prisoners of its people at
- 29 the junction of the Rivers Sīdā and Takaze. And the day after I arrived I sent out
- 30 to raid the country, the army Maḥazā, and the army Ḥarā, and Damawa, and Falḥa and Ṣerā'

- 31 upstream of Sīdā, and the cities built of brick and those of 1eeds. The names of the cities
- 32 built of bricks were 'Alwā—1—[and] Darō—1—. And they killed, and captured prisoners, and cast [people] into the
- 33 water, and they returned safe and sound, having terrified their enemies and conquered them by the might of the Lord
- 34 of the Land. And after that I sent the army of Halēn, and the army of Lakēn, and
- 35 the army of Sabarāt, and Falha and Şerā' down the Sīdā [against] the towns of Nöbā which are [made of]
- 36 reeds-4 towns-Negūs-1-. The towns built of bricks which the Nöbā had taken were Tabītō-1-[and]
- 37 Fertōtī—1. And my peoples arrived at the frontier of the red Nōbā and they returned safe and sound,
- 38 having captured prisoners and slain the Nobā and taken spoil from them by the might of the Lord of
- 39 Heaven. And I planted (*i.e.* set up) a throne in that country at the place where the Rivers Sīdā and
- 40 Takaze join opposite the town with brick houses which..... the island. The things which has given me
- 41 the Lord of Heaven are: men captives 214, women captives 415, total of captives 629.
- 42 Men slain 602, women and children slain 156, total of slain 700 [and]
- 43 58. Total of prisoners and slain 1387. The spoil: cattle 10,500
- 44 [and] 60, sheep 51,050. And I planted (*i.e.* set up) a throne here in Shādo by the might of
- 45 the Lord of Heaven, Who has helped me and given me sovereignty.
- 46 May the Lord of Heaven make strong my kingdom! And as He has this day conquered for me my enemy
- 47 may He conquer for me wheresoever I go. And as He has this day conquered for me, and has overthrown for me my
- 48 enemy, [I will rule] the people with righteousness and justice, and will not oppress them. And may they preserve (or, keep in safety)
- 49 this throne which I have planted (*i.e.* set up) for the Lord of Heaven, Who has made me king, and

17

ΒI

50 the earth which carries it! And if there be anyone who shall remove it, and destroy it, and overthrow it, he and

51 his kinsfolk shall be rooted out, shall be removed from the land and be rooted out. And I have planted (*i.e.* set up)

52 this throne by the might of the Lord of Heaven.

The most important fact that comes to light from the inscriptions of 'Ezānā is that he was the king of Aksūm who, about the year 340, embraced Christianity and made his kingdom Christian. This historical fact and the native Abyssinian tradition can be made to harmonize, if in any way the names 'Abrehā and 'Aşbehā can be regarded as names of 'Ezānā. 'Abrehā can hardly be a corruption of 'Ezānā, but it may be a second name of this king, and we know that many Abyssinian kings had two names, and in late times three. We also know that King Kālēb was also called "'Ella 'Aşbehā," and 'Aşbehā or 'Ella 'Asbehā may have been a second, or third name of 'Ezānā. The Abyssinians also say that 'Abrehā and 'Asbehā rebuilt Aksūm, but this is what 'Ēzānā did, and there cannot have been three kings ruling at Aksūm at the same time and all engaged in rebuilding the city. 'Abreha, 'Asbeha and 'Ezănă may be one and the same person, but if they are it is very strange that the Chronicles never mention the name 'Ezānā or include it in their lists of kings.

Little more is known now of the history of Abyssinia during the period 360-580 than was known to Dillmann, whose description of the material available was comprehensive and practically final. (See his Ueber die Anfänge des axumitischen Reichs, Berlin, 1879, and Zur Geschichte des axumitischen Reichs im vierten bis sechsten Jahrhundert, Berlin, 1880.) The names of nine or ten kings are found on coins, viz. Gersem, Yathlia (?), Ochlas (?), Anaapheon (?), 'Ella Gabaz, Joël, Wazënā (?), 'Armaḥ or 'Armaḥ Sagad, Ḥatazā and Mḥygsn, but of these only two, 'Ella Gabaz and 'Armaḥ, are found in the King Lists. The Chronicle published by Basset (p. 97) and a King List in Brit. Mus. MS. Orient. 821 say that

> 'Abrehā begot 'Asfeḥ. 'Asfeḥ begot 'Arfed. 'Arfed begot 'Amsē. 'Amsē begot Sala'adōbā. Sala'adōbā begot 'Al'āmēdā.

In other words only five kings reigned between A.D. 360 and 480, and of these little or nothing is known. But from other Chronicles we learn that during this period several other kinglets ruled over a part of Abyssinia. Among these were 'Ella 'Abrehā, 'Ella 'Asbehā and 'Ella Shāhel, three brothers who reigned together from about 356-370; they divided the day into three equal parts, and each king was king absolute during his part of the day. After 'Ella Shāhel we have 'Ella 'Adhānā (14 years), 'Ella Rete'a (1 year), 'Ella 'Asfeh (1 year), 'Ella 'Asbehā (5 years), 'Ella 'Amīdā (16 years), 'Ella 'Abrehā (6 months), 'Ella Shāhel (2 months), and 'Ella Gaboz or Gobaz (2 years, about A.D. 392). It is said that 'Ella Gobāz killed his predecessor and married by force the princess 'Admas, and proclaimed himself king. He became infatuated with the beautiful pagan queen of a neighbouring district who was called Lāb, and married her. A brother of Oueen 'Admās rose up and slew 'Ella Gobaz and Queen Lab, and became king under the name of 'Ella Shāhel (III ?), or 'Ella Sēhal **hhhhh** (A.D. 394). He was followed by 'Ella 'Arbeha and 'Ella 'Adhānā (16 years), 'Ella Şaham (28 years), 'Ella 'Āmīdā (12 years), 'Ella Shāhel (2 years), 'Ella Sebāh (2 years), 'Ella Saham (15 years), 'Ella Göbaz (21 years), 'Agabe and Lewi (2 years, A.D. 474-5?). It will be seen that many of these kinglets bore the same name, and these should be distinguished by the numbers I, II, etc., but it is, owing to the confusion in the King Lists and the various spellings of the names, impossible to be certain about the order in which they succeeded. Lēwi's successor, 'Ella 'Amīdā (IV?), reigned 11 or 14. years.

#### 'AL'ĀMĒDĀ, OR 'ELLA 'AMĪDĀ

The principal event in the reign of 'Al'Amēdā was the arrival of the Nine Saints from Byzantium (Rõmyā), who reformed the Faith. These were Abbā 'Alēf, Abbā Ṣeḥmā, Abbā 'Aragāwī (or Michael), Abbā 'Afṣē, Abbā Garīmā, Abbā Panṭalēwōn, Abbā Līķānōs, Abbā Gūbā and Abbā Yemʿātā. They came, as Guidi has shown, from Syria or that neighbourhood, and were Monophysites, and it was they who translated the Scriptures into Gĕ'ĕz or Ethiopic, built churches and monasteries, and established Christianity on a firm base in Abyssinia. Salt, and others following him, have

17-2

confounded the Nine Saints mentioned above with the company of ecclesiastics who went with John, the Almoner of the Church of St John at Alexandria, to Arabia, not to Abyssinia. According to Theophanes (Chronographia, vol. I. p. 260 ff.) and Assemānī (Bibl. Orient., tom. I. p. 260 ff.), a king of Ethiopia called Aidog, or Aidoug, or Adad marched into Arabia and defcated Dinmus, or Damianus, the Jewish king of the Himyarites, after a fierce battle. He then wrote to the Emperor Justinian and asked him to send a bishop and a number of priests into Himyär to convert the people to Christianity. John of Alexandria was chosen by the emperor, and he and his party went to Arabia according to his instructions. Theophanes says they went there in 521, and they may have done so, but the fact is that he has got his names and facts all wrong. El-'Asbehā, or Kāleb, king of Aksūm, did fight a battle in Arabia against the Jewish king Dhū Nuwās, but it was many years later, as we shall see, and he did so because Dhū Nuwās was persecuting the Christians of Najran. Many kings of Aksum found it necessary to go to Arabia and chastise the kings of Yaman and Himyär because they plundered the royal trading caravans and so robbed the king of Abyssinia of his revenue, but the story told by Theophanes is probably apocryphal. The Ninc Saints, in reality, being dissatisfied with the decisions of the great Councils at Ephesus (431) and Chalcedon (451), fled to Abyssinia for refuge, and it was no royal command that sent them there. Tradition says that Abbā Garīmā was taken from Alexandretta to Abyssinia in a single night by the Archangel Gabriel, and that later he was translated to heaven. Abba Līķānos is said to have been the priest who baptized Queen Candace, so that when he came to Abyssinia with 'Aragāwī he must have been about 420 years old. This is a good example of the anachronisms which are met with in Ethiopic literature.

'Al-'Amēdā was succeeded by Yā'kōb (Jacob) and Dāwīt (David), who reigned together (3 years), 'Armāh I (?), who reigned 14 years, 6 months and 10 days (489-503), and by Zītānā (2 years). This last king has, curiously enough, been confounded by some writers with 'Ēzānā, who reigned about 150 years before the time of Zītānā, and they have attributed to him the conquest of Himyār, Nōbā, and Kūsh and other countries, which it was quite impossible for him to effect in his short reign of two years (504-5). An extraordinary native tradition says that Zītānā was followed by one Yā'ķōb, who because of his shocking cruelties and wickedness was called "'Arwē," *i.e.* "Beast" or "Serpent," and who reigned 9 years. The country was delivered from this monster by 'Ella'Aṣbehā (IV ?), in whom Ludolf rightly saw the "Elesbaan" of Cosmas (McCrindle, Bk. II. 141 (p. 55)) and the "Elesbaas, Elesbaas, and Elesboas" of ecclesiastical writers. 'Ella 'Aṣbehā marked the defile in which the monster lived, and he lighted a huge fire at each end of it, and lined the two sides with rows of soldiers. 'Arwē made a frantic effort to escape by leaping through the fire at one end of the defile, and as he did so 'Ella 'Aṣbehā slew him with his sword, and became king about A.D. 514.

### 'ELLA 'AȘBEHĂ **λλ: λχηλ:** = Ελλατζβααο, or Ελεσβααν, ALSO KNOWN AS KĂLĒB

'Ella 'Asbeha was a son of Zītānā, and reigned from 514 to 542. He is also called Constantine \$1m3m. fit, and David, and Kaleb ክውብ :. He had two sons, Beta 'Esra'el ቤተ፡ እስራኤል and Gabra Maskal **PAL**: Maskal **PAL**: It has already been seen in the inscriptions of 'Ezānā that the Abyssinians in his reign claimed hegemony not only over the parts of Arabia near the Straits of Bab al-Mandab, but also over Himyar, and they continued to do so in the 6th centurv A.D. In 523 Himyār was ruled by an Arab, who had adopted the Jewish religion, called Dhū Nuwās, and this vassal of 'Ella 'Asbehā was striving by every means in his power to free himself from the overlordship of the king of Abyssinia. Dhū Nuwās hated Christians in general, and especially those who lived in Nāgrān **5943**:, a populous city of Himyār, and he and his officers slew men, women and children mercilessly, burnt their houses and crops, and inflicted frightful cruelties on them. Neither the old nor the young was spared, and Christian virgins were raped, tortured and burnt with every refinement of cruelty that malice and cunning could suggest. The news of these atrocities was carried swiftly to all parts of the Christian East. Timothy, Patriarch of Alexandria, wrote to 'Ella 'Asbeha, and incited him to wage war against Dhu Nuwas. Meanwhile a Jew called Daus went to Dhū Nuwas and

told him that the people of Nagran had killed two of his sons, and Dhū Nuwās set out forthwith for Nāgrān and massacred every one he could find. But a native of Nagran managed to escape, and he fled to 'Ella 'Asbehā and described the massacre to him, and showed the remains of an Evangeliarium, which he had saved from the fire. The king said, "I have enough men, but no ships. I will write to the Emperor [Justin] and ask him to send me ships to transport my soldiers to Arabia." As he knew that the Greeks were enemies of the Persians, to whom the Himyarites had allied themselves, he felt sure that he would receive a favourable answer. For this story as told by Hishām ibn Muhammad, see Noldeke, Geschichte der Perser, Leyden, 1879, p. 187. 'Ella Asbehā collected an army of 120,000 men, and Justin sent 60 ships to the port of Gabaza, the modern Gamez, near Adulis. 'Ella 'Asbeha sent 15,000 Abyssinians by land to prepare a place for disembarking, but after thirty days' march over the mountains they failed to appear, and were of no assistance. At length, at Pentecost in the year 525 'Ella 'Asbehā embarked with his soldiers, and in spite of the obstacles which Dhū Nuwās put in the way succeeded in landing with all his army. He attacked the Himyarites with success, and marched on, took the town of Takhar, the Yamanite capital, seized Dhū Nuwās, wounded him with his own hand, and the Jewish chief rode his horse into the sea and was drowned. 'Ella 'Asbehā then re-established Christianity in the land, and built churches, and made a Christian called Abramios governor of Yaman, and gave him a force of 10,000 men to keep order in the country. The chief authorities for the history of the martyrs of Nagran are the "Martyrdom of Saint Arethas" in Greek, and the Ethiopic texts published with Portuguese translations by F. M. E. Pereira in his Historia dos Martyres de Nagran, Lisbon, 1899. See also Guídi, La Lettera di Simone (Acad. dei Lincei, tom. VII. p. 509); Carpentier, De SS. Aretha et sociis martyribus Negranae in the Acta Sanctorum, October, tom. x. p. 728 ff.

In the King Lists we read "Tāzēnā begot Kālēb. By the prayer of Abbā Panțalēwon the earth split open when he was waging war against the king of Sābā, the Jew, who slew the martyrs of Nāgrān, and whom God brought into the hand of Kālēb. He took vengeance for the blood of these martyrs, and he conquered him, and killed him, and destroyed all his army and towns." The Ethiopic text of this extract is given by Pereira (op. cit., p. xlii) from the Life of Abba 'Aragawi. A legend common in Abyssinia explains the splitting of the earth thus: Kaleb wanted to get into Arabia but had no ships in which to cross the Red Sea. Abbā Panțalēwon prayed to God, Who split the earth, and Kālēb descended into it and traversed a passage under the sea until he came to the neighbourhood of Mount Sinai. Here he came up to the surface and made his way to the sea-coast, where he found a ship, and so was able to reach the Ilimyar territory. He fought a great battle, conquered his enemy, who is here called Finhas, **ሬንሓስ**:, *i.e.* Phineas, and killed him and restored the authority of the Abyssinians in Arabia. (See the Eth. Synaxarium, Genbot 20.) Much light on the period of the introduction of Christianity into Yaman is afforded by the Syriac work Kethabha dhe Himyaraye, which has been edited by Prof. Axel Moberg of Lund, and a good summary of its contents by Conti Rossini will be found in the Rivista, Rome, 1922, tom. IX. p. 426 ff.

Having restored order in Yaman 'Ella 'Aşbehā appointed as governor of Himyar an Arab Christian called Ariat, and made him agree to pay an annual tribute. This done he returned to Abyssinia with a vast amount of spoil, all of which he gave to his army. In 531 war broke out between Abramios, i.e. 'Ella 'Abrehā, governor of Yaman and Ariāț, governor of Himyar, who decided to settle their dispute by a duel in the presence of their armies, During the fight Ariāt succeeded in slashing 'Abrehā across the face with his sword, and won the duel. As 'Abreha ever after carried the mark of the sword cut on his face he was nicknamed "'Abrehā the scarred" (Al-Ashrām). Soon after the duel 'Abrehā murdered Ariat and so became the sole lord of Yaman, and refused to pay tribute to 'Ella 'Aşbehā, whom Tabarī calls the "Nagāshī," i.e. 12"L: Having made fruitless attempts to reduce 'Abrehā to submission the Nagāshī decided to confirm his authority, and made him king of Yaman. Thereupon 'Abrehā assumed the title of "King of Abyssinia."

Soon after 'Ella 'Aşbehā returned to Aksūm, he retired from the world, and having sent his royal crown to Jerusalem to be suspended near the grave of our Lord, **whnAA: Chi-: Liw: L. fo**: **A**AP: how: **GAPA**: **A**IL: **A**IL**A**:, he became a monk, and either assumed, or was given by his subjects the name of Kālāb. He was not the first king of Aksūm to bear this name, for the writer of the Periplus says that in his time (A.D. 56) the Túpavvos of Saue was called Xo $\lambda a\iota\beta os$ . Several coins of 'Ella 'Asbeha are known and full descriptions of these will be found in Pereira, Martyres de Nagran, p. xlvi f., Littmann, Aksūm, Bd. I. p. 53; Schlumberger in Rev. Numismatique, 1886, p. 356; Prideaux in Numismatic Chronicle, 1884, p. 217, etc.

The place near Aksum which has been said to be the entrance into the earth miraculously made for Kālēb is known to-day as "'Enda Kālēb," or the tomb of Kālēb. It was first described by Tellez (Historia, Bk. I. chap. 32), and next by Lord Valentia (Voyages, vol. III. p. 80 f.) and Ruppell (Reise, Bd. II. p. 276), and was excavated by the German Expedition to Aksūm (Bd. I. p. 10 ff.). The "House of Kālēb" is approached by a sloping corridor about 25 feet long, and crossing a narrow hall or vestibule 24 feet long and 7 feet wide, the visitor sees in front of him three rectangular chambers, the walls of which descend into the ground to a considerable depth. Tradition says that Kālēb and his son Gabra Maskal were buried here, but the good and massive work which is seen in many parts of these tombs suggests that they were excavated under Greek influence, and are pre-Christian. For a ground plan of the three chambers see Pereira, op. cit., p. liv. In the Liber Axumae (ed. Conti Rossini, p. 5) mention is made of the house of Kālēb and of his son Gabra Maskal, built in the heart of the earth, with its obelisks; its exterior is visible at the present day. The interior is said to be filled with gold and pearls, and the writer says that he has seen pearls brought out through the crevices in the rock by means of a stalk of grass moistened by spittle.

#### BETA 'ESRA'EL BT: ANGLA:

Bēta 'Esrā'ēl was the eldest son of Kālēb, and seems to have been the governor of Adwa (Adowa) during his father's lifetime, and it was he, probably, who was compelled to acknowledge 'Abrehā al-Ashrām as king of Yaman, and to admit his arrogant claims to sovereignty, at all events for a time. The Abyssinian

Chronicles know nothing about him, and in some of the King Lists his name is altogether omitted. Coins of Betā 'Esrā'ēl were found by Parabeni.

#### GABRA MASKAL ግብረ፡ መስቅል፡ the "Servant of the Cross"

Gabra Maskal was the second son of Kālēb and succeeded his brother Bēta 'Esrā'ēl probably about 550. One King List says that he reigned 14 years, but some think that his reign was much longer, and believe that he did not die until between 570 and 580. He and his bother seem to have resigned themselves to their loss of the overlordship of Yaman, for 'Abrehā al-Ashrām, who had usurped the sovereignty in Arabia, had begun to attack the Himyarites and others on his own account, and he did not share the loot which he took with the Nagāshī. There is little doubt that Gabra Maskal would have gone to Yaman and crushed the usurper, but he had no ships, and there was no one ready to help him in this respect as his father was helped. Thus it fell out that when Justinian applied to him for help in diverting the silk caravans from Arabia to Abyssinia, he was obliged to confess that he had no navy. Gabra Maskal was a devout Christian, and he endowed the Church at Aksum which had been founded by 'Abrehā and 'Asbehā ('Ēzānā?). with many estates. Two of his great benefactions are described in the Liber Azumae (ed. Conti Rossini, p. 21). His reign was peaceful, and as he conducted no wars trade flourished and the country was prosperous. Thus he had abundant means at his disposal for building churches, and he is said to have built the church of Abbā Germā. The Chroniclers relate that during the reign of Gabra Maskal, Yārēd, the deacon, compiled the great "Mazgabā Deggwā" or "Treasury of Hymns" of the Abyssinian Church. According to a legend he was taken up to Paradise where he learned the "plain song" of heaven, and when he returned to earth he taught it to the people. He grouped the hymns according to the seasons of the year, and he attached to each hymn notes indicating which of the three tones was to be used in singing it. He had a beautiful voice, and one day when he was singing to Gabra Maskal, the king was so ravished by the sounds that he let his spear drop, and the head of it transfixed Yārēd's foot to the ground. Yārēd was so intent upon his singing that he never noticed

where the head of the spear was until his song was ended. Yārēd founded the Monastery of Dāmō, and became an anchorite in the desert of Samēn, where he died. For descriptions of the contents of the Deggwā **G**?: see Wright, *Catalogue of the Ethiopic MSS*. No. 174, etc. Gabra Maskal was buried in a tomb near that of Kālēb, and from the colossal size of the sarcophagus, which was seen by Bent (*Sacred City*, p. 194) and is described in detail by Littmann (*Aksūm*, Bd. II), it is thought that he was a man of enormous size. But this is very uncertain, for sarcophagi were made large enough to hold wooden coffins.

Abyssinia seems to have been peaceful enough during the reign of Gabra Maskal, but in Arabia there was no peace. Ariāț, governor of Himyar, was a belligerent Christian and he burned with desire either to convert the pagan Arabs who lived in and around Makkah (Mecca), or to destroy them and their city. His real object was to get possession of the offerings which the pilgrims made in Makkah. He made an attack upon Makkah, but failed to achieve his purpose and was driven off. Meanwhile 'Abrehā al-Ashrām, governor of Yaman, was fired with Christian zeal, and filled with the desire to prevent pilgrims going to Makkah, and with the object of providing a counter attraction for them, he built a "Kalīs," i.e. ἐκκλησία, in San'ā, the like of which existed nowhere else in the world. And he wrote to the Nagāshī, the king of Abyssinia, saying that he had built for him a church, the like of which had never been built before for any king, and that he would never rest until he had made the Arab pilgrims flock to it instead of to Makkah. He also wrote to the emperor and asked him to help him, and the emperor sent to Yaman artificers, and marble and mosaics, and the church was decorated with gold and colours. When the Arabs heard what 'Abrehā had written to the Nagāshī they were filled with wrath, and a certain man of the Fukaim, who belonged to the Malik branch of the Kinana tribe, went to Yaman, and having gained access to the innermost part of the church of 'Abrehā defiled it and departed. On hearing of this 'Abrehā was enraged, and he determined to go and destroy the temple of Makkah, and he ordered the Abyssinians to make ready for battle, and to set out on the way taking the elephants with them. On the road Dhu Nafar and his people offered resistance, but his Arabs were vanquished and he was captured and brought before 'Abreha, who spared his life.

The next to oppose 'Abreha was Nufail ibn Habib Chath'ami, and the Shahran and Nahis Arabs, but his forces were scattered and he was also taken prisoner. 'Abrehā spared his life and made him his guide. When he came to Taif, Mas'ud and a host of the Thakif Arabs came out and tendered their submission, and offered to go with him to help in the destruction of the Ka'bah at Makkah; in this way they saved their own temple Al-Lat. When 'Abrehā reached Mughammas he sent an Abyssinian called Aswad ibn Maksūd with a company of horsemen against Makkah, and they drove back to him the cattle of the men of the Koraish tribe, who were in charge of the city, and 200 camels that belonged to 'Abd al-Muttalib, the head of the Koraish. Then 'Abrehā sent a Himvarite called Honāta to Makkah, and bade him ask for the chief of the town and to tell him that 'Abrehā had not come to fight with the people of Makkah, but to destroy their temple. When 'Abd al-Muttalib heard this he declined to agree to 'Abrehā's proposal, even though the men of Makkah were not in a position to fight with him, and at Honāta's request went to 'Abreha's camp. When 'Abd al-Muttalib arrived in the camp he saw his old friend Dhū Nafar there, and asked his help. Dhū Nafar said he could do nothing, but that he knew Unais, the leader of 'Abreha's elephant, and would get him to obtain for him an audience of the king. This Unais did, and 'Abd al-Muttalib asked the king to give him back his 200 camels. And 'Abrehā said, "Dost thou speak of 200 camels and say no word about the sanctuary of thy father and thyself which I have come to destroy?" And 'Abd al-Muttalib said, "I am the lord of my camels, but the temple has its own Lord Who will protect it." Said the king, "He cannot protect it against me," and the chief of Makkah said, "That we shall find out; only give me back my camels"; after this he went back to the city and ordered all the people to fly to the hills and take refuge among the rocks. Then he fastened a ring on the door of the Kabah, and having called upon God to protect His House he and the other Koraishites betook themselves to the hills. On the following day 'Abrehā set out on his elephant Mahmūd to destroy the Ka'bah, but when he came in front of the building Nufail

secretly whispered in the ear of the elephant and told him to kneel down, which the beast promptly did, and nothing would make it stand up, for words and blows had no effect upon it. When they turned the elephant to the south, or north, or east, he would stand up, but towards the Kabah he would not go. At the same time God sent flocks of birds like swallows to Makkah, each carrying three stones, one in his beak and two in his claws, about the size of a cherry or a pea. They dropped these stones on 'Abrehā's soldiers, and wherever one fell on a man pustules broke out on him and his flesh putrefied and he died quickly. In other words smallpox broke out among 'Abrehā's troops, and when they realized the deadly character of the disease they fled with their king from Makkah. According to one Arab version of the story 'Abrehā was attacked by the disease and died before he returned to Yaman: according to another he returned to Yaman and continued to rule for several years. The elephants were attacked by the disease, and of the thirtcen that accompanied 'Abrehā, only Mahmūd, the elephant that refused to march against Makkah, escaped. 'Abd al-Muttalib returned to his city and found the Ka'bah intact, and from that time onwards all the Arabs believed that a miracle had been wrought by God on its behalf. In Arab literature 'Abrehā's attack on the city is known as the "Battle of the Elephant" which took place in the year 570, the year in which Muhammad was born. Mention of the episode is made in the Kur'an, chap. cv, and see the notes on the subject in the Introduction to Sale's Translation. For the various accounts of Arab writers see Noldeke, Geschichte der Arabes, p. 200 ff.

When the Nagāshī recognized 'Abrehā as king of Abyssinia and Yaman, he sent to the house of Abu Murra, the son of Dhū Jazan, and seized his wife Raiḥāna, the daughter of 'Alķama, and she bore him a son called Masrūķ and a daughter called Basbāsa (Ibn Isḥāķ in Nöldeke, *op. cit.*, p. 197). But he had other sons, among them Abū Jaksūm, who succeeded to the throne after his death. Jaksūm was succeeded by his half brother Masrūķ, who was killed by Wahriz in the reign of Khusrau, the son of Kawādh. The rule of the Abyssinian kings over Yaman lasted 72 years: Ariāt 20 years, 'Abrehā 23 years, Jaksūm 19 years, and Masrūķ 12 years. Even before the death of Masrūķ a rebellion broke out

headed by Dhū Jazan, a Yamanite noble, and his son Saif ibn Dhū Jazan, the husband of the beautiful woman Raihana, who bore him a son called Ma'adī-karib, led the Yamanites to victory. When he died the Yamanites under Saif ibn Dhū Jazan again rebelled, and after his death his son Ma'adī-karib succeeded in destroying the power of the Abyssinians in the land (578). When he had reigned about 20 years his Abyssinian bodyguard murdered him, and set upon the throne 'Abreha, a son of Ariat, who reigned for one or two years (598). The Yamanites then applied to the Persians for help, and Khusrau II Parwez (590-Feb. 628) sent an army to assist them. The Persians came and seized the country for themselves, and the Abyssinians that were left in it were killed or driven out, and Yaman and Himyar became provinces of the Shah's Empire, and paid an annual tribute. Persian merchants followed the army into Arabia, and passed over into Abyssinia, where they greatly improved the trade of the country, not only to their own advantage but to that of the natives. Evidences of Persian influence are visible in buildings, and many of the patterns in textile fabrics that are most beloved by the natives are of Persian origin.

#### THE PERIOD FROM ABOUT 600-970

Of the history of this period the Abyssinian Chronicles can tell us nothing. The King Lists give the names of the following kings, but not the years of their reigns.

- I Kwāstanținos (Constantine)
- 2 Wasan Sagad (Bazagār?)
- 3 Ferē Shanāy, or Ferē Shernāy
- 4 'Adre'az (var. Adre'āzār)
- 5 'Akla Wedem (var. 'Akālā Wedem)
- 6 Germā Safar
- 7 Zergāz (var. Gergāz)
- 8 Degnā Mīkā'el (var. Dengnā Mīkā'ēl)
- 9 Bāḥr 'Ikelā
- 10 Gūm
- 11 'Asgwömgüm
- 12 Letern
- 13 Talātem
- 14 'Ödā Gōsh (var. 'Ōdā Sāsa)

- 15 'Ayzūr, who reigned half a day and was choked.
- 16 Dedem
- 17 Wededem
- 18 Wedem 'Asfarē, who reigned 150 years
- 19 'Armāh
- 20 Degnā Djān (var. Ged'ā Djān, i.e. Ged'ā the king)
- 21 'Anbasa Wedem
- 22 Delnā'ād, from whom the throne was taken and given to others who were not Israelites, *i.e.* the Zāgwē.

#### THE REIGN OF 'ARMĀĻ

During the early years of the 7th century Muhammad the Prophet was engaged in fierce controversy with the Koraish tribe who were keepers of the Ka'bah at Makkah, and were among the bitterest enemies of himself and his new doctrines. His converts belonged to the lower classes and many of them were weak and poor and slaves, and these the Koraish seized and imprisoned and tortured. Some were tied up in the desert and left all day in the heat of the sun without water, and among those who were so treated there was only one who did not recant, viz. Bilāl. As Muhammad's followers increased in number, the tortures inflicted on them became more and more severe, until at length the Prophet advised the sufferers to seek asylum in the "land of righteousness, wherein no one is wronged," i.e. Abyssinia. In 615 eleven men and four women fled from Makkah, and reached the port of Shu'eba (near Jiddah), where they embarked in two ships and were carried across the sea to Abyssinia, for half a dinar each (about five shillings). Men of the Koraish pursued them, but arrived after they had sailed. This was called the "First Hijrah" or "Flight" to Abyssinia, as distinguished from the later and more extensive emigration to that country. The Nagashi received the fugitives kindly, and they lived under his protection in peace and comfort , for three months; at the end of that time hearing that the Koraish were converted to Islām they returned to Makkah (615). Before they entered the city they heard that the rumour which had reached them was false, and when they came to their houses their persecution became more strenuous than before. Almost immediately afterwards a new party of Muhammad's followers set out for Abyssinia,

and other groups of men and women went there at intervals until there were 101 in all at the court of the Nagashi. Then the Koraish becamed alarmed and sent an embassy of two of the chiefs of Makkah to the Nagāshī, with rich gifts, to ask him to deliver up the fugitives to them. When the Nagāshī heard their request he said that he would question the fugitives himself, and on the following morning they were summoned to his presence, where they found the Christian bishops assembled. The Nagāshī called upon them to explain why they had abandoned the faith of their fathers, and Ja'far, Muhammad's cousin, described at length to him the teaching of the Prophet. When he had finished speaking the Nagāshī said, "Verily, this revelation and that of Moses proceed from the same source," and he was satisfied that Muhammad's views about Jesus Christ as "a scrvant of God and His Apostle; His Spirit and His Word placed in the womb of Mary, the immaculate Virgin," were the same as his own. He then gave back to the envoys the presents they had brought, saying, "If you were to offer me a mountain of gold I would not give up these people who have taken refuge with me."

Some of the IOI Arabs returned to Makkah later, but the greater number of them remained in Abyssinia for many years. Ja'far and several of them returned to Makkah in 629, two years after Muḥammad had written dispatches to Heraclius, Chosroes, the Muḥauḥis, Governor of Egypt, and to 'Armāḥ, king of Abyssinia, calling upon them to acknowledge him as the true Apostle of the One God. Heraclius made no answer, Chosroes tore up the dispatch in a rage, the Muḥauḥis in Egypt answered in a non-committal fashion and sent gifts to Muḥammad, and 'Armāḥ replied saying that he accepted Islām. Muḥammad sent two dispatches to 'Armāḥ at this time by the hands of 'Amr ibn Omēya, and the contents of the first of these were as follows:

"In the Name of God, the Merciful and Compassionate. "Muḥammad, the Apostle of God, to the Nagāshī Ashama (Ella Ṣaḥam (?), son of Ella Gabaz), King of Abyssinia, [sends] greeting. Glory be to God, the Only One, the Holy One, the peaceful and faithful Protector. I testify that Jesus, the Son of Mary, is the "Spirit and Word of God, and that He sent them down into Mary, the blessed and immaculate Virgin, and she conceived. He created Jesus of His own Spirit and made Him to live by His breath, even as he did Adam. I now summon thee to worship the One God, Who is without counterpart (or partner), and Who rules the heavens and the earth. Accept my mission, follow me, and become one of my disciples, for I am the Apostle of God. I have sent Ja'far and other believers into thy country; protect them and supply their needs. Set aside the pride of thy sovereignty. I call upon thee and thy hosts to accept the worship of the supreme Being. My mission is over. I have preached, and may heaven grant that my counsels may be of benefit to those who hear. Peace shall be with the man who shall walk in the light of the True Belief."

When the Nagāshī received this dispatch, he laid it on his head and eyes as a mark of deep respect, and then he left his throne and seated himself on the ground and said the "Shahāda" or "Testimony" that there was no god but Allah, and that Muhammad was the Apostle of Allah. Later he collected a series of gifts for Muhammad and sent them to him together with a dispatch in which he said: "In the Name of God, the Merciful, the Compassionate. To Muhammad, the Apostle of God, King 'Armāh [sends] greeting. Peace be unto thee, O Apostle of God. May He shelter thee under His compassion, and give thee blessings in abundance. There is no god but Allah, Who has brought me to Islam. Thy letter I have read, O Prophet. What thou hast said about Jesus is the right belief, for He hath said nothing more than that. I testify my belief in the King of heaven and of earth. Thy advice I have pondered over deeply. Ja'far and his company have been received with the honour due to them in my country and have been entreated hospitably. I testify that thou art the Apostle of God, and I have sworn this in the presence of Ja'far, and have acknowledged Islām before him. I attach myself to the worship of the Lord of the Worlds, O Prophet. I send my son Area as my envoy to thee, but if thou dost command it I will go myself and do homage to the holiness of thy mission. I testify that thy words are true."

In the second dispatch which Muhammad sent to the Nagāshī he asked him to send back the thirty or forty of his followers who were still living in Abyssinia, and to betroth to him Umm Habībah,

the daughter of Abū Sufyān, whose former husband 'Ubēd Allāh had embraced Christianity in Abyssinia and had died there. The Nagāshī assembled his court and repeated the "Shahāda," and performed the ceremony of betrothal, and then gave Umm Habībah 400 dīnārs (about £200) as her dowry. Then he delivered her to Ja'far, and sent him and his party back to Arabia loaded with gifts for Muḥammad. See Muir, *The Life of Moḥammad*, pp. 69, 80-91, 132, 366; Morié, *L'Éthuopie*, Paris, 1904, tom. II. p. 163 f.

When we remember the ardent and fanatical character of Abyssinian Christianity it must come as a supprise that 'Armah and his bishops accepted Islām, and that the Nagāshī regretted that he could not go in person to Muhammad and testify to the holiness of his mission. As Muhammad only put forward in his letter to the Nagashi his views about Christ, and concealed his ambition to conquer the East and West as known to him, and as these views resembled the Abyssinian teaching about Christ, he subscribed to them and readily admitted that Muhammad was the Apostle of God. But there was another good reason for his submission to the Apostle of God, and that was undoubtedly political in character. The Nagāshī knew by report the nature of Muhammad's conquests, and that the peoples he had attacked in Arabia. were obliged to accept Islām or the sword. The Nagāshī was in no position to fight, and he had no wish to see his people slain and his country drenched in blood; hence his acceptance of Islām, and his diplomatic answer and his gifts to the Prophet. He had no reason to fear that hordes of Muslims would fill his country as a result of his submission, for he would have a shrewd idea that 'Amr, the conqueror of Egypt, had reported to his master the geographical situation of Aksūm, and the difficulties that would have to be encountered in passing over the mountains that lie between it and the sea coast. The Nagāshī saved his country from an Arab invasion by his submission, and this is what his acceptance of Islām was intended by him to effect. Of all the countries of the Middle East Abyssinia alone preserved her Christianity undisturbed for several centuries after the reign of 'Armah.

The astute councillors of Muhammad were not slow to perceive the material advantages for them which followed in the train of his' conquests, and they took steps, in conjunction with the merchants.

ΒI

18

to obtain the control of the caravan routes from Aden and Sanā'a and to obtain a good share of the trade between Egypt and India via the Red Sea. Small parties of Arab merchants crossed over into Abyssinia, and little by little the Arabs established landing places on the west coast of the Red Sea, on the Abyssinian littoral. In due course Adulis, the wealthy port of Aksūm, was attacked by the Arabs and other seafaring people, and the town was looted and destroyed. This left Aksum without a seaport, and from the time of the destruction of Adulis (630-640?), Abyssinia was cut off for centuries from the rest of the world. There was no outlet for the products of the country, the Aksum market ceased to be, and the export trade of the country languished and died. Foreign merchants were no longer seen in Aksūm, Greck ceased to be spoken, money was rarely minted, and the veneer of Greek civilization wore thin and eventually disappeared. The building of churches ceased, and the study of the old literature was abandoned. As there was no central governing power in the land the local notables began to fight, and to raid each other's domains in the old time-honourcd fashion, and the peoples in the south and south-east revived their old pagan cults and rites. By some means the Abyssinians found means to communicate with the Patriarchs of Alexandria, probably with the friendly help of the Copts, even after the conquest of Alexandria by 'Amr ibn al-Asi in 638. In the Life of the Patriarch Isaac (686-688) mention is made of a war between the Abyssinians and Nubians. But Conti Rossini has shown by an extract from the work of Severus of Ashmunën that the Patriarch of Alexandria wrote to the king of Abyssinia and to the king of Nubia entreating them to make no disturbance, and not to let the controversy which was going on between them cause a breach of the peace (Note Etiopiche, Rome, 1897, No. 1). It is quite certain that at the end of the 7th century the Nagāshī was not in a position to make war on a large scale against any people, and the controversy referred to was probably some dispute between some chief of a district south of the Blue Nile, and a chief of some part of the Island of Meroë.

The Chronicles report nothing which would lead us to suppose that Abyssinia was invaded by any enemy during the 8th century, but some modern writers on the country state that about 770

Ogier the Dane, moved by the stories of the immense richness of Abyssinia in gold, marched into the country, and overthrew the reigning king, and withdrew with immense spoil. But before he left he set upon the throne a Christian prince called John, the son of Radbod II, King of Frisia, who had been carried off by the Northmen from the court of Charles the Hammer. This John is said to have conquered the kings of fourteen provinces of Abyssinia, and to have forced their inhabitants to become Christians, and as he had, it is said, received orders when a young man, he was commonly called "Priest John," and so became the "Prester John" of mediaeval writers. The King Lists contain no mention of any John who was the Nagāshī at this period, but this John may have had other names. The name "John" may have been a corruption of the old Abyssinian title Djan **W3:** meaning "chief," "king," "lovalty," and the like, and if this was so Prester, or Presbyter, must have been a corruption of some native name of a king, but what that name was it is impossible to say. The only person in Abyssinian history who might perhaps be regarded as a "Priest King" was the famous ascetic Takla Hāymānōt, who, as we shall see later, arranged with the last of the Zāgwc kings to transfer the kingdom to a descendant of Delna'ad, a member of the Solomonite line, in 1255 or 1258. This arrangement may have been misunderstood by mediaeval writers, and described by them as a conquest of Abyssinia, and in this case Delna'ad, a Christian prince, would naturally be the original of Prester Djan or Prester John. On the legends of Ogier the Dane see Riezler in the Sitzungsberichte der König. Akad. d. Wissenschaft., vol. IV. Munich, 1892; Voretzsch, Uber die Sage von Ogier dem Danen, Halle, 1891; Pio, Sagnet om Holger Danske, Copenhagen 1870.

In the first half of the 9th century as a result of several wars among the governors in various parts of the country a famine took place, and this was followed by a plague. The Abūna John was expelled by means of a court intrigue headed by the queen, under the pretext that he was uncircumcised. After his departure the plague redoubled its violence, and smitten with the fear that this was the result of their treatment of John, the Patriarch of Alexandria was entreated to send back John; when he came back, and,

18-2

as a result of the queen's insistence, they were about to circumcise him, it was found that he was already circumcised.

The last two kings who reigned before the coming of the Zāgwē kings were Degnā Djān, or Ged'ā Djān, and 'Anbasa Wedem. When the former was dying he handed over to the Abūna Peter the responsibility of deciding which of his two sons, the princes 'Anbasa Wedem and Delna'ad, should succeed him. Peter nominated Delna'ad, which greatly offended 'Anbasa Wedem, who bribed an Egyptian monk called Mennas and sent by him letters to the Patriarch of Alexandria full of false accusations against the Abūna Peter. Mennas forged letters in which the Patriarch was made to nominate him the successor of Peter, and when Mennas returned Peter was expelled, and Mennas consecrated 'Anbasa Wedem king. The party who favoured Delna'ad collected troops and set out and attacked 'Anbasa Wedem, and defeated and dethroned him. Victor, an ally of Mennas, went to the Patriarch Cosmas II, and he excommunicated Mennas, who had, however, been seized and slain by Delna'ad's command. The reign of Delna'ad was short, perhaps about ten years.

The power of the kings of Aksum of the Solomonic line had been steadily declining during the 8th and 9th centuries, and the country generally was drifting into a state of anarchy. In the first half of the 10th century, the people realized the shadowy character of their rule, and in some provinces it was regarded as a menace to the country generally. This seems to have been the view not only of the pagans and Jews, or converts to the Jewish Religion, but of Christians also, and three inscriptions discovered at Aksum by the German Expedition make this fact clear. Two of these were written by the order of a king called the Hasānī Dān'ēl 412: **47**ha: the son of Dabra Ferem **21***C*: 669: and begin with the words "In the Name of the Father and the Son and the Holy Ghost," a sure proof that this king was a Christian. In his first inscription he describes how he attacked certain rebel tribes in the neighbourhood of Kasala (?), and took an enormous spoil from them, and he claims to have conquered thirty peoples. In his second inscription he states that the people of Walkayet OAPET: rebelled and went to Aksum and laid it waste. These he attacked and carried off large numbers of cattle and other beasts. Then he

marched into the country of Maya Salasala, which had once belonged to his ancestors, and carried off 10,000 sheep and 3000 cattle. The third inscription also relates to Dan'el (Daniel), and it seems to indicate that he came to Aksum after his victorious campaigns to be acknowledged king in the old city of royalty. Meanwhile the rightful king, whoever he was, heard of Daniel's arrival and hastened to Aksūm, and found him in possession of the city. Daniel made him prisoner, it seems without fighting, for he says that no blood was shed. At present it is impossible to assign a date to Daniel's reign, or rather his series of conquests, which he could not have made without serious opposition had there been any central governing authority in the country. It is thought possible by Littmann and others that Daniel may have been one of the forerunners of the Zāgwē kings, and there is a good deal to be said in favour of this view; indeed he may have been the founder of the line.

#### THE ZĀGWĒ KINGS

A description of the facts concerning the dynasty of Zāgwē kings has already been given (see above, p. 213 f.), and we need only refer here to the tradition generally received in Abyssinia that they were eleven in number and that their rule lasted for 343 years 3 months and 3 days. Some King Lists say that they were nine in number, and no two of the Lists agree as to the order in which they succeeded. It is generally stated that the last of these kings ceased to rule as the result of a friendly arrangement made by Takla Hāymānōt, the famous ascetic, but a text published by Conti Rossini in the Revue Sémitique for Oct. 1902 shows that there was another reason for the restoration of the Solomonic line of kings under Yekūno 'Amlāk in 1270. In this the Zāgwē are nine in number, and their names are Pantaw **%7mo-:**, Pantadem **ż7mg:**, Djān Seyūm, Djān Germē, 'Arbē **hClb:**, Lālībalā, Na'akueto La'ab, Yemrehana Krestös and Yetbārak. The text continues: "And Yekūnō 'Amlāk, because he was a lover of God, and because of his wisdom and counsel, went to Takla Hāymānot and made him a confidant concerning his kingdom, so that God might cool his wrath against all the children of Israel. Then Takla Haymanot prayed and made supplication on his behalf to God, from Whom cometh the appointment of all power, and he made peace between him and God. And then Yckūnō'Amlāk went with the Abūna, Takla Hāymānōt, the father of lights, and the chief priests, and with his soldiers, six regiments (?). Their names were Wagdā, Mālēzāy, Denbī, Dabarāy, Mūgar, 'Endazābī, Wadj, 'Engārī, Warab, 'Enkāfē, Selālesha, 'Engāfī, Muāl, 'Awdjādjāy. The captain of these soldiers was Mālēzāy, who had made an agreement with this king that he should bestow upon him this position, for he was zealous for the Messianic Kingdom. And Yekūnō' Amlāk fought and conquered his enemy and adversary by the prayer of the Abūna, Takla Hāymānōt, and forthwith acquired his kingdom; and he gave to Takla Hāymānōt the third part of the kingdom of Ethiopia, and he ruled fifteen years."

From this it is quite clear that the general tradition which says that the Zāgwē king was paid to retire from his kingdom is incorlect. If the version of the matter given above be correct, and the proofs brought forward by Rossini are sufficiently strong to show that it is, we must consider the event from an entirely different point of view. Yekūnō 'Amlāk was a pretendant to the throne and was regarded with favour by the clergy of Shoa, the head of whom was the Abūna, Takla Hāymānöt. But the clergy did nothing for him, except give him their sympathy, until he had placed himself entirely in the hands of Takla Hāymānöt, and settled with him the terms upon which he could obtain through him the necessary military support for placing him on the throne. Takla Havmanot set the necessary machinery in motion, and six districts each raised an army, and the whole force was, by special arrangement with Yekūno 'Amlāk, to be commanded by Mālēzāy, a fervent Christian and a zealous supporter of the pretendant. Yekūnō 'Amlāk's armies joined battle with those of the Zāgwē king, and the nominee of the priesthoods became king of Ethiopia. But Takla Hāymānōt decided that the support of the Church was worth one-third of the kingdom of Ethiopia, and at this price Yekūnō 'Amlāk acquired the throne. That the last Zāgwē king was outfought and vanquished in the battlefield and driven from his kingdom as the result is easily understood; the idea that he allowed himself to be bought out, and abandoned his throne without striking a blow, is incredible, now we have before us what seem to be the true facts

of the case. The whole question of the Zāgwē kings, their origin, their number, their succession, and the part played by Takla Hāymānōt in connection with the accession of Yekūnō'Amlāk, is discussed at great length by Rossini in his *Appunti ed Osservazioni* sui Re Zāguē e Takla Hāymānōt, Rome, 1895; but even this erudite work does not clear away all the difficulties connected with it.

Most of the lists of the Zāgwē kings state that the first two of them were Takla Hāymānōt and Totodem, who reigned 3 and 40 years respectively, i.e. from about 992-1030. Of the next four kings, Djān Sheyūm, Germā Sheyūm, Yemrehna Krestos and Kedus Harbē, each of whom is said to have reigned 40 years, nothing is known. Some writers say that about this time (11th century) the wicked and shameful woman, called in Amhaiā 'Esātō, and in Tegray Giudit, reigned, and that she laid waste the country and destroyed the churches for 40 years, ንግሥት፡እኪት፡ብእሲት፡ ወዐማዒት፡ትው ልድ፡፡ ዕሎት፡ ዘስማ፡ እሳት፡ በአምሐራ፡ ጕዴት፡ በትግሬ፡ አማሰነት፡ ወአ መገበረት : አብያት : ክርስቲያናት · እስከ · ፵ ዓመት .. A terrible famine, which lasted for seven years (1066-1072), broke out in Egypt, and it is said that the Khalifah Mustansir-b-Illah, thinking that the Abyssinians had turned the Nile out of its course, sent an embassy loaded with rich gifts to the king of Abyssinia, and asked him to let the Nile return to its old bed. The seventh Zāgwē king, and the most famous of them all, was Lalibala, who has for centuries been revered as one of the greatest of Christian Saints.

#### THE REIGN OF LÂLĪBALĀ, WHOSE THRONE NAME WAS GABRA MASĶAL (II)

The chief authority for the life and acts of Lālībalā is the Brit. Mus. MS. Orient. No. 719. This is a thick volume, containing 163 folios, which was written by one 'Abbā 'Amhā for the monastery of Golgotha before the reign of Zar'a Yā'kōb, who ascended the throne A.D. 1434. Another MS. of similar contents is Orient. No. 718, which was written in the 19th century. (Wright, *Catalogue*, CCXCIV and CCXCV. p. 193.) The importance of the former manuscript is due to its age, for it must contain the traditions of Lālībalā that were current in Abyssinia in the 14th century. A portion of the Ethiopic text has been edited with a French translation by Perruchon in his *Vie de Lalibala*, Paris, 1892.

Lālībalā was the son of Djān Sheyūm, a rich man who was a native of Roha Ch:, and he was born in that town. When his mother had brought him forth, a dense cloud of bees surrounded him, and when she saw this the spirit of prophecy came upon her, and she cried out : "The bees know that this child is a king," and she called him Lālībalā, which means "The bee recognizes his sovereignty." She thought also that the bees represented the soldiers of the army that would serve her son, though tradition says that the bees were angels who had taken the form of bees. As the boy grew up, he became a handsome man; he was without spot or blemish or physical defect of any kind. His cheeks were red like pomegranates, his eyes were like the morning star, his hands were well-shaped, his nose was straight, his mouth was admirable, his speech was eloquent and his voice soft and agreeable. His mental and spiritual qualities matched his physical form, for he was full of wisdom and understanding, pure in spirit, and he was shrewd and cautious in judgment. The reigning king was Harbay SCAR, a brother of Lälībalā, and as soon as he heard of the prophecy about his younger brother he became jealous, and fearing for the safety of his throne, began to persecute him. His courtiers administered a dose of poison to Lālībalā, but though it caused him a temporary illness, he managed to throw off its ill effects, and so the plot to remove him by poison failed. Then a sister of his sent him a bowl of poisoned beer one day when he was thirsty, and as there was a deacon with him he invited him to drink first from the bowl: the deacon did so, and at once his whole body was seized with shiverings, and he became violently sick, and fell on the ground and died straightway. A dog that had licked up a few drops that fell from the bowl died immediately. Then, realizing that the poison was intended for him, and grieving sorely at the death of his friend the deacon and his dog, he took up the bowl and drank all that was in it, saying, "Let me die even as they died, for it is through me that they are dead." But the poisoned beer did not kill him; on the contrary it was a blessing in disguise. For some time past he had been suffering from a "great worm" in his body, which often made him ill, but the worm drank the poison and was forthwith expelled from his body, and the saint henceforth enjoyed good health.

Soon after this incident angels came to Lalībala and transported him into the first, second and third heavens, and God gave him the command to build ten monolithic churches, and gave him detailed instructions as to their construction and colours. And God told him to have no anxiety as to his sovereignty, for He had caused him to be anointed with holy oil in order that he might build the ten churches. Lālībalā's spirit was absent from his body for three days, and in that period he had been shown the mysteries of the seven heavens, and the Majesty of God sitting above the Cherubim. When his soul returned to its body he found that it had been prepared for burial, for his friends believed that he was dead; he re-entered his body, and sat up, and all who saw him were astonished. Immediately after this his family and their friends renewed their persecution of him, and this became so strong that he retired to the desert, where he lived with the wild animals which he hunted and the birds which he snared for food. Whilst Lālībalā was living in the desert, his guardian angel came to him, and announced to him that at that hour on the following day a Christian maiden, who had been chosen by God, would come there to him, and that she was to be his wife. Lalibala refused to receive the maiden on the ground that he did not want to marry any one, but the angel assured him that it was his duty to marry and beget offspring. Lālībalā persisted in his refusal of the maiden, and only agreed to marry her after a long discussion with the angel, who showed him that God's Will must be done. On the following day the maiden appeared, and she brought him food and visited him several times, and at length Lālībalā told her to inform her father about him; she did so, and her father and mother gave her to him in marriage. The maiden's name was Maskal Kebra. Soon after this evil men, wishing to harm Lālībalā, made false accusations against him to the king, to the effect that he had married a woman who was betrothed to another man. He was summoned before the king his brother, who having heard his defence and disbelieving it, ordered him to be flogged with a whip. When the men began to flog him the king went into the church and received the Sacrament, and men took it in turns to flog Lalibala the whole time the king was in the church. But an angel covered him with his wings, and Lālībalā suffered in no way. On his return to his wife, he took her

and they both departed to the desert, where they were miraculously fed by God; and when the king sent his servants to bring them back, they could not find the saint and his wife, for they had betaken themselves to caves in the mountains to which they were led by the angel Gabriel. When they reached the eastern frontier of Ethiopia, Gabriel informed Maskal Kebra that it was God's Will that her husband should go to Jerusalem and visit the Holy Places, and that He had instructed the Archangel Michael to take charge of her until his return.

When Lālībalā had seen all the mysteries of Jerusalem, Gabriel set him on his wings and carried him back to Ethiopia, where he found his wife waiting for him under the protection of Michael. Then the two Archangels and the two mortals set out together for the town of Rōḥa, and King Harbē, acting on the instructions of our Lord, Who had appeared to him, went out on foot to meet Lālībalā, and did homage to him and begged forgiveness for his past cruelty to him. Then the two brothers rode back to the palace on the same mule, and Harbē abdicated the throne and crowned Lālībalā king. But the new king did not alter his manner of life, for he fasted and prayed incessantly, and our Lord bestowed upon him the gift of working miracles. Those who treated these miracles with contempt were speedily punished by God, and Lālībalā's fame waxed great in the land.

The time had now arrived for Lālībalā to fulfil God's command to him to build the ten monolithic churches, and he devoted himself to this work with great zeal. He collected artificers, carpenters, masons and others, had tools forged, and arranged a scale of wages for the workers, and purchased from the people the ground which he required. Angels joined the workmen and toiled with them by day, and in the night they did double the amount of work which the men had done during the day. For descriptions of the churches see above, p. 164 f. When the churches were finished Lālībalā felt that his work in this world was done, and he had no wish to continue to reign himself, and he did not want his son to succeed him. For he thought the time had come when the sovereignty should be restored to the Solomonic line. He distributed his goods among the poor, leaving himself almost without shoes to his feet. He endowed his churches handsomely, and furnished them with

crosses and hangings and paintings. Shortly afterwards he fell sick, and after a few days' illness he died on the 22nd day of the month Hazirān (June) in the year 1220 (?), aged 70 years He was buried in the church of Golgotha, but later he was translated to another of his churches (see above, p. 171); the portrait of him which has been so much praised is a comparatively modern work.

#### NA'AKUETŌ LA'AB ንአኵቶ፡ስአብ፡

Lālībalā was succeeded by Na'akueto La'ab, a Christian prince of Lasta (whose name means "Let us give thanks to the Father"), who was the son of Harbē, a brother of Lālībalā, and a Galla princess, who renounced her pagan cult to marry a Christian. According to some, Na'akueto La'ab was sent into Yaman in some official capacity, and whilst there he fell under the influence of the Arabs, and learned their habits and ways, and it is said that he visited the Khalifah in Cairo secretly; the Arabs regarded this visit as tantamount to a submission to their chief and a sign that he had become a Muslim. On his return to Yaman he was recalled by the king to Abyssinia, and he left Arabia with many regrets. In Abyssinia he surrounded himself with Gallas, and began to live in much the same way as did the wild and lawless Arabs of Yaman. For some time past he had been in love with Lalibala's beautiful daughter Judith, and he longed to marry her and reign over Lāstā with her. But Judith had no love for him, and her father did not urge on her the claim of his nephew. When Lalībala died, Na'akueto La'ab felt that his opportunity had come, and he filled the town, with his Galla followers, and supported by them proclaimed himself king (Negūs) of Abyssinia, and made plans for taking possession of Judith. On hearing of these Judith fled to the north with her faithful women, but when she found that it was impossible to continue to escape from the king's envoys she and her women committed suicide. When the news of this happening was brought to the king, he was stricken with remorse, and abandoned his life of pleasure, and fasted and prayed incessantly and repented of his past life. He conversed frequently with the Abūna, Takla Hāymānōt, who had been his teacher and had recently founded the monastery of Dabra Lībānōs, and little by little the influence of that famous ascetic over him increased until at length he directed the king's policy. The Abūna was anxious to see the Solomonic line of kings restored, and having pointed out to the king that the Zāgwē kings were usurpers, and that he had no son to follow him on the throne, Na'akuetō La'ab agreed to abdicate in favour of Yekūnō 'Atnlāk of Shoa. The details of the arrangement which the Abūna was able to make with the Zāgwē king and the prince of Shoa have already been described (see above, p. 216 f.). Na'akuetō La'ab died about 1270, aged 70 years, having reigned 38, or 40, or 48 years.

In spite of the abdication of Na'akueto La'ab, three Zāgwē kings reigned in a shadowy fashion. The first of these was Yetbārak **ETUZN**:, a son of Lālībalā, who was a priest and reigned 22, or 40 years, and died about 1290 (?). The second king was Mayrari aBG66, who reigned 15 or 18 years, and died about 1308(?). The third king was Harbay **hCAP**:, who reigned about 20 or 23 years, and died about 1330 (?). He was the last Zāgwē king who claimed to be the Nagāshī or Negūs of Abyssinia, but his descendants continued to govern Lästä for several centuries. There was very little in Abyssinia to show for the three and a half centuries of the rule of the Zāgwē kings, for they conducted no wars of importance, they made no conquests, and they added no territory to the kingdom. Their principal monuments are the rockhewn churches which were made by Lālībalā. But during their reigns the Arabs consolidated their rule in the countries they had conquered, and Islām had made its way as far south as the Island of Meroë, and even beyond. They were masters of the trade between Egypt and Somaliland and India via the Red Sea, and they possessed many seaports on the western coast of the Red Sea. In fact Abyssinia was shut in on both the east and west sides by the Arabs, and was even at that time, as King Menyelek II described her seven centuries later, an island of Christianity in a sea of paganism and Muhammadanism. And that the Arabs were preparing to conquer Abyssinia was clear to every nation except the Abyssinians. With the end of the rule of the Zāgwē kings we come to a period of real history which, beginning in 1268, continues to the present time; all the kings who reigned during this period are known, and accurate dates can be assigned to them.

#### THE "RESTORATION" OF THE SOLOMONIC LINE OF KINGS

I adopt here the title "Solomonic" for the series of kings which begins with Yekūnō 'Amlāk, out of respect for Abyssinian tradition, and because it has been used for more than two centuries by Europeans who have written histories of Abyssinia. But it must not be forgotten that one of our greatest authorities, Conti Rossini, believes that this king was more likely to have been the FOUNDER than the restorer of that line.

#### YEKŨNŌ 'AMLĀK ይኵኖ፡አምላክ፡

These words are not a name, but a short sentence, meaning "There shall be to him sovereignty," and they were probably spoken to him or of him by some holy man, perhaps Takla Hāymānōt, who was inspired by the spirit of prophecy. His baptismal name was, according to Wright (Catalogue, p. vi), TASFA: IVASUS This: A.Sha:, but others say it was JOHN. He reigned 15 years, 1268-1283 or 1270-1285. He did not make the ancient city of Aksum his capital, but established himself as king in his native town of Tegulat. On his accession to the throne he ratified the agreement which he had made, when prince of Shoa, with Takla Hāymānōt, and transferred to him one-third of his kingdom for the maintenance of the Church of Abyssinia. He hated the Arabs, and marshalled all his forces and attacked them furiously whenever possible, but he suffered great losses in these wars, and the Muslims laid waste many parts of his country. His reign was troubled greatly by the intrigues of Theodosius II, Patriarch of Alexandria, but the danger of the Arabs united the peoples of his.country, and the ecclesiastic was not able to do any permanent harm. He corresponded with the Khalīfah Beybars I and with the Emperor Michael VIII Palaiologos (1261-1282), to whom he sent several giraffes as a gift. In the last year but one of his reign the Abūna, his friend and counsellor from his youth up, retired from active life, or died, and the whole nation mourned the loss of an honest and devoted servant of his native land, for he was an Abyssinian. Some say that he died in the 14th year of the reign of Wedem 'Ar'ād.

The following details of the life of this great ascetic are derived from the "Life and Miracles of Takla Hāymānōt," by Gabra

Maskal, as contained in Brit. Mus. MS. Orient. No. 723: the original Ethiopic texts, together with an English translation and coloured facsimiles of the plates, were edited by Budge, The Life of Takla Häymänöt in the Version of Dabra Lībānös, and the Miracles, etc., two vols., London, 1906. Takla Hāymānöt was believed to be a descendant of Zadok, the priest who, with Nathan the prophet. appointed Solomon king. Takla Hāymānōt was the son of Sagā Za'ab by his wife 'Egzī'e Hārayā. Before the birth of the child the town in which his father lived, Zörarē, was besieged by Matalomē, governor of Dāmōt and Shawā (Shoa), a pagan and a cruel and rapacious man Sagā Za'ab fled from the city, but his wife was caught by Matalome's soldiers, who took her to their lord, who intended to marry her. But at the moment when Matalomē was taking 'Egzī'e Hārayā to his bed, he saw flashes of lightning and heard peals of thunder, and suddenly Michael the archangel appeared before him. In a moment Michael smote the king with madness, and slew the guards, and carried off 'Egzī'e Hārayā, and restored her to her husband. In due course the son which Michael had promised her arrived, and three days after his birth the Holy Spirit descended upon him; the name given to him at his baptism was Feshha Seyon. He began to work miracles when he was fifteen months old, and turned water into wine, etc. At the age of seven he knew the Psalter and the Books of the Old and New Testament by heart, and at the end of his fifteenth year Bishop Gērlös made him a deacon. Soon after, the Lord changed his name to Takla Hāymānōt, and the bishop made him high priest of Shoa, and gave him power to cast out devils. The account of the life which he led in the desert, and the miracles which he wrought, etc., fills a very large volume, and for detailed information about them the reader may consult the book mentioned above. It is sufficient to say here that he performed every miracle described in the Old and New Testaments. The saint died on the 17th day of the month of 'Ab (August 7 of the Romans), and was buried in his monastery. His age was about 90 years, and the year of his death is given as 1282, 1284 and 1311. Takla Hāymānöt was the last native who was made Abūna.

#### ΥĀGBE'Ā ṢEYŌN **ይግብዓ። ጽዮን**።

These words are not a name, but a sentence, meaning "He (*i.e.* God) shall bring back Zion," and the king's baptismal name was Salōmōn **na**<sup>6</sup>**17**, or Solomon. He was a son of Yekūnō 'Amlāk and reigned nine years, 1285–1294. He maintained communication with the monks of the Abyssinian monastery in Jerusalem, and obtained from Al-'Ādil Sēf ad-Dīn (1196–1218) permission to send supplies to them (Quatremère, *Mémoires sur l'Égypte*, tom. II. p. 267). Yāgbe'ā Şeyōn had five sons, whose names were:

Ṣēnfa 'Ar'ēd (IV) **ዲንፈ፡አርዔድ፡** Hezba 'Asgad **ሕግበበ፡አስንድ፡** Kedma 'Asgad **ቅድመ፡አስንድ፡** Djīn 'Asgad **ገርን፡አስንድ፡** Sab'a 'Asgad (II) **ሰብአ፡አስንድ፡** 

Their father being unwilling to break up his kingdom into five parts, and feeling unable to nominate any one of his sons as his successor, decreed that they should reign cach for one year at a time, and that during that year he should be regarded as the sole king of Abyssinia. The first four of these princes reigned as their father wished, but the fifth, Sab'a 'Asgad (II), was too impatient to wait till his turn to rule came, and before the year of rule of Djin 'Asgad was ended he and his friends conspired to seize the reigning king and his brethren, and determined to imprison them on Amba Geshēnā, a very high and precipitous mountain in the kingdom of 'Amharā. But Djīn 'Asgad was informed of this conspiracy, and he had his treacherous brother arrested, and shut up on the mountain of Geshēnā. With him he sent his three other brothers and his own sons. The five brothers reigned five years, 1294-1299, during which period the Arabs strengthened their hold upon the Abyssinian sea-coast.

### 

Wedem 'Ar'ād was a younger son of Yekūnō 'Amlāk, and he reigned 15 years, 1299-1314; the Chronicle published by Basset (p. 99) says that Takla Hāymānōt died in the 14th year of his reign, [aged 91 years]. His body was translated from Dabra Lībānōs, which he had founded, to the church at Gondar which is

dedicated to him. Nothing is known of the acts of Wedem 'Ar'ād. He seems to have been a man of peace, and it is certain that he made no preparations for resisting the attacks of the Arabs upon his kingdom, which were imminent. It is said that he sent an envoy to Pope Clement V at Avignon, but whether he sought spiritual or material help is not known. When he came to the throne he found that the whole of the Abyssinian sea-coast, from the Gulf of Tajūrah to Somaliland, was in the possession of a series of petty kings of mixed descent, Arab and Negro: some of them were followers of Islām, and some of them were pagans, whose cults were derived from the Blacks of the Equatorial Sūdān. The Zāgwē kings seem to have managed to extract tribute from them from time to time, but when the Adel people of Tajūrah and their allies saw the weakness and incapacity to rule of the new group of Solomonic kings, they realized that the time for proclaiming themselves independent had nearly arrived. The seafaring Muslims with whom they traded urged them to attack the Abyssinians on the plateau and to take possession of the ivory, skins of clephants, etc., gum, spice and gold, which they believed existed there in untold quantities. Early in the first half of the 14th century the Arabs began the series of wars against the Abyssinians which lasted for about three hundred years, and wellnigh destroyed the kingdom of Abyssinia.

## ʿĀMDA ṢEYÖN I. GABRA MASKAL (II OR III?) ዓምደ፡ጽዮን፡ገብረ፡መስቀል።

'Āmda Ṣeyön I was the son of Wedem 'Ar'ād, and the grandson of Yekūnō 'Amlāk, and reigned 30 years, 1312-1342 or 1314-1344; his regnal name was Gabra Maskal, *i.e.* "Servant of the Cross," but he is always spoken of as 'Āmda Ṣeyōn, *i.e.* "Pıllar of Zion." During the first half of his reign he gave himself up to pleasure and to quarrelling with the clergy, and in the second half he proved himself to be a fine fighter and a good soldier. He seems to have been by nature a kind and generous man, but in his sudden outbursts of anger he perpetrated many cruelties. At the beginning of his reign he committed fornication with one of his father's concubines, and with both of his sisters. These disgraceful acts brought upon him the wrath of Abbā Honorius of Ṣegādjā, who threatened to

excommunicate him; the king continued in his evil ways and Honorius excommunicated him, and the people generally approved of this act, for the king's debauched behaviour had become a public scandal. Thereupon the king had Honorius seized and brought to him, and he flogged him publicly in the streets of his capital, Tegulat, until the blood ran on the ground. That night a fire bloke out in the town and utterly destroyed it, and the priests told the people that the blood of Honorius had turned into flames which had burnt down the town. But 'Amda Seyon, believing that the priests had set fire to the town, began a fierce persecution of the monks of Dabra Lībānōs, and drove them out into Dambeyā and Begamder. The 'Etchege hall: Philip was expelled from Shawa (Shoa) and took refuge in 'Anko and Geshena; and the learned men who had founded the monasteries from Kārōdā to Ferkā fled, some to the islands in Lake Sana and some to Gasar. Thus the breach between the king and the Church was complete. The Abūna of the day was Madhanīna 'Egzī'e, a successor of Takla Hāymānöt. This distinguished ecclesiastic bestowed the garb of the monk on several great ascctics whose names are given in the Chronicles (Basset, p. 99). In 1325 'Amda Seyon addressed a violent protest to an-Nāsir, the Mamlūk Sultān of Egypt concerning the persecution of the Christians by the Arabs, and threatened to persecute in like manner the Arabs who were domiciled in Abyssina, and to deprive Egypt of water by deflecting the course of the Nile into the desert.

It is now time to summarize briefly the military exploits and glorious victories which 'Āmda Ṣeyōn gained over the Arabs, and others, which none of the Chronicles ever allude to. But thanks to Maķrīsī (ed. Rinck, *Hist. reg. Islam in Abyssinia*, Leyden, 1790, pp. 10–17) and an Ethiopic text found in Brit. Mus. MS. Orient. No. 821 (Wright, *Catalogue*, p. 315), published with a French translation by Perruchon (*Histoire des Guerres d''Āmda Ṣyōn*, Paris, 1890), it is possible to get a good idea of the Abyssinian conquests at this period.

The wars of Gabra Maskal, as he is called in this account, began in the 18th year of his reign, which is the year 517 of the Era of Mercy **Goot: 9<sup>th</sup> ACTL: EXIMPLE**. When this Era began is unknown; none of the explanations of it hitherto given

is satisfactory. The first king to attack Abyssinia at this time was Sabr ad-Din of 'Ifat, a country to the east of Shoa. He raided the country round about, killed many and captured prisoners, and then compelled the people to embrace Islām. Then, as if he were the king of Abyssinia, he proceeded to appoint governors of towns and provinces, even of places which he had not seen. His hatred of the Christians was very great, and he burnt the churches wherever he went: he boasted that he would convert or slay Gabra Maskal, and that he would make his Queen Djan Mangasha crush grain to make his bread. When Gabra Maskal heard of his boasts he marched into Hadya, fought a fierce fight there and massacred many. He captured the king and carried him and all his people to his capital Tagulat. Then he collected a large army, and in five days a regiment called the "Wolves" reached the palace of Sabr ad-Din which they seized and looted, but he himself managed to escape. When the rest of the army arrived they destroyed the town, and then looted his camp and captured vast quantities of spoil.

Then 'Amda Seyon collected the troops called Damot, Sakalt, Gondar, Hadya, and sent them under an officer called Tsaga Krestos to carry war into Begamder, the people of which had formerly been Christians. He himself set out to attack a pagan called Nedhan, and came to Dawārō, an eastern province of Ethiopia. Hayedarā, the governor, had made an alliance with Sabr ad-Din, but pretended to be a friend of 'Amda Seyon. At Gālā, or Gāzā, the king halted his troops and celebrated the Easter Festival. Then, leaving his wife Mangashā m??? behind him, he set out and raided the district of Samāryā, and killed many people and seized their wives and cattle. The following day he and twenty-six young warriors set out secretly and killed many people, but his real object was to train his followers to endure the hardships of a soldier's life when on the march through hostile country. The soldiers he had left behind became alarmed for his safety and set out in search of him, and they met him on his way back to his camp. When Sabr ad-Din heard of the total defeat of his army, he wrote a letter to Queen Mangashā and said he would come and submit to 'Amda Seyon, and in due course he came. The soldiers wished to kill him, saving that he had burnt churches and killed Christians, and warned the king that he had only come there because he trusted to the protec-

tion of a talisman which he wore. The king had him stripped, and there, sure enough, were found talismans on his arms and round his waist; his arms were then bound in fetters, but the king spared his life. Hayedarā, Sabr ad-Dīn's ally, was next captured and bound in fetters, and Jamāl ad-Dīn was made governor of the Muslims in the place of his brother Ṣabr ad-Dīn.

The powerful peoples of 'Adal ARA: and Mörā PL: and their allies then rebelled against 'Amda Seyon, and set out to raid the eastern and southern countries of his kingdom. In 'Ifat **A.4.1**. they surprised an Abyssinian company asleep at midnight and fell upon them and massacred them all. Emboldened by their success. the Arabs, or Moors (as Bruce always calls them), attacked a second company, and later on a third company, of Abyssinians, and in each case were victorious, and they succeeded in retreating in safety with much spoil. When the king came up with his main army his soldiers set out in pursuit of the Arabs, and when they came up with them a great battle took place, and the Arabs were massacred in large numbers, and the Abyssinians carried off their tents and other spoil. A little later the king's soldiers captured a body of spies, who were promptly slain. The following day the captains and officers of 'Amda Sevon's army came to him, and pointing out to him that the rainy season was nigh, they asked to be allowed to return home. The king told them that he would never go home whilst the Muslims continued to make war upon him, and commanded them not to utter such words to him again.

Leaving Gālā, 'Āmda Ṣeyōn made a march of four days to rejoin his armies, and then, having killed many of his enemies, he pitched his camp at a place still further in the country of the enemy. Whilst here the seven peoples of 'Adal, and Mōrā, and Țikō **m.#**: and Pāgūmā **%?**."?: and Labakalā **AlhA**: and Wārgār **PC,JC**: and Gabalā **711**: banded themselves together and determined to kill the king and destroy his army. Thrice they attacked the Abyssinians at midnight, or rather during the very dark hour which precedes the dawn, but 'Āmda Ṣeyōn rushed out of his tent with drawn sword and put the enemy to flight. On the third occasion a man disguised as one of his own soldiers came up behind him and tried to cut him down from his horse, and succeeded in hacking through his belt and tunic, but the king turned round

19-2

and speared him, and remained unwounded. A battle followed, and at the moment when the Christians were being overborne, the king rode into the Arabs and speared their leader, and the rest took to flight, leaving the ground strewn with their dead. The Abyssinians pursued them, and came up with them on the bank of a river, which they were trying to cross, and massacred them all; they brought back swords, bows, lances and other equipment in great numbers.

After making a long address to his army, 'Amda Seyon set out on the march, crossed the River Yas **ga**: and encamped at Mora. where a certain Christian woman came to him and revealed to him the plans of the Arabs in respect of him. The region was one which was frequently visited by the terrible habit or wind storm, and the Arabs determined to wait for one of these to wreck the Abyssinian camp and then to fall upon the soldiers when confusion was at its highest. In due course a wind storm came and blew down the king's tent, and scattered everything in the camp far and wide. The soldiers became panic stricken, and cried out for their king, who appeared, and blew a blast on his war trumpet, and then they rallied and under his leadership attacked and defeated the enemy. 'Amda Seyon had now reached a part of the country of 'Adal which had never before been visited by a king of Abyssinia, and every man in it was hostile to him. By day and by night the fighting went on, and for nearly two months (April 26-June 25) the king had never taken off his belt. At Das **£h**:, near the water called Für 4-C:, the priests could not tell which part of it was the east and which the west. Though it was the middle of winter the heat was so great that it burnt up man and beast, there was no grass, and only stinking water from wells was to be had, and even this had to be carefully rationed. Our annalist says that the natives walk on their hands with their feet in the air, and move as quickly in this way as if they were on their feet.

The kings and governors and chiefs from one end of the country of the sea-coast to the other now became thoroughly alarmed at the victories which 'Āmda Ṣeyōn was gaining over the Arabs and their allies, and they took counsel with a certain chief Seleh **h**Aħ: whose office was that of Ṣāzī **PH**.. He was the son of a nobleman of Makkah, and was universally honoured for his high character and piety; his word was as the word of God to the Muslims, and his spiritual power was as that of the Pope. With the approval and consent of this man the kings and governors made ready to throw off all allegiance to the king of Abyssinia, and banded themselves together to make war upon him. They were in number 2722 **TROTTOR**, though Bruce says 2712, and the number of their soldiers (?), not including those of Zalān and Gabal, was 12,048.

At this juncture Jamal ad-Din, whom 'Amda Seyon had made governor of the country in place of his brother Sabr ad-Din, revolted, and he sent a message to the king of 'Adal to this effect. "The king of Abyssinia is shut up in a mountain defile from which he cannot get out. Now you must do one of two things: either take gifts to him or do not. If you take gifts to him, before you do so sell your wife and children and all that you possess, for if you give him gifts you will make yourself and your posterity his servants for ever. If you wish to act wisely, send him no gifts, and gather together all your men who are able to fight with sword, bow, shield. jayelin, lance and club, and I will join you with my cavalry and infantry and we will fall upon the king and his army and kill them with one blow." The British Muscum MS. Orient. 821 gives a list of the places over which the kings, governors and chiefs ruled, and it is printed in full in Perruchon's edition of the text, p. 48 ff.; the positions of very few of the places can be identified now, for even in Bruce's time the greater number of the towns and villages had ceased to exist. The king of 'Adal and all the other kings collected their soldiers, and four months had elapsed before they had joined the army of Jamal ad-Din. When the host was ready for war this arrogant Arab began to boast what he would do to the Christians, and with the view of securing all the spoil of the Christians for himself he decided not to wait for the troops from 'Ifat, because the loot would not be sufficient for their king and himself.

Now at that moment it happened that 'Amda Şeyön was alone, and he had none of his picked troops with him. His regiments of "Eyes of needles" **Phr: 701:** and "Wolves" **Th'A:** and the Korani horsemen, and the Bāryā, and the Harab Göndā, and many other great regiments were absent on duty elsewhere. When they fought they struck like eagles, and leaped like rams, their feet were like stone rollers and the noise of their feet was like that of the sea.

And 'Amda Seyon lay sick in his tent, and for seven days and seven nights he had eaten and drunk nothing. He had sent out one of his men called Zana Yamānu with the dogs into the desert to hunt game for him, and whilst this man was hunting he came across the Arab army; he returned forthwith to the king and told him what he had seen, adding, "We have come back to die with you." The king sent out horsemen to reconnoitre, and they reported that the enemy were in numbers like a cloud of grasshoppers which had covered the earth. On hearing this he struggled up from his bed and tried to go outside the tent, but when he began to put on his war belt, his legs doubled up under him and he collapsed on his bed. His servants lifted him up and put on his belt, and he managed to go outside the tent, but he swayed from side to side through weakness. His two queens followed him and begged him to give up the idea of fighting, but he replied, "Am I to die like a woman? Certainly not. I know how to die like a soldier." Then he turned and ordered the queens to return to their tents. The elder of them, Djan Mangasha, prayed with tears to God to strengthen her lord, the priests prayed, and the king prayed, committing himself into the hands of God.

Meanwhile the Arab armies were advancing, every man armed, and in number they were as the stars of heaven and the sand of the sea-shore, and the rain clouds of the sky; as they marched the earth shook, and the wild beasts were so terrified that they ran before them and took refuge in the camp of 'Amda Seyon. And the queen sent to 'Amda Seyon a quantity of Jordan water and some dust from Golgotha. The king called the priest Takla Seyon and told him to baptize him with the water, as he stood there in full armour; and as the water fell upon him his weakness departed and the strength of God came upon him. And the king himself sprinkled his horses and his men with the water. The Arab army came on and in its van were a number of women who shrieked out curses. 'Amda Seyon sprinkled some of the water about to annul the effects of the curses, and sent on a detachment of horsemen to open the battle; these turned and fled, and entreated him to fight in his camp. When he refused, his friends kissed him and fled, leaving him alone to meet death as best he might. As they departed he hurled reproaches after them, and then being filled

with rage, he sprang up like a tiger and leaped upon his horse Harab 'Asfare MLA: MLA: and ordered his chief officer of cavalry, called Zanasfare Hikild. G:, to ride into the enemy's ranks on the right. Zanasfarē, followed by five horsemen among whom was the king's son Saf-Sagad, did as he was bid. The king charged the enemy on the left, looking neither before him nor behind him. and at once became the target for arrows, javelins and spears, and the object of a shower of blows. Nothing stopped him, and when the enemy saw him spearing two men at a time they broke and fled. The soldiers who had forsaken him returned and joined Zanasfarē and his men, and drove the fleeing enemy into a deep ditch which God seemed to have prepared for them. Then the king dismounted and attacked the enemy with his sword and smote them down until his strength failed. The enemy were men of huge stature and wore their hair hanging down to their waists like women, and though they tied themselves to each other by means of their clothes so that no man might flee, they were conquered by the king. 'Anda Seyon remounted his horse and set out with his soldiers to cut down those who were fleeing, and meanwhile the Abyssinian women came out and stripped the dead and carried their weapons back to their camp. The battle raged for six hours, until sunset, by which time the Muslims were either scattered or slain, and the king's arm was attached so tightly to his lance by the blood of the slain that force had to be used to detach it. The dead lay round about in heaps, and the wounded could not be counted.

When the battle was over 'Āmda Seyōn returned to his camp, and entering his chapel gave thanks to God for the victory He had given him. On the following day he visited the battle-field and found there the body of Seleh, whom the Muslims regarded as a god. His neck was covered with tattooings or magical symbols. 'Āmda Ṣeyōn then assembled his troops and put to them the question, "Ought we to send home our wives and servants, or ought we to keep them here whilst we march on and continue the war?" The soldiers gave no direct answer to this question, and the priests said one thing and the officers another, but at length the army in general made it clear to the king that they wished to return to their country. The king replied that it

was natural for every animal to return to its partner, and then went on to say that he was prepared to return to Ethiopia, only that he intended to return by a different road from that by which they had come, viz. by that which would lead them through the country of Talag **TA**?: in the kingdom of 'Adal.

On the following day the king set out on the march and encamped at Zībā H.I:. From Zībā he went on to Ta'rak this: which he had raided and captured many prisoners, and slew all who opposed him, and returned to his camp with much cattle and spoil. He then marched on to Dabi and camped there. He raided the town of Zasaye, and then destroyed it and slew the governor 'Abd Allah; the town of Abalgi was next raided and all who resisted were massacred. 'Anda Seyon then marched into the district of Talag, where the king of 'Adal lived, and where all the kings and governors and chief had collected in order to fight the Abyssinians. The king of 'Adal was captured, and he and all his people were massacred, and his country laid waste. Then the three sons and the brother of the king of 'Adal came, and laying their sandals (or shoes) on their heads, they tendered their submission, did homage to 'Amda Seyon and begged for mercy. These men sent messengers to the princes and governors who had been their father's allies, and ordered them to come and submit to 'Amda Sevon, but Hagara UTL:, the chief of ninety-nine governors, and all the other kings refused to do so. When 'Amda Sevon heard this he turned aside in wrath, and then set out with his army and crossed that part of the 'Abāya river which is called 'Ekuā ha: and camped at Marmagub mCm7-fl:. The following day a great battle was fought in which women as well as men took part, the men using bows, and the women attacking with stout sticks and throwing stones with great courage and much effect. The king attacked Hagarā and shot him through the neck, and when his men saw their king fall they broke and fled; having massacred every one they found the Christians pursued those who had fled and slew them all, except three. The pursuit ended, the king went back to the battle-field to look for his two generals Semveshhal and 'Enza 'Ayegab nrentha: ohit: hera: and at length found them lying horribly wounded. He had them set on his own mule, and coverings placed on their heads to keep off the sun by day and the cold by night; a whole day was passed in returning to the camp. On arriving there the king gave thanks to Christ for his victory.

The following day he set out for Sasogi **no.** where he celebrated the festival of John the Baptist. He then ordered his troops to destroy the mosques of the Arabs, and to burn their towns and to lay waste the country; all these things were done with great thoroughness. 'Amda Seyon next set out on the march, crossed the River Zar'at HCAT: and arrived in the country of 'Arate ALT: which was inhabited by fierce savages. These people filed their teeth sharp, and were in the habit of biting off the ears and phalli of the dead which they dragged from their graves; and they bit off the ears and the members of every one they captured in the fields. They seized several of the Abyssinians and treated them in this way. 'Amda Seyon took vengeance upon them, and massacred many of them. He then marched on to Hadjayā **hWg** where he camped for eight days and celebrated the festival of the Cross (Sept. 25). Whilst there he succeeded by a stratagem in killing a great many of these savages, and he gained much spoil. It seems that they were in the habit of carrying the ears and phalli of the dead in their quivers. After a march of six days he arrived at Bekuelzar **114-AUC**: where he camped. He sent for the Muslim governor and threatened to lay waste the country if he did not deliver to him the people who had been forced to deny Christ and become Muslims. When these were brought before him it was found that some had been priests, some deacons, and others soldiers in the king's army. When they made no answer to the king's upbraidings, the king became wroth and had each of them beaten with thirty stripes of a cord whip, and branded with a slave mark on the breast and shoulders; and each had an iron collar put on his neck and chains on his hands. Then, knowing that the Arab governor was a rebel at heart, he put iron fetters on his hands, laid waste his country, and deposed him and set his brother Nasr ad-Din in his place. He then marched to Waz P11: and ordered his soldiers to destroy the town of Get 37:; they did so and killed a large number of the Arabs of Harla **hCA**: who had tried to raid the king's camp.

'Āmda Şeyön then set out on a punitive expedition to Delhöyā

**PAUS**, and arrived there after a march of five days. The people here had seized one of 'Amda Seyon's envoys, and burned him alive, and had massacred all those who were with him. In return the Christians massacred all the men, laid waste the country, and carried off all the women and children and cattle. Another three days' march brought him to Dagwu **£7**. where he camped, and sent out his soldiers against the people of Wargeh oc?h:, a lawless pastoral folk who knew no god and feared no man, and the usual massacre and looting took place. A punitive expedition to Dawārō followed. 'Āmda Seyōn had sent messengers to his queen carrying with them rich apparel destined for royal use, gold and other precious objects. As they passed through Dawaro the natives fell upon them suddenly and looted the royal caravan and slew all its members. As a punishment the king's soldiers laid waste the country, destroyed the food stuffs, and carried off the women and cattle. Here the king celebrated the festival of Christmas, and three days later he kept the feast of Epiphany at Bahlā AUA. Whilst in this neighbourhood he sent for Joseph, the governor of Sārkā ACh:, a town of Gojam, in the south of Abyssinia, now occupied by the Gallas. Joseph had taken an active part in the rebellion of Dawaro, and when he was brought into the presence of the king 'Anda Seyön had him burnt alive. This is the last act chronicled in the work on the Wars of 'Amda Seyon. In places the narrative resembles that of 'Ezānā, when he recounts his victories on his stelae, and the method of warfare followed by 'Amda Seyon in the 14th century of our Era is much the same as that of the Pharaohs of the XIIth and succeeding Dynasties in Egypt, and the Nubian kings of Napata and Meroë. It is interesting to note one incident in the king's campaigns, viz. that in which he was left alone by his soldiers to face the enemy, may be compared with a similar incident at the Battle of Kadesh, when Rameses II found himself alone and surrounded by the Hittites. See Rec. de Travaux, tom. VIII. pp. 126-131.

### NEWÄYA KRESTÖS SAYFA 'AR'ED 3991 hChthidge KCocs

• Newāya Krestōs was the eldest son of 'Āmda Ṣeyōn, and he reigned 28 years, 1344–1372; his name means "Vessel of Christ." Early in his reign he went to Dabra Bankual, to receive the blessing of the Abūna Madhānina 'Egzī'c, who was then a very old man. During his reign the Khalīfah of Egypt demanded excessive taxes from Abbā Mark, Patriarch of Alexandria, for he believed that the Christians were exceedingly rich; and when the Patriarch refused to pay his extortionate demands, the Khalīfah had him arrested and cast into prison. When Newāya Krestōs heard of this he seized all the Egyptian merchants in the country, and sent out horsemen to drive the caravans from Cairo over the frontiers away from Abyssinia. By these means he did great damage to the trade between Egypt and Abyssinia, both by sea and by land, and the people of Egypt complained loudly and bitterly about the Khalīfah's avarice, and the bad government of his Wazīr. At length the Khalīfah ordered Mark to be set at liberty, and entreated him to use his influence with the king of Abyssinia so that the caravans might have way-leave as before.

Newāya Krestos carried on no great war, but though his reign was on the whole a peaceful one, he did not hesitate to keep the people of 'Adal in order when necessary. Alī, the son of Sabr ad-Dīn, revolted and was deposed and kept in prison for eight years, during which period his brother Ahmad Hezba 'Ar'ed reigned. He obtained his release from prison and returned to 'Adal, and expelled his brother who took refuge in Abyssinia. Haqq ad-Din, grandson of Alī, managed to make himself master of 'Ifāt, and was able to defeat the bodies of troops, 30,000 strong, which Newāya Krestös had sent to help Alī. The translation of the body of Takla Hāymānot took place in the 25th year of the reign of Newāya Krestos, on the 12th day of the month Genbot (begins May 6). Barbara, the daughter of Newāya Krestōs, became a nun in Dabra Darēt, which was ruled by Aron, the Thaumaturge. (Basset, p. 238.) The details of the war in 'Adal will be found in Makrīzī, Hist. Reg. Islam, pp. 17-20.

## NEWĀYA MĀRYĀM WEDEM 'ASFARĒ **ንዋየ፡ ማርያም፡** ውድም፡አስፈሬ፡ OR GERMA 'ASFARE **ግርግ፡አስፈሬ።**

Newāya Māryām was the eldest son of Newāya Krestōs, and he reigned 10 years, 1372–1382; his name means "Vessel of Mary." In his reign Haqq ad-Dīn, king of 'Adal, fought a great battle with

the Abyssinians, and was killed (A.II. 776 = A.D. I 374-5). He was succeeded by his brother Sa'ad ad-Dīn. Whether Newāya Krestōs was present at the battle is not known, and the Chronicles say that "nothing is known about him." Newāya Māryām died without issue and was succeeded by his brother Dāwīt.

#### DAWIT I AQT:

Dāwīt (David I) was the second son of Newāya Krestōs, and he reigned 20 years, 1382-1411. During his reign the war between the Arabs and Christians was prosecuted with great vigour on both sides. Sa'ad ad-Din defeated the Abyssinians under Aman Morfa, the general of the Nagāshī, and took Zalān and captured much spoil, and a little later he took the towns of Zamdūwah and Bāli. Another army, led by Djan Hash, was sent by the Nagashī to 'Adal, but it was defeated by the Muslim officer Asad. A little later the Christians in a fierce fight killed the Amīr Muhammad, and massacred all his soldiers with the exception of one horseman who escaped. Emboldened by this striking success, the Nagāshī sent another army commanded by General Bārwā, who defeated Sa'ad ad-Din, and drove him to take refuge in Zaila' where he besieged him. The town was without water for three days, and when it capitulated the Christians went in and massacred Sa'ad ad-Dīn and every one they found (A.H. 805 = A.D. 1402-3). They destroyed the mosques and built churches, and for twenty years or so the Arabs were forced to endure every insult which the Christians could devise and inflict upon them. In the reign of David I a piece of the wood of the True Cross was brought to Abyssinia from Jerusalem, with whom the kings had always maintained frequent communication. There were great rejoicings throughout the country, and the Nagāshī was so much pleased that he ordered the vests (capa) of the priests, which until that time were undecorated, to be embroidered with flowers. The Nagāshī, like all Abyssinians, was a great lover of horses, and one day when he was examining a fine but restive and vicious horse, the animal lashed out and smote the king on the head with one of his hoofs, and fracturing his skull killed him straightway. He was buried in the Monastery of St Stephen on the Island of Dāgā, which is situated in Lake Şānā. A monument set up at Gēmbarū commemorates

the accident. He abdicated in 1411 and died on the 6th of October 1413.

According to Makrīzī, David sent twenty-two camels laden with gifts to Barkūk, Sultān of Egypt. He had two wives called Şeyōn Mangashā and 'Egzī'e Kebra, who gave him four sons, all of whom reigned over Abyssinia.

#### TEWODEROS (THEODORE I) ቴዎድርስ፡ ወልደ፡አንበሰ።

Theodore I, surnamed the "Son of the Lion," was a son of David I and reigned three years, 1411-1414; his mother was Queen Seyon Mangashā. Bruce says (Travels, II. p. 243), that something brilliant must have happened under this Nagāshī, for his reign is the "most favourite epoch in Abyssinia." His kindness and generosity were such that a cycle of legends has grown up about his reign. It is even said that he will rise again and reign for 1000 years, during which time there will be no wars, and every one will live in happiness and enjoy peace and plenty. The most important historical fact about his reign is that he annulled the agreement which Yekūnō 'Amlāk made with Takla Hāymānōt that one-third of the country was to be sequestrated to the Church for ever. He arranged that each province should set apart certain lands as church property, and many of his descendants and successors have considered that his generosity was too great. The Synaxarium says that he was a very religious man and that he was a great lover of sacred literature; he was a good friend to the poor to whom he gave alms liberally, and he built many churches, and had the gift of working miracles. He excelled in horsemanship and was an expert in the use of the bow. He wished to make the pilgrimage to Jerusalem, but was dissuaded from it by the Abūna Mark, who feared for his personal safety. He died on the 29th of the month Sanē and was buried in Tadbaba Māryām.

#### УЕSHAK **СЛАФ**и

Yeshak (Isaac I), who was surnamed Gabra Maskal, was the second son of David I, and brother of Theodore I, and reigned 15 years (1414-1429). He made an expedition into the country of Wagarā **076** and attacked Bētā 'Ashūr, where the Falashās of Marabā had rebelled. Wagarā is a province of Amḥarā, and lies

north of Gondar and west of Samēn. He deposed twenty-four judges who disapproved of the king's expedition to Wagara, and he defeated the rebels at Kosoge house, a little to the north of Gondar. In commemoration of his victory he built a church there called Yeshaq-Dabr, and he built many churches in Dambeyā and Wagarā. The Arabs, or Moors, continued their attacks on the provinces of Abyssinia, and Isaac set to work to train his army to meet them. According to Makrīzī, he employed one of the Mamlūks who had fled to Abyssinia to drill his soldiers, and another refugee called Tanbaghā, who had been a governor in Upper Egypt, also drilled the troops, and taught the Abyssinians how to make and use the so-called "Greek fire," Naft 1971. When the re-establishment of the army was finished Isaac began to persecute the Muslims who were domiciled in his country, and determined to invade the Arab kingdoms of 'Adal and 'Ifat; and he wrote to the "Kings of the Franks" and asked them to assist him. After the death of Sa'ad ad-Din, his six sons crossed over into Arabia and took refuge with Nasr Ahmad ibn Ashrāf Isma'il, who protected them and provided them with means for attacking the Nagāshī and his kingdom. The eldest of them, Sabr ad-Din II, was chosen as leader, and he went and established himself at Sayārah, where he was joined by many of his father's old soldiers. Sabr ad-Dīn II then attacked the Christians, and in the battles at Sarjan and Zikr Amharah, defeated them. Soon after this Nadjt Bakal, the Abyssinian general, led his army against the Muslims, and having got them on the run drove them out of the towns which they had seized, but pressing on too far and too fast he was defeated and slain by Muhammad, a brother of Sabr ad-Din II, and Harb Djāwush, one of his officers. Another brother, called 'Umar, laid waste the Abyssinian territory of Aldjab, but soon after this the Christians defeated the Arabs in a decisive battle, and as each side had suffered severely both Muslims and Christians were glad to keep the peace for a number of years. Sabr ad-Din died A.H. 825 = A.D. 1421-22, and his brother and successor Mansur promptly renewed the war. He was victorious in the battles at Jadāyah and at Mukhā, but subsequently Isaac defeated him, captured him and his brother Muhammad in 1424-25, and kept them in prison until they died. The war was continued by Jamāl ad-Din, and Harb

Djāwush defeated the Christians in three important battles at Bāli, Jadāyah and Yajzah. He burnt all the churches and seized large numbers of the Christians, whom he sold in the slave markets at nominal prices. In one of his campaigns he and his brothers laid waste Dawārō, and chased Isaac across that province as far as the Nile. In spite of their losses the Abyssinians managed to put armies in the field time after time, and at the battle of Harjāi the Muslims were defeated with such loss that all fighting was discontinued for a time. Isaac was assassinated in the year 1427, and was buried in Tadbāba Māryām. Bruce says (*Travels*, II. p. 244) that Isaac was a prince of great piety and courage. He was succeeded by his son

#### 'ENDREYAS እንድርያስ፡

'Endreyās (Andrew) reigned four, or six, or seven months, and died in March 1430. He was buried in Tadbāba Māryām.

### TAKLA MĀRYĀM OR HEZBA NĀÑ ተክለ፡ ማርያም ፡ ሕዝበ፡ ናኝ።

Takla Māryām was the third son of David I, and brother of Theodore and Isaac, and he reigned three years 1430-1433; his name means "Plant of Mary." He was succeeded by

#### SARWĒ IYĀSŪS MEĻREKA NĀŇ ሥርዌ፡አ.ያሱስ፡ምሕርከ፡ናች።

Sarwē Īyāsūs was the eldest son of Takla Māryām, who reigned four, or eight, months in 1433(?); his name means "Prop of Jesus." It was either this king or his brother who overran East Africa and made a truce during the fight between 'Īfāt and Abyssinia, and who died of the plague in 1433-34. Jamāl ad-Dīn was assassinated by his friends in 1431-32, and it was his brother and successor Shahab ad-Dīn who avenged his death and continued the war against the Christians. He reconquered the country of Bāli and burned six churches.

## 'ĀMDA ĪYĀSŪS BADEL NĀŇ ዓምይ፣ኢያሱስ፡በድል፡ናች።

'Āmda Īyāsūs was the second son of Takla Māryām, and reigned eight months, and died in June 1434, leaving no issue. The Chronicles supply no information about his acts, and the rapid succession of occupants of the throne of the Nagāshī puzzled even Maķrīzī.

#### ZAR'A YA'KÖB HCA: CONSTANTINE I

Zar'a Yā'kōb was the fourth son of David I, by Queen 'Egzī'e Kebra, and brother of Theodore, Isaac, and Takla Māryām; he reigned 34 (35?) years and 2 months (1434-1468). His name means "Seed of Jacob," he adopted as his throne name Kuestantinos **p**·hm?m. fh: *i.e.* Constantine. The summary of his reign given in the Chronicle published by Basset (Études, p. 102) is as follows: "In his time debates on the Faith took place. Abba Givorgis debated with a certain Frank, and ended by composing the Book of Mystery. In the 10th year of the reign of this king, Abba John of Wifat **24.1**: died: the king died on the 3rd epagomenal day and was buried on the Island of Daga." In other words, the Chronicler was anxious to note merely the chief religious event of his reign, and his death day. It is only from other native documents, and information derived from European countries, that we know that Zar'a Yā'kōb was not only a pious king and a lover of literature, but a brave and talented soldier; there is no doubt that he was one of the greatest kings of Abyssinia. He was the first Nagāshī to realize the fact that unless he could obtain the help and support of some European kings, his country and his Church would be destroyed by the Muhammadans whose power, and influence and wealth were increasing.

The Abbā Gīyōrgīs (George) mentioned above was the son of Hezba-Şeyōn, and a native of the town of Saglā in Amḥarā. His book was devoted to refuting the heresies and doctrines of Sabellius, Arius, Nestorius, Photinus, Origen, Biton (?), Eutyches, Severus of Antioch, Manes, etc. The "Frank" with whom he discussed the Faith before the king was Francisco di Branca-Leone, a Venetian monk and painter, who lived and married and died in Abyssinia. It was probably he who painted for Zar'a Yā'kōb's successor the picture of the Virgin and Child which created such a disturbance in Abyssinia. The painter had represented the Virgin holding the Child on her left arm as was customary in Europe, but according to the Abyssinians the left hand is the "hand of dishonour," and they wanted to destroy the picture. This, however, the king refused to do.

The chief authority for the history of the reign of Zar'a Yā'kōb is Brit. Mus. MS. Orient. No. 821 which was compiled A.M. 7276= A.D. 1784 by order of the Dadjazmatch Haylu DRA: in the first vear of the reign of Iyasu III, and the text of the section which deals with this king was edited with a French translation by Perruchon in Chroniques de Zar'a Yā'egob et de Ba'eda Mārvām. Paris, 1893. This valuable document begins with an account of the persecution of the idolaters at the beginning of the king's reign. It appears that all who admitted that they worshipped Dasek gin: and the Dail, and Guidale, Tafant, Dino, Makuawze and other idols were seized and decapitated before the public. Spies were appointed to search and "smell out" heretics, and the king's sons Galāwdēwos, 'Āmda Māryām, Zar'a Abrahām and Batra Seyon, and his daughters Del Samerā, Rôm Ganayalā and Adal Mangeshā, were slain as the result of the information supplied by the official spies. A royal decree ordered every Christian to bear on his forehead a fillet inscribed "Belonging to the Father, and the Son, and the Holy Spirit." And fillets had to be woin on the arms, that on the right being inscribed "I deny the Devil in [the name of] Christ God," and that on the left, "I deny Dasek, the accursed. I am the servant of Mary, the mother of the Creator of all the world." The house of the man who disobeyed the edict was looted and he was either flogged or killed. The persecution was directed by one Zar'a Sevon, who was nicknamed the "Seed of Satan," and whose activities stirred up the people to appeal to the king, and to prove to him the extent of his wickedness and cruelty: after this he was removed from his office and deported to Hayk, on the frontier of Shoa. Another monster of iniquity was the 'Akabē Sa'āt (i.e. Keeper of the Hour), called 'Amhā Seyon. He had access to the king at all times, no one dared to enter his house, and every demand he made on the people had to be satisfied. His personal servants were not allowed to associate with the people, they had no intercourse with women, and could not cut their hair without the king's permission; if they ate or drank in any house but their own they were killed. They were never allowed out of the sight of their "governor" the Malkañā. When the king knew of the evil deeds of the Keeper of the Hour and other high officials, he deported them, and appointed his daughters Madhen Zamadā and Berhān Zamadā in their places,

and made their sisters governors of districts, viz. Del Shamerā in 'Angōt, Bāḥr Mangashā in Gedem, Sōfyā in 'Īfāt, and so on. But apparently he found this arrangement unsatisfactory, for later he appointed a class of officers called 'Adakshatnat **Aghīī i+j+:**, and each governor had a special title in his province. Zar'a Yā'kōb seems to have been the first Nagāshī to attempt to organize his country in this way.

But this arrangement did not please all his governors, for the Garād of Hadyā rebelled and refused to pay tribute. This Garād was called Mahiko """, and he was the son of Mehmad, who held the like dignity, and the brother of 'Itē (for 'Itēgē) Jān Zēlā, who held the office of Kañ'a Ba'altihat, i.e. lady on the right-hand side [of the king]. He had made great preparations for war, and had taken as his allies the governors of 'Adal and the people of Hadyā. The Garāds of Hadyā were Gudolā, Dihō, Hadabō, Ganazō, Sagā, Gab, Kab'ēn, Gogala and Halab. Acting on the advice of the Garad Gadayto, the king deposed Mahiko, and made his uncle Bāmō, Garād of Dagēn and Garād of Hadyā in his place, Then Bāmō [and Gadāytō], accompanied by the regiment called "Dagger in the enemy" (Basar Shotal **ADC: 7+A**), set out for Hadyā and when they arrived there with the soldiers all the governors who had revolted came and made their submission to Bāmö. Māhīkō, on hearing this, collected his troops and set out for the country of 'Adal, but he was pursued by the "Daggers in the enemy," who came up with him just as he was about to enter a fortress. He was in a terrible fright, for as hc went his men unfastened their baggage and cast on the roads cloaks of silk and muslin, hoping that the pursuers would stop and pick them up, and so give him more time to escape. But Bāmō's men rode on and caught him and killed him, and cut off his head and hands and feet. When the news reached the king he sang and danced "as he was wont to do at Eastertide." When Bāmō brought the head, etc. to Dabra Berhan, the king had them hung up by the Shargun wC77:, or great gate, where the dogs and hyenas found them. Gadāytō was made free from the authority of the Garād of Hadyā for three generations, the soldier who had killed Mahiko received a grant of land, and all the other soldiers were given rich robes of honour.

Zar'a Yā'köb next devoted himself to building a palace at Dabra Beshān, and a Djāgoal 37.A: or great palisade to surround it, and he directed the operations personally. On the top of his church he placed a gold cross: such a thing had never been done before. Within the palisade he built a Nāzrēt Bēt, or storehouse for valuable objects. In Amhara, in the "land of the Sun," he built two churches, the one called Makana Gol and the other Dabra Naguadguad, and endowed them. About the same time he was formally crowned at Aksum, and appointed officials called Tshewa GBP: over all the provinces, and enlarged the power of some officials and reduced that of others. He went to the country of Dago where he had lived formerly, and founded in a most beautiful place among the mountains a church in honour of Our Lady Mary, which he endowed richly; he also established there a body of priests whose duty it was to celebrate the praise of God. He called the church "Makana Māryām," and intended Queen Gērā Ba'altīhat, who was called Ferē Māryām and was the mother of Berhān Zamadā, Madhen Zamadā, Şabala Māryām and Del Debābā, to be buried therein. The church was surrounded by high mountains.

In the seventh year of his reign, about 1441, he left Amharā and came to 'Agūbā h7.9: in the district of Tagolat 17.9.1: where he kept the festival of Epiphany. This festival is the greatest festival of the Abyssinian Church. It begins with the singing of psalms, and all day long the clergy and laity, women excepted, plunge themselves into a lake or river (Basset, *Jnl. Soc. As.*, 1881, p. 146). Whilst he was there he heard the news that the church of Our Lady Mary at Mețmāk, wherein the Virgin herself had appeared, had been destroyed by the Muslims because many of their co-religionists had been converted to Christianity after seeing the miracle. The king and his court burst into tears when they heard the news, and then he decided to build a church in the place where he was, and to call it Dabra Mețmāk. This was done at once, and he endowed it with lands, and appointed a body of priests to minister in it.

But he was disturbed during his rest in the country which he loved by the news that the "beast Badlāy," 'Arwē Badlāy **ACB**: **ARAG**:, had embarked on a war against him. He left Dagō at once, and travelling swiftly arrived in Dawārō with an army whose

20-2

general was called Hasab Bawasan. The Garad of Hadya appealed to him for help, but at the same time assured Badlay that he was an ally of his. Thus was Badlay deceived. Zar'a Ya'kob sent to the Garad of Hadya and told him to stay at 'Ayfars heach: until he told him to come. The name of the Garad was Mehmad, and he was the father of Queen 'Elênî (Helena) Kañ Ba'altîhat; as he was a Muslim like Badlay the king doubted his good faith. When Zar'a Yā'kōb saw Badlāy's army he was afraid, and he prayed to God to help him and the small force which he had with him to win the day. The "Master of the Hour" also begged him not to attempt to fight with so few soldiers, especially as he had made no plan of battle, and had not even arrayed himself in his panoply of war. But the king putting his confidence in God at once gave orders to take the parasols **£11**: and blow the trumpets **PhC\$5**: and beat the big drums Bear and Lion, and unfurl the flags, and he advanced and overthrew a part of Badlay's army. Badlay had no idea that it was the king in person who was attacking him, and was greatly disturbed. A certain soldier shot an arrow at the face of Badlay, who caught it in his hand, and then rushed up to the king intending to seize him; as he came on the king drove his spear through his neck and cut his throat, and Badlay fell dead. When the Muslims saw that Badlay was dead, they took to flight, but were pursued by the Christians who speared them and cut them down as they ran. Badlay's brother Karadin hL2.7: and his men made good their escape as far as the Hawasha APT: river, but whilst they were preparing to cross it Djan Sagana fell upon them and slew them, and cut off Karadin's head and brought it to the king. And he rejoiced at the miracle which had been wrought for him on Christ's Birthday, the 29th day of the month Tahshāsh = Dec. 25. The body of Badlāy was cut into pieces, which were distributed among the principal cities of Abyssinia. The king rewarded Mehmad, the Garad of Hadya, with robes of honour, and all the loot taken from Badlay's camp was divided among the churches of Dabra Metmāk, Seyon and other sanctuaries.

Then Zar'a Yā'kōb returned to his native village of Telk **TAP**, in the province of Faṭīgār **& m., 2C**: and built a temple to Michael; in the place where his father had lived he built two other churches, Martula Mīkā'ēl and 'Aṣada Mīkā'ēl. In the country of 'Enzardā

he built a church called Dabra Selin, and from there he passed on and crossed the River Warari and came to 'Iba in Shoa, Soon after his arrival there a great commotion was caused by the Dakika 'Estīfān £ # him 47: "the children of 'Estīfān" or Stephanites. who refused to bow the knee to Our Lady Mary and to the Cross of her Son. The king summoned them to his presence and debated the matter with them, but though he confounded them in argument they refused to change their opinions. Then the court being assembled, and the pilgrims who had just returned from Jerusalem. it was decided to inflict the punishment of death on them. Their noses were cut off, and their tongues cut out, and then they were stoned to death on the second day of the month of Yakātīt (Feb. 7). Thirty-eight days later, on the tenth day of Magābīt (March 17) a wonderful light appeared in the sky and remained there for several days. The church of Dabra Berhan was built there in eight days. The light appeared again at the celebration of the Eucharist, and again at the singing of the hymn "God reigneth." Whilst at Dabra Berhan the king sat in judgment on his people generally: some he slew, some he deported, and some he promoted to honour. When the plague attacked the land he built the church Beta Kirkös, and the plague was stayed, as far as his palace was concerned. He ordered his sons and the queens to make gifts to the church of silken hangings and books, and decreed that only the oaths taken in it were binding.

Zar'a Yā'köb next made regulations concerning the Faith of his people. He decreed that both the Sabbath and the Sunday were to be kept holy, that the 29th day of each month was to be observed as a festival in honour of the birth of Christ, and that the thirty-two festivals of Our Lady Mary were to be kept as strictly as Sunday. He established a monthly festival in honour of Michael, and festivals in honour of the nine Archangels, and the four celestial beasts, and the Prophets and the Apostles, and decreed that alms were to be given on each of them, and distributions of bread made to the poor. All these commands were written in his works The Book of the Incarnation, The Book of the Light, The Book of the Birth, The Book of the Abjuration, The Book of the Abjuration of Satan, The Book of the Substance, The Keeper of the Mysteries, and God reigneth. Whilst Zar'a Yā'köb was engaged in this work, which occupied about 14 years, he lived at Dabra Berhan, but paid occasional visits to neighbouring places like Dabra Metmāk. He died at Dabra Berhān, and was buried in Dabra Naguadguad. At the end of the account of his reign summarized above there follows a second section containing five chapters, in which are given a number of details not found in the first. Thus we find that when the king wished to translate the body of his father David I (1382-1411) to Dabra Naguadguād from Aksum, the men of Muwa'al refused to deliver up the coffin to his messengers. He was a generous benefactor of the churches. Thus to Dabra Lībānos, which was formerly called Dabra 'Asebo **EAL**: AND: he gave 150 ounces of gold, 30 pieces of silk and gold brocade, 7 vestments of pure silk, 7 gold fans, 2000 oxen, and 100 measures of the land of 'Alat. The list of his gifts and endowments of the Cathedral at Aksum fills many pages, and the reader will find them all described in the famous Book of Aksūm (ed. Rossini, Liber Axumae, p. 27 ff.).

Zar'a Yā'köb regarded himself as the head of the Abyssinian Church, and he laid down rules for its guidance and maintenance both by his decrees delivered orally and set down in writing in his books. Of the many altars to be set up in the churches there must be, he ordered, one dedicated to the Virgin Mary. He decided that the baptistery must always be on the right and outside the church. The priests were ordered by him to teach the people the Belief. the Lord's Prayer, the Ten Commandments, the Commandments of the Church, the belief in One God in Three Persons, the spiritual birth of the Son, Who proceeded from the Father, without a mother, and His second birth from Mary without a father. This religious instruction must be given in the churches and monasteries every Sunday, and every day of festival, and the civil governors throughout the country were commanded to confiscate the possessions of every one who did not obey these instructions. And Zar'a Yā'kob took care to have the clergy instructed. He sent to the monks of the Abyssinian Monastery in Jerusalem the Ethiopic (Ge'ez) text of the Canons of the Apostles and the Councils recognized by the Abyssinian Church, viz. the 127 Canons of the Apostles, the 38 Canons of Hippolytus, the Canons of the Councils of Nicaea, Ancyra, Neo-Cesaraea, the Canons of Basil and John Chrysostom,

and the Council of Constantinople. He had the Miracles of the Virgin translated from Arabic into Ethiopic in the 7th year of his reign, when Abbā Michael and Abbā Gabriel were the Metropolitans of Abyssinia. In his reign too was composed the Organon Dengel by Abbā George the Armenian, and the famous Chronicle of George of 'Āmid, better known as Al-Makin, was translated into Ethiopic.

Zar'a Yā'kōb saw that the growing power of the Arabs was a menace to his country, and he decided that he would seek the help of the Pope with the view of joining the Abyssinian Church to that of Rome, and probably also in the hope that some European power would give him material, as well as spiritual, assistance. The Patriarch of Alexandria approved of his views, and two missions were sent to Rome, the first under Abbā Andrew, the archimandrite of the monastery of Saint Anthony of Egypt, and the other under Peter the deacon. Zar'a Yā'kōb sent two Abyssinian monks from the monastery at Jerusalem to the Council of Florence (1431-1445), under Pope Eugene IV, and they convinced the assembly that their religious dogmas coincided with those of the Latins with the exception of those which concerned the double nature of Christ. The Abyssinians contended that it was only His divine nature that became incarnate, while the Latins held that He possessed two natures, the divine and the human. This remarkable embassy is the subject of a painting still preserved in the Vatican, and according to Bruce (Travels, II. 247) it is the only evidence that such an embassy was ever sent. It is said that Zar'a Yā'kōb signed the decree which united the Abyssinian and Roman Churches, and it was probably as a result of this that the Pope permitted him to found an Abyssinian Monastery in Rome. Some authorities think that communications had passed between Pope Alexander III in 1177 and the Nagāshī, and that two kings of Abyssinia had sent letters to the Pope in 1297 and 1305, but the evidence that such was the case is unsatisfactory, to say the least of it. There is little doubt that Zar'a Yā'kōb was the first king of Abyssinia to open up communication with the Pope.

.The last years of the reign of Zar'a Yā'kōb were troubled by the frequent attempts made to dethrone him by his son Ba'eda Māryām, who was greatly aided and abetted by his mother the

Oueen Seyon Mogasa. The young man was anxious to succeed to the throne, and probably felt that his father was reigning too long, and his mother seems to have shared the same views. At length the king came to think that the queen was conspiring with the principal ecclesiastics of Abyssinia to dethrone him, and he ordered her to be flogged. This order was carried out, and she was beaten so cruelly that after a short time she died and was buried secretly in the church called Makdasa Māryām near Dabra Berhān. When her son heard of her death and burial, on the day of the anniversary of her death he took incense and candles and went and made an offering in the church where she was buried. When the king heard of this he was filled with rage, and ordered Ba'eda Māryām to be tied hand and foot, and he inflicted very severe punishments on him and his servant Maharī Krestös for a long time. At length the priests of Dabra Lībānōs and Dabra Kasō, and 'Abūķīr, the prior of 'Endagabtan An C: IN 327 nm ?:, wrote to the king and entreated him not to ill-treat his son, for he was under the protection of Takla Hāvmānōt and themselves. The king released his son forthwith and his hatred for him was turned into ardent affection. He heaped every kind of honour on him and gave him authority over all his officials, including the Djan Serag **T7:847**. When the king was seriously ill he sent for his son to come to him, and when he was dying, all the princes except Ba'eda Māryām were sent out of the room, and the king told him that he was to succeed him as king. Zar'a Yā'kōb died on the third day of Paguemen (Sept. 6), on Sunday at the ninth hour (3 p.m.). Thus died one of the greatest kings of Abyssinia, who because of his wisdom and foresight and understanding gained, even during his lifetime, the reputation of being a second Solomon.

### BA'EDA MÂRYÂM I **ÎNCIPI**, SURNAMED CYRIACUS

Ba'eda Māryām was born about 1448, and the early years of his life were passed at Dabra Berhān; he reigned ten years, 1468– 1478. His name means "he who is in the hand of Mary." The Chronicle (Basset, p. 102) says that it was he who caused the "Frank" (*i.e.* Branca-Leone) to paint the picture of Mary and Christ which so greatly exasperated the Abyssinians. This picture was placed in the 'Atronsa Māryām (*i.e.* Throne of Mary), which was in

a town of the same name in the south of Amhara, on the left bank of the 'Abay liver, and there it remained until the third year of the reign of Theophilus (1709). In that year the Gallas came and broke open the church, killed the priests and carried off all the men and women into captivity. The picture and the coffin containing the remains of Ba'eda Māryām were hurled over a precipice on Sunday the 19th day of the month Nahase (August 23). From the description of the reign of Ba'eda Māryām as found in the Chronicle of Hāylū (Brit. Mus. MS. No. 821) we obtain the following: As soon as his father was dead he summoned Abba Matthew of Dabra Dāmō, and other clergy, and giving them incense told them to pray for his father and himself. On the following morning he issued a proclamation pardoning all prisoners and giving all exiles permission to return to their homes. Then he took the direction of the cavalry into his own hands, and nominated a set of new rulers over the provinces. He revived the old organization of the country which his father had set aside. He had all the men who had made false charges of idolatry against certain people brought before him, and they were condemned to be punished by the whip of cords, or by rods (bastinado), according to their degrees of guilt. The festival of the Cross was celebrated soon after at Dabra Berhan, and the king made a tour of the churches with his face and form uncovered; this no other king had ever done, and the people rejoiced greatly. He gave orders that the contents of the four great treasure stores, Nazret Bēt, Mangeshet Bēt, Barakat Bēt and Gadal Bet should be transferred to the Gasambe 7090: of Shoa. He visited Dabra Metmāk and many other towns, and came to Naguadguad and entered the monastery, and 40 days after his father's death he attended the memorial service held in his honour. He went on to 'Atronsa 'Egzī'etna Māryām, and cleared a place in the forest where he built a large church. The site had been bought by Sayfa 'Ar'ed (1346-1374), who wished to build a temple there but had not done so, and Zar'a Yā'kōb had sent an altar there and called its resting-place Dabra Parāķlītōs. Ba'eda Māryām furnished the church with great splendour and endowed it richly. At one time this church possessed a very fine library. He went on to Djedjenō **EET**: and made ready for his coronation. Three pieces of wood were inscribed with the names of Gabra Maskal, Dāwīt

(David) and Constantine, and the king drew one of them, and fate gave him the name of David for his throne name. When the king entered the coronation chamber a bull and a lion were brought to him and he was expected to cut the throat of each: but, like his father, he refused to do it and ordered the bull to be killed and the lion to be set free. When the coronation was over he returned to 'Atronsa Māryām and then he built the temple of Meshala Māryām.

At this time he heard that some people were complaining that he passed his life on horseback, and neglected the kingdom; the malcontents were seized and brought before him, and when by his orders the muscles of their feet were slit they were deported to various places. And when certain men said that he was more severe than his father, he sent out heralds to order the people to use moderation in their speech. Whilst he was in this neighbourhood an embassy from Meḥmad, son of 'Arwē Badlāy, king of 'Adal, came and brought gifts and asked him to make peace with them. They promised to bring an annual tribute if he would prevent his soldiers from overrunning their country. He entertained them royally and gave them rich robes of honour. He then went on a hunting expedition in the district of Guadalō, and when this was ended he went to Dagō and built there the church of Dabtarā Māryām.

Ba'eda Māryām next began to make an expedition into the eastern and south-eastern parts of his kingdom. He and his army marched to Yatchěkā ????, and the people of the frontier town of Hayk received him with great joy. From Danka he went on to Yegzā **L**<sup>7</sup>H<sup>1</sup>, and all the people turned out to greet him gladly; their clergy and their wives were with them, and the former sang hymns and the latter danced to tambourines. Still marching eastwards he came to a very high mountain, where he ordered a church to be built and called Manbara Māryām; passing on he came to Wanzage and Kuakuara, where he halted and spent Saturday and Sunday. On Monday he came to the River Mera 24:, which flows into the Takaze, and then to Zabel. Ba'eda Māryām had now reached territory where the natives were likely to show hostility to him, and he reviewed his army, and then made them march in battle order as far as Sawetā, that is to say to the land of Mangafō, where his predecessor Isaac (1414-1429) had set up his tent. Here

the various divisions of his army camped, each having a camp to itself. He next issued an order commanding all men whose wives were with them to send them back to 'Ayde'a here, where Queens Gerā Ba'altīhat and Kan Ba'altīhat were living; he who obeyed not this order would be slain. Officers and men were then sent on by him to Mabra, ostensibly to prepare the way, but they were ordered to give battle to any enemies they might meet on the road. His objective was the country of Dobe'a R-nk , which was inhabited by cunning savages who raided caravans and killed at sight, and always saved themselves by flight. When the men of Dobe'a saw the leader of the army wearing a lion's skin, and holding shield, lance and bow in his hands, they knew he was the king, and they swiftly fled and disappeared in their hiding-places. Their oxen, camels and asses they had taken care to send for safety into the country of Takınö before the arrival of the king. When the king of Dancale 23ho, a country to the cast of Abyssinia. and situated on the sea-coast, heard that the Nagāshī was going to make war on Döbe'a, he sent him gifts, viz. a horse, a mule laden with dates, a shield and two javelins, with this message: "My Lord, I also am in my camp ready to prevent these people from coming to attack [thec]. If they are thy enemies I will stop them and seize them. This is the reason why I have not come to thee." The king replied, "Thou hast done well: let them not enter thy territory." On the day of the Epiphany the king had a pit dug in the earth, and when it had been filled with water, which had to be brought a considerable distance, he celebrated the festival of the Baptism of Christ.

This done Ba'eda sent out a company of soldiers to fight the men of Döbe'a, but to the king's annoyance the savages defeated his men and killed many of the Christians. It seems that the soldiers should not have engaged the enemy without his consent, and that he wished to take part in the fight. To punish these soldiers he had the lung of an ass and the lung of an ox tied to them, and kept them standing naked for ten days in his royal tent. In his wrath he took an oath before his whole army and swore that he would not leave that country until he had tilled the ground and sown wheat in it, and his horse had eaten of the crop that grew from it. And turning to his men he said, "Fight boldly, and give up all ideas of returning to your homes." Then he sent troops under Djān Zeg, the Garād of Bālī, to carry the war into the country of Gām, but the enemy killed him and large numbers of his soldiers. The king was anxious as to the success of this raid, and he sent messengers after the Garād to find out what had happened to his general: these brought back to the king, very late at night, the news of the defeat of the Christians. Having exhorted his soldiers to have no fear, but to trust in God, Who would help them in His good season, he evacuated the country of Dōbe'a and retired to Hayā in Tigray. The climate of Dōbe'a was, and still is, very unhealthy, and his soldiers were suffering seriously from intestinal complaints. He pitched his camp at Hayā, and sent for his queens to come there, and he ordered his soldiers to send for their wives and settle down in Tigray.

At that time Dian 'Amora was fighting against 'Amba Nahad, the governor *PPT*: of Salamt, and Ba'eda Māryām sent for him and questioned him about 'Amba Nahad. The warrior reported that he and his men had been fighting the enemy according to his orders, and then asked the king why he had not sent for them to go and fight the men of Dobe'a. And he added, "We will destroy the men of Dobe'a for thee." Then the king fasted and prayed for victory, and made a great votive offering to the Virgin Mary, and sent 1000 ounces of gold to Tigray for distribution among the monks and the poor and needy. When the men of Dobe'a saw that the mind of the king was set upon their destruction, they collected their camels, oxen, wives and children and departed in various directions, and their governors having loaded all their possessions on the backs of beasts did the same. Hearing this, the king gave orders to the governors of Tigray and Dāmot to pursue them, and at the ninth hour he sent out his cavalry to help them. He himself left his camp at midnight, and, riding all night, came up with the enemy in the morning and attacked them forthwith. An indiscriminate massacre of men, women and children took place, the fugitives were ridden down and slain, and all the possessions of the enemy fell into the hands of the Christians. Ba'eda Māryām made his winter quarters in that place, and having given to the Abūna, Yemrehana Krestös, 215 ounces of gold, a cross of gold, mitres and a cope, sent him back to his own country. Later many of the men

of Döbe'a became Christians, and the king showed favour to them, and restored to them their own cattle and added to them many which he had looted in Wadj and Ganz, which lay to the south of Shoa. He built a church in honour of the Virgin Mary and planted avenues of orange and citron trees, and vines, and grew crops of wheat on which his horse fed according to his vow. Whilst he was in this country he made the lady Ba'āleta Sheḥenā a queen, and she took the name of Dāwīt 'Ērā **\$R†**:**b/**:

It was the king's intention to go to Aksum to be crowned, and he sent orders to his officers and governors to make all the necessary preparations; but hearing that Lada'e 'Esman Ago: har , king of Adal, the successor of Mehmad, was marching against him, he countermanded the orders, and told his officers to rejoin him. When they came back he marched again into Dobe'a, where he celebrated the festival of Christ's Baptism, and ordered the death-day of the Virgin (21st of Ter = Jan, 27) to be celebrated as a festival. He regulated the social condition of the peoples of Angot, and directed the people to devote themselves to agriculture and not to war, and then left Dobe'a and marched on to Angöt. At Wasel he ordered the queens to go with their attendants to Amharā and Manzeh, whilst he went on to Gedem and Lāwō Gabayā, where he took stock of his horses and his war-equipments. When in Katcheho # Pr:, in 'Ifat, he learned that the people of Adal came there and was told what they did; at Tobeya Mas: he set up a tent of suf her: as did his father David I (1382-1413). At Dabra Berhan he found the honeysuckle (?)-tree, kagā  $\mathbf{PJ}$ ; which he had planted when he was a boy there, and he overlaid it with a covering of silk and gold brocade. Passing through Sarmat and Zango and Yalabasha he was informed that his queen Romna, i.e. the "pomegranate," had given birth to a son, and the news filled him with joy. Forty days later the child was christened 'Eskender (Alexander). Later Romnā gave him another son, who was called 'Enkua 'Esrā'ēl 072: Micha: At this time the men of Tanatsh and others plotted against the king, and they were seized and deported.

Whilst Ba'eda Māryām was in Abasī he sent Gabra Īyāsūs to make war in Adal, and when the general arrived there he found that the governors of the country had made a league and were about to invade Abyssinia. He and his army attacked the Muslims and defeated them and took prisoner the governors Guasātj Guētā, Sid Aḥmad, Erōr, Gedāye, Kuashm, Haragāye, Farāsh Shūm and others.

After this victory Ba'eda Māryām went to Dabra Naguadguād and held a memorial service for his father, and then passed on to Kelanto and built and endowed another church. He then removed the tombs of his fathers to the church of Atronsa Māryām. That of Theodore I (1413-1414) from Mareha Bētē in Shoa, that of Germa Asfarē (Newāva Mārvām, 1372-1382) from 'Asarō, and that of Yekūnō 'Amlāk from Yekūnō; with these were the tombs of eighteen other kings and ecclesiastical officials, and the body of Takla Iyāsūs, his beloved teacher who had taught him the Psalms. He was then formally crowned in the country of Djagno **E94**: and with him the queen Gera Ba'altihat Djan Sayefa. And there was present Queen Kañ Ba'altîhat, whose name was 'Elēnī OAL: and who was greatly beloved by the king and his people. Meanwhile the people of Dobe'a began to raid the country again and the king sent an army against them, but his soldiers were defeated and many Christians slain; in a subsequent fight the Christians were victorious, and he built a church in Dobe'a and tried to convert the pagan negro tribes of that country to Christianity.

About this time Ba'eda Seyon determined to occupy the country of Dobe'a, and he remained there for four consecutive years. He built a palace (?) at Wadj **of**:, but in spite of this the negro peoples of the south and the Muslims of Adal on the east continued to raid the country, and he was obliged to send Maharī Krestos and Gabra Iyasus with a large force to crush these enemies. But these generals knew apparently what the king did not, that the Abyssinians were no match for the savage peoples of the south, and that to crush them once and for all was impossible. One army set out under Mahari Krestös, and was defeated in the first encounter with the warriors of Adal; the general was slain and the Christians turned and fled. The second army under Gabra Iyasūs followed, and was cut to pieces by the Muslims, and the general slain also. These defeats afflicted the king greatly, and, feeling that he had in some way incurred the wrath of heaven, he sent 2000 ounces of gold into Tigray to be distributed among the poor, and 500 ounces to the Abūna at Dabra Lībānōs to secure the salvation of the souls of those who had been killed in the two recent defeats of his soldiers. Ba'eda Māryām died on the 12th day of Hedār = November 19, 1478, at 'Abāsī Wērā Gabayā **^{1478} ^{1478} .** 

In the wars which 'Amda Seyon and his successors had carried on against Badlay, Mehmad his son, and Lada'e 'Asman, kings of Adal, their defeats were more numerous than their victories. The wars of Ba'eda Māryām, as we learn from a text published by Perruchon, were all conducted during the first six years of his reign, and his last and greatest defeat took place in 1474. After that he made no further attempt to subjugate Adal, and during the last four years of his reign he devoted himself to the development of the Christian religion in Abyssinia. He had four sons: 'Eskender and 'Enkua 'Esrā'ēl by his wife Romnā ('Elēnī), Theodore by his wife Ercsh-Gazet, and Na'od by his wife Kalayopa or Calliope. During the reign of Ba'eda Māryām, and whilst he was absent from his capital on a campaign, "a violent commotion arose among the clergy at home" (Bruce, Travels, II. p. 265). After the Council at Florence a number of Syrian and Egyptian monks came into Abyssinia with the Abūna, Yemrehana Krestos, and they preached the heresy which denied the consubstantiality of Christ. They admitted that He was perfect God and perfect man, but said that His human body was not made of flesh, with blood, arteries, etc., like ours, but of an ineffable substance peculiar to Himself. The clergy assembled and discussed the heresy and condemned it, and of those who professed it some were tortured to death, some were exiled to the Kolla, and the rest were stripped naked and cast adrift without meat and drink to perish in the tops of the highest mountains. The king took no part in these proceedings, which will illustrate the fanaticism of the Christians of Abyssinia at this period. Mention has already been made of the uproar in the country which was provoked by the picture of the Virgin and Child painted by Branca-Leone. In that case Ba'eda Māryām refused to listen to the popular clamour which demanded its destruction, and when many of the leaders of the malcontents were found to disappear quietly, the rank and file of them decided that they had better hold their peace. The king died of some intestinal complaint after a short illness; some think that he died of cholera, which may

well be the case, but others think that he died through the effects of poison administered to him by one of his fanatical subjects. Ba'eda Māryām revived the old custom of banishing the sons and brothers of the reigning king to a high mountain, where they were kept in a state prison until the king's death. The mountain chosen by him for this purpose was not Dāmō but Gēshenā. For a statement of the benefactions made to certain churches by him, see Rossini, *Liber Azumae*, No. xxiii. p. 31.

#### 'ESKENDER **አስክንድር**', CONSTANTINE II **ውስጠንጠ.ኖስ**#

'Eskender, or Alexander, was the son of Ba'eda Maryam by Queen Romna, or 'Eleni (i.e. Helena), and reigned 15 years; he ascended the throne in 1478 and died on the 12th day of the month Genbőt, A.M. 6986 = A.D. 1494. As soon as Ba'eda Māryām was dead, Romna brought her son down from Mount Geshena, and according to his father's wish he was at once crowned king in the presence of the king's chaplain, and Tasfa Giyorgis, the "Keeper of the Hour," and the Beht Wadad nht: offer on the right was 'Anda Mīkā'ēl, and the Beht Wadad on the left was Badlā Re'ed. The Chronicle says that he was a child, "good, pure and sweet," and during his reign there was peace and joy throughout the country. His mother Romna, or Romna Wark, "the pomegranate of gold," to give her her full name, acted as regent, and she and the other high officials agreed on all points in matters connected with the government. Three of the superior clergy, 'Abba Hasabo, 'Abbā 'Āmdu, and one Me'emān, complained of the autocratic rule of Tasfa Giyorgis, and many approved of their complaints: the malcontents were seized and punished, and some were deported, and of the latter many died on the way. The young king went to Yalabāsha, where his father had lived, and was crowned there and performed the ancient ceremonies. In his reign a number of bishops came from Jerusalem, the priests increased in number, and the churches were rebuilt or restored. He left Shoa and went to Amharā and visited Ganata-Gīyōrgīs, Dabra Naguadguād and 'Atronsa Māryām, where he held a service to commemorate his father; and he finished the building of 'Atronsa Maryam which his father had begun. Then he and his chief minister Za-Selūs H/"AA returned to Shoa.

The Chronicle goes on to say that 'Eskender was of a bold disposition and was an expert horseman, and well trained in the use of the bow and shield and spear, and that at the same time he was gracious, compassionate and merciful. But he unfortunately let the soldiers get the upper hand, and though they oppressed the people cruelly he did nothing to restrain them. In the second year of his reign he determined to make war on Adal, and though the clergy advised him not to do so, he persisted in his intention and set out for Dakkar, which was the seat of the Arab kings of Adal, and lay to the east of Abyssinia, and he destroyed the houses and mosques of the town. When he left the town to return to Shoa, the Muslims pursued him, and when he began to fight them all his soldiers ran away: the Muslims gave chase, and though they were few in number they cut down and killed many Christians as they ran, and captured a number of prisoners. The king managed to escape and reached his palace unharmed. Here for a time he lived nursing plans for another attack on Adal, which however did not take place. In memory of his dead soldiers he built a temple called Dabra Meshwa'e RnL. *πμ***φ***i*:, *i.e.* the Monastery of the Offering, or sacrifice. One day when he was in his chamber an envoy came and said, "The men of the 'Arho have killed Taklay, thy favourite slave." According to d'Abbadic (Dict. Amar., col. 458), "'Arho" means a "caravan." That evening the king set out to go to the place where his slave had been killed, and when the men of the May 72: caravan saw him and his men, they thought that they were ordinary soldiers who had come to punish them for their crime, and did not recognize the king. The caravan men attacked the royal party and shot at them with their bows in the darkness of the night, and the king was wounded and died on the 12th day of Genböt, and was buried at Dabra Wark in the province of Godjam. When the Abyssinians heard of this they went to 'Arho and massacred everybody, men, women and children. The body of 'Eskender was placed in a temporary tomb, and Za Selūs and his soldiers rode off to Amharā to appoint a king, ordering the men who had charge of the king's body not to let anyone carry it away. When Za Selūs arrived and appointed the man of his choice as king, he found that the people of Shoa had already made 'Amda Seyon, the son of

ВI

2 I

'Eskender, their king. The people of 'Amharā made war on Za Selūs and killed him and all his party and all the officials who had conspired with him.

The account of 'Eskender given by Bruce (Travels, II. p. 295) is somewhat different. According to this the fight at 'Arho (the Arno of Bruce) was a real battle, and in the midst of it Za Selūs treacherously retreated, leaving the king to bear the brunt of it, and surrounded by enemies. He was pressed hard by an Arab who carried the green flag of Muhammad the Prophet in his hand, but he turned suddenly and smote the Arab with his javelin; as the man fell from his horse 'Eskender dragged the green flag from his hands, and speared him with the spear that bore the green flag. The Arab, who was the son of the king of Adal, fell dead, and seeing this, the Arabs fled. Then, hearing that Za Selūs had gone to Amharā, and was preaching sedition as he went, 'Eskender followed him with a few troops, and arrived in Tagulat. The second night of his stay there emissaries of Za Selūs set upon him by night and murdered him whilst he was asleep. They hid the king's body for three days, but it was taken from its hiding-place by Takla Krestos who carried it about the country and showed it to the people, who rose in a mass and made Andreas (sic), 'Eskender's son, king.

In the year 1487 John II, king of Portugal, who had always been anxious to enter into communication with "Prester John." sent on a mission to the East the navigators Pedro de Covilham and Alonso, or Affonso de Paiva, believing that this elusive potentate was a king of India. At Aden the two envoys separated, de Covilham continuing his journey eastwards, and de Paiva returning to Abyssinia, where he was murdered. In 1490-01 de Covilham entered Abyssinia and made his way to the court of 'Eskender at Tagulat (1492), where the king received him with great honour. 'Eskender made him his confidant and counsellor and found him so useful that he would not allow him to leave the country. For further details of his life see above, p. 180. According to some authorities 'Eskender was murdered in 1492, but his death was hidden by Queen Helena and her advisers for nearly three years (Morié, tom. 11. p. 228), fearing that Za Selüs would succeed. in placing a usurper on the throne.

#### 'ĀMDA ŞEYÖN II 999 C: RP 3:

'Eskender was succeeded by his son 'Amda Seyon, who was only seven years old when he ascended the throne; he reigned six or seven months and died before the end of 1494. Curiously enough many of the Chroniclers omit to mention this king, and the same is to be said of Damianus Goez, Alvarez and Tellez. Bruce alone states the facts nearly correctly. With the help of an eclipse of the sun in 1553, by reckoning backwards to 'Eskender he proves that the successor of 'Amda Seyon ascended the throne in 1495.

### NĀ'ŌD 'ANBASĀ BAZAR ናዖድ፡፡ 0ንበሳ፡፡ በዐር።

Nā'ōd, the successor of 'Āmda Seyōn, and brother of 'Eskender. ascended the throne in 1494 and reigned 13 years, taking as his throne name 'Anbasā Bazar; he was the son of Ba'eda Māryām by his second wife Kalyūpa (Calliope), and was born at Gabargē **MC2**: on the day of the defeat of his father by the Arabs, and was therefore declared to be unlucky. This last statement is given on the authority of Bruce. He died on the 7th day of the month Nahasc = July 31, A.M. 7000 = A.D. 1508, and was buried at Geshi Ambā-Nagast. When 'Amda Şeyon died Na'od was shut up in the Amba of Geshena, and Queen Helena did her utmost to get 'Anko 'Esrā'čl, the third son of Ba'cda Māryām, made king, so that she and Takla Krestös might continue to govern the kingdom. As soon as the soldiers heard of this intention, they seized Takla Krestos, and went to Geshena and liberated Na'od and made him king. Whether they were influenced by the monk John, who declared that he had heard a voice from heaven which said that Nā'od should reign, cannot be said. The first act of the king was to publish a general amnesty, and this brought peace into his country and pleased all classes. The "proud bowed their heads, the good were honoured by the king, and the wicked were deported." One Andrew, a monk, talked slightingly of this proclamation, and the king sent for him and had the tip of his tongue cut off in his presence. Takla Krestos bore himself insolently, and used all his efforts to stir up a revolt against Nā'od. He collected his horsemen and rode to 'Ifat and preached treason, but the people, so far from following him, bound him in fetters and took him to the king. Nā'ōd contented himself by ordering him to be deported, and those

21-2

who had charge of him put out his eyes. In 1498 Nā'öd translated the body of Zar'a Yā'kōb, who died on 26th August, 1468, to the Island of Dagā, and praised him for the action which that king took against the Jews, who nominally had embraced Christianity, but who secretly cursed Christ and Mary and the Eucharist.

The Chronicle from which the above facts are taken (see Perruchon, Journal Asiatique, 1894) contains no mention of the war which, according to Bruce (Travels, II. p. 301), Nā'od waged in Adal. This was directed against one Mas'ūdī, a general of the king of Adal, who had for many years, during the season of Lent, been in . the habit of raiding Abyssinia, burning the churches and killing the Christians. He chose the season of Lent for his raids because the Abyssinians fasted rigorously at that period, and were therefore unable to fight with their usual fierceness. Nā'od collected an army which contained only Abyssinians and marched out to fight Mas'ūdī. He encamped in a very strong position, as if afraid of the Arabs, and they, against their general's advice, began to attack the Christians, who made no resistance. They rushed into Nā'od's camp, where his soldiers were waiting for them, and as they entered they were killed by men who had been invisible. The rest fled, but Nā'ōd pursued them, and rescued the prisoners and the cattle which were being driven away. He advanced to the frontier, where envoys from the king of Adal met him, and he agreed to make peace with him if he would restore to him all the prisoners which Mas'ūdī had taken during his last raid. Nā'od said he would wait there for 15 days to receive them. The king of Adal, terrified at the defcat of the hitherto invincible Mas'ūdī, hurriedly collected the prisoners and sent them back to their king.

During another raid made in Bālī by the Muslims under Wanāj Djān **Dian Dian *

seized by the Muslims. A little later an army of Christians led by Jabra Tadrīyās came and attacked Wanaj Djan, and the battle raged for three days and three nights, and as the Christians were "like ants" in number, and were continually reinforced, the Arabs were routed with great loss. Wanāj Djān took his harīm and soldiers and set out for his own land, but when he arrived at the River Wabi he died. Muhammad the king came to mourn him and to avenge him; the Christians fled. Later Wasan Sagad marched against the Arabs, who stood their ground and were slain as they sat on their horses. Nür Ahmad was wounded in the belly, but Wasan Sagad hcaled him. Simon, the son of Wanāj Djān, was taken prisoner at the battle of Del-Maida, and the Christians converted him and gave him his father's rank and position. (See Journal Asiatique, 1884, p. 331 ff.) Thus Nā'od fought no more, but returned to Tagulat and devoted himself to the development of his country. When he became king he treated de Covilham very cruelly, and kept him by force in Abyssinia, but when he saw that the Portuguese had resigned himself to his fate, he restored to him the honours which 'Eskender had bestowed upon him, and added to them, and de Covilham gained great power and influence in the country. He was able to communicate frequently with the king of Portugal, and it was probably at his suggestion that Portuguese missionaries were sent to Abyssinia.

#### LEBNA DENGEL, DĀWIT (DAVID) II, WANĀG SAGAD I **ልብን፡ድንግል፡ጓዊት፡ወናግ፡ስንድ፡**

The Chronicle published by Basset (p. 103) says, "Up to this time, the country had neither been dismembered nor invaded by any enemy; on the contrary, the kings [of Abyssinia] had conquered many kings. 'Āmda Ṣeyōn (I) defeated ten kings even before he had collected his troops. The invasion of our country by enemies began under King Lebna Dengel, the son of King Nā'ōd." Lebna Dengel means "incense of the Virgin," and the word "Wanāg" in his throne name, Wanāg Sagad, means "lion."

Lebna Dengel was the son of Nā'öd by his wife, the distinguished Queen Sabla Wangēl **Ă-IA: Ø72A:**, and he reigned 32 years and 32 days, *i.e.* from the 18th of Naḥasē (22nd August 1508) to the 5th of Maskaram (13th September, 1540). He had four brothers:

Victor (a half brother), who was slain in battle, Jacob, who prcdeceased his father, Claudius and Mīnas. As Nā'õd had several children, the choice of a successor to him caused some dissensions in Abyssinia, but it was soon decided by the wise old queen Helena, who had already governed the country under four reigns, and by the Abūna Marcus, that Lebna Dengel should be the new king. The Abyssinians agreed to this decision, for the queen had for many years directed affairs of state with conspicuous success, and had managed to stave off the invasion of the country by the Muslims, which she saw was coming nearer and nearer. By race she was an Arab, and her father was Muhammad, governor of Dawārō, and her great wish was to see peace between the Adalites and the Abyssinians. She realized to the full that in the end the Adalites, at least that section of them who were Arabs, and were of superior ability in every way to the Abyssinians, were certain to become masters of her country, and she foresaw clearly the ruin and destruction which would follow their invasion if they entered Abyssinia as conquerors, flushed with victory and drunk with religious fanaticism. Besides using every effort to maintain peace, she spared herself no trouble in trying to make the Portuguese allies of the Abyssinians, for through their fleets they were masters of the Eastern seas, and they had at that time the monopoly of all the sea-borne trade between India, the Persian Gulf, southern Arabia and Somaliland. When she set Lebna Dengel on the throne he was about eleven or twelve years of age, and obviously could know nothing about the government of his country or the political situation. She did the best possible thing for her country, as subsequent events proved clearly, when she kept the government of the country in her own hands. And it must be remembered that the only successes in war which Lebna Dengel gained came to him during her lifetime. The principal authorities in Ethiopic for the reign of Lebna Dengel are the Chronicle published by Basset from a Paris manuscript, and the Life of the King contained in the great history of Malak Sagad which is found in the Bodleian MS. No. XXIX and in Brit. Mus. MS. Orient. 821. (See Dillmann, Cat. Codd. MSS., p. 76 ff.; Wright, Catalogue, CCCXCII; and Zotenberg, Cat. Bibl. Nat., No. 143.) The Ethiopic text of the latter has been published, with an Italian translation by Rossini, in the *Rendiconti* of the Accademia dei Lincei, Rome, Sept. 1894, and from this edition the following facts about the first part of the reign of Lebna Dengel have been derived.

Lebna Dengel was twelve years old when he ascended the throne, and up to that time he had devoted himself, after the manner of princes, to exercises in horsemanship, shooting with the bow, and hunting wild beasts. His counsellors and directors were Queen Helena, his mother Nā'od Mogasā, and the general Wasan Sagad, "the father of the poor," who was killed by the Gerād 'Abīd at the battle of Korkorā. In his 20th-year (1527?) Lebna Dengel marched against Mahāmad, king of Adal, whose army was led by Mahfüd, and he defeated him and routed his army. Mahāmad managed to escape, chiefly through the help of the Muslims who lived in Dawārō. Lebna Dengel then invaded Adal and burnt towns and destroyed fortresses, and he laid waste the king's castle in Zankar. No man raised a hand to stop him, for every one had fled in terror before him, and he captured many prisoners, men, women and children. At that time there was universal peace and contentment in Abyssinia, the weak were helped, the poor were protected, and the king's throne was established on justice and mercy. At the close of the 20th year of the reign of Lebna Dengel there rose up in Adal Ahmad, the son of Ibrāhīm. From his youth up he was a restless, wild man, and when he proclaimed that he was against the Government, rebels and malcontents gathered about him, and he formed a large army. Attempts were made to suppress him by the governors, but he defeated over and over again all the troops that were sent against him. His fame spread throughout the land, and his name inspired terror even in the hearts of the Muslims of Adal. Meanwhile Lebna Dengel was devoting himself to the study of the Scriptures and religious works, and in converse with holy men among whom was Sarsa Dengel.

In the 19th (?) year of his reign Lebna Dengel sent Dēgalhan **g.7AU7**: with a large, well-trained army into Adal, and he marched thither by the 'Ifāt road. He swept through the country of Adal like a flame of fire, and made prisoners of all the men and women he found in it, and even seized Fat[ma], the mother of Katchtchen Abböker **P7: hnnC:**. When she was taken before Dēgalhan

she said to him, "What is the good of having captured me? My capture will be the end of the burning, and your conquest will turn into defeat. My son is a bold, strong man, his heart is ready to fight, and his feet are swift to run to war and to shed blood. Verily if you do not send me back, my son shall never rest until he has delivered me from your hands." And whilst the words were on her lips Gran appeared suddenly, and descended upon them like a thunderbolt. The Christians fled helter-skelter, no man knowing or caring where he was going as long as he could get away. The mounted soldiers left their horses and mules and ran away, and no man tried to save any possessions he had. This crushing defeat of the Christians took place in Kebot. The fugitives ran in all directions, some went to Dawaro, some to Fatagar, some by 'Ifat and some by Gedem. Everything fell into the hands of Gran, z.e. the "Left-handed," whose name was Ahmad, the son of Ibrahim, and his army was swelled in numbers and he was filled with pride and arrogance. Giān was victorious in another battle with the Christians at Shamberā Kuerē NPnL:HL: and returned to his country with great spoil. With the second coming of Grafi the real tribulation of the Christians began. He burnt Dabra Lībānös and a large number of churches in Dawaro, Fatagar and Shew. In the second year of his second raid he burnt the churches of Amhara, including Makana Seltase, and Atronsa Maryam. His power was great, and he ruled from the Sea of Aftal to the Sea of Dakhano Rhe: , i.e. from the Island of Zeyla to Massawah. Lebna Dengel was buried in the monastery of Abbā 'Aıagāwī, or Dabra Dāmõ.

Curiously enough the chronicler of the above has failed to give a proper idea of the importance of the victory which Lebna Dengel gained over the Adalites and the clever strategy which he employed on that occasion. There was a large, deep valley between Fatigār and Adal, with precipitous mountains on either side of it, and a very narrow pass at each end. The king divided his army into two parts; he took command of one, and the Beht Wadad commanded the other. Secretly he led his army to the pass at one end of the valley and remained there hidden. The Beht Wadad then threatened an attack on the Adalite army on the plain; and the Arab general, fearing the result of a battle if fought there, led his

soldiers through the narrow pass into the valley, and the Beht Wadad and his army followed. Thus the Adalites were shut up in the valley with a hostile army at each end of it. The Arab general Mas'ūdī, or Mahtūd, persuaded his king Muhammad to leave the fighting to him, and he was only too glad to make his way out of the valley by a way which the general showed him. Then Mas'ūdī sent a challenge into the Abyssinian camp, and offered to fight any man of rank in the army in single combat, provided that the victory should be accounted to belong to the army whose champion was victorious, and that both Christian and Muslim should withdraw their troops without further bloodshed The challenge was accepted, and Gabriel Andrew, who had lost the tip of his tongue through his plain speaking, by general consent became the champion of the Christians. The protagonists met and the fight began, and Andrew, watching his opportunity, struck the Arab between his neck and shoulders, nearly cleaving his body in two, and the Arab fell dead on the ground. Andrew cut his head off and threw it at the king's feet, saying, "There is the Goliath of the infidels," These words served as a signal to charge, and the king drove the Arabs along the valley, where they were met by the soldiers of the Beht Wadad, who drove them back to the king, Escape was impossible, and it is said that about 12,000 Muslims were slain; the rest fled to the mountains, where they perished of hunger and thirst. The Christian loss was inconsiderable. The green standard of Muhammad was taken, and the black velvet tent embroidered with gold, and a large quantity of valuable Indian silks, brocades and embroideries. The battle was fought in July 1516, and on the same day the Island of Zeyla was taken and the town burnt by the Portuguese under Lopez Saurez Alberguiera.

In this same year on the 26th of August the Egyptian aimy, led by Kansüh al-Ghürī, was defeated at Marg Dābik, a little to the north of Aleppo, by Salīm I, the son of Bāyezīd II, Sultān of Turkey. In January 1517 Salīm marched upon Cairo, and on the 26th he entered Cairo in state, and on April 14 he hanged Tūmān Beg, who had been elected Sultān of Egypt at the Zawīla gate. Within a year Sinān Pāshā, Salīm's general, had overrun all Arabia, and under one excuse or another managed to kill all the governors and notables who offered the least opposition to him; even those

who submitted to him were quietly but promptly got rid of. He appointed Turkish governors in all the towns, and supplied each with a company of Turkish soldiers to support his authority. The Turks occupied at once all the ports on the Arabian side of the Red Sea, and the great port of Sawākin on the African coast, and they established garrisons there and customs houses. Their primary object was not conquest, but the control of the overland and seaborne trade between Egypt and India, and the power to rob merchant caravans and plunder merchant ships. When the Turks seized the ports on the Arabian coast, merchants landed their goods on the African shore of the Red Sea, and for a time all went well with them. Thereupon the Turks seized the Island of Zeyla, where they established a customs house and a fleet of small, swift cutters, with which they attacked merchant vessels. The presence of the Turk in the Red Sea was a very disturbing element, for both the Adalians and the Abyssinians knew that the newcomers, who brought with them firearms and artillery, could, whenever they pleased, seize the countries of them both. The Adalians, being of the same religion as the Turks, found it comparatively easy to arrange a modus vivendi with them, and the Turks of course benefited by the information about the trade of the country which they could give them. With the Abyssinians the matter was entirely different, for they were Christians, and hated the followers of the Prophet with a fierce, undying hatred. And after all the Abyssinians were, even at that time, not very greatly removed from a state of halfsavagery, and their weapons were still the bow and arrow, the spear and javelin, the leather shield and the club, while the Turks had brought with them firearms and cannon, Greek fire, and methods of warfare totally unknown to the Abyssinians. Until the coming of the Turks the weapons of war of both Muslims and Christians were substantially the same, and victory on either side usually followed on surprise, rapidity of attack, and the personal bravery of the soldiers.

The astute old queen Helena could not fail to see that the invasion and conquest of her country was inevitable unless she could find some European ally. She sent an embassy to Kanṣūh al-Ghūrī, the last Mamlūk Sulṭān of Egypt, in 1516, and it was well received by him, but as he died that same year it availed her

nothing. Then hearing of the great victories which the Portuguese had gained in the Indian Ocean, and how they had destroyed the trade of Egypt with India, she determined to appeal for help to the king of Portugal, and she was probably helped by de Covilham, the Portuguese, who was still to all intents and purposes a prisoner in the country, in drawing up her letters to this king. She chose for her envoy an Armenian merchant called Matthew, and sent with him a young Abyssinian noble, who died on the way; Matthew carried with him a piece of the wood of the True Cross and certain letters, and had also received from the queen secret instructions. He was arrested as a spy at Dabul in India, but was released in 1513 by Albuquerq and sent from Goa to Lisbon, where he was honourably received by King Emmanuel. The king decided to send a Mission to Abyssinia and chose as his envoy E. de Galvan, who was then 90 years of age, and he and Matthew sailed from Lisbon (1515) with the fleet commanded by Lopez Alvarez. The envoy de Galvan died on the Island of Kamaran, and Matthew did not reach Massāwah until 1520, or some say 1525 (see Ludolf, Hist. Aeth., Bk. II. chap. xvi; Tellez, Historia geral, tom. II. chap. v; Goez, De Ethiopum moribus, p. 383 f.), R. de Lima, who was with Alvarez and Matthew, took the place of de Galvan. After much delay and discussion R. de Lima arranged matters with the Bahar Nagash at Arkiko, and the Mission, consisting of sixteen Portuguese, sct out to find Lebna Dengel, who had defeated Mahfud and was then pacifying the provinces of Dawaro and Fatagar. On the journey to the court of Lebna Dengel Matthew died at the monastery of Bizan. Though the Portuguese stayed at the court of Lebna Dengel, or David, as he was then called, at Gondar, they failed to make any treaty of alliance with him. At that time Lebna Dengel, flushed with his victories, did not scem to wish for an alliance with Portugal, though his country needed it sorely. When de Lima set out in 1526 (or 1531?) on his return journey the king sent with him a monk called Sagā Za'ab, commonly known as Zagazabo. The fabulous account of the journey of the Mission and its stay in Abyssinia written by Alvarez is well known through Lord Stanley's translation of it published by the Hakluyt Society. Zagazabo supplied both Goez and João de Barros with much information about the country, which is generally untrustworthy,

and they incorporated it in their works; this fact was made clear by both Godinho and Ludolf. Among other absurdities he told the Portuguese, to please them, that the Abyssinian Church was in accord with the Roman Church in respect of the matters which divided the Latins and the Eutychians.

In 1527, or according to some 1533, Sagā Za'ab handed the letters of Lebna Dengel to John II, king of Portugal, and they contained a proposition for an alliance against the Muslims. Lebna Dengel offered gold and soldiers, and in return asked for artisans, carpenters, metal-workers, etc. In his letter to Pope Clement VII, which was handed to His Holiness at Bologna in the presence of Charles V (1534), he acknowledged the supremacy of the Pope. J. Bermudez, physician of R. de Lima, remained in Abyssinia, and was subsequently made Patriarch of Abyssinia. The immediate effect of this Mission in Abyssinia was disastrous, for the caravans of pilgrims to Jerusalem were massacred, and the Turks, with Arabia in their hands, determined to conquer Abyssinia, and to keep Europeans from taking any part in the trade between the Red Sea and India. They made some sort of alliance with the Adalites and supplied them with firearms, which of course made the result of any battle between them and the Abyssinians a foregone conclusion. They found a very useful tool for their purpose in one Ahmad, or Muhammad (in Somali "Gūray"), the son of Ibrahim, who had married Del-Wambarā, the daughter of Mahfūd, and was made the Amīr of Harrar. The Pāshā of Zēbid sent him companies of artillerymen and cannon, and the Sharif of Makkah sent him hordes of Arab mercenaries, and with these behind him Ahmad, the Gran, i.e. the "Left-handed," set out on his mission of destruction in Abyssinia. Lebna Dengel had no one with sufficient authority to guide or control him, for the aged Empress Helena, who had been the power behind the throne, and had ruled Abyssinia for so many years, died in 1525 aged 75 years.

Grāfi began the conquest of Abyssinia in the 19th year of the reign of Lebna Dengel, *i.e.* in 1527, and the Chronicles show that from that year to the day of his death the king of Abyssinia was to all intents and purposes a hunted man. In 1527 Grāfi advanced as far as Samarmā; in the battle which took place early in March many of the chief officials, e.g. Gabra Madhēn, and Ṣāfalām Robēl, governor of Amba Gēshenā, were killed. In 1529 Grāfi left Adal and marched into Dawārō in eastern Abyssinia, near Bālī and 'Īfāt; in the battle at Ayfars at the end of March Rās Eslām Sagad, the Abyssinian Commander-in-chief, and other high officers were killed, and Grāfi occupied Shoa, and burnt Dabra Lībānōs. In 1531 Lebna Dengel was obliged to leave Amḥarā, and he went and stablished himself at Ḥaguā, but he was driven out by Grāfi, who burnt Makāna Shelāsē, Dabra Naguadguād, Atronsa Māryām and Ganata Gīyōrgīs, all on the left bank of the 'Abāī river. And having looted Ḥayk on the Shoan frontier, he departed to his own country for a year.

In the 25th year of the reign of Lebna Dengel (1533) he returned and looted Warwar  $\mathcal{OCOC}$ , where he passed the winter. The following year Grāfi came down into Tigray, and was received by the Sīrē  $h \mathcal{L} \cdot \mathbf{r}$  and the Serāwē  $h \mathcal{L} \cdot \mathbf{r}$ . Lebna Dengel wintered in Dembeyā, and went on through Wagarā and Şalamet  $\mathbf{AAPT}$ : on the Takaze to Aksūm, where he kept the festival of the Epiphany. When he left the old capital and was passing Şagadē, Grāfi pursued him and burnt the church of Abbā Samuel, and then went on to Mazagā, on the frontier of Sennaar, where he made friends with the Muslim tribe Makāter  $\mathbf{onh}$ ? C:, who gave him guides to Dembeyā. Lebna Dengel fied to Darā, to the south-east of Lake Şānā, hotly pursued by Grāfi, and in the battle which followed near the place where the 'Abāī leaves the Lake, many of the Abyssinian notables were killed.

In the 27th year of the reign of Lebna Dengel (1535), the Abyssinians attacked Sem'on in Amharā and were defeated with great loss. Grān burnt Aksūm, the monastery of Hāllēlo **'Ahn**., Bankol, Lagaso and Dabra Karbē. He attacked and defeated Sāwel and occupied Samēn, Dembeyā and Bēgamder. In 1536 Grān invaded Godjam **7**-**MT**:, to the south of Lake Ṣānā, and massacred the people both there and in Sarāwē; in 1537 he burnt Galīlā. That same year the Muslims invaded Dawāro and stayed there eight months, and then went on to Angot **hTT**: (1538). In the following year Grān sent an embassy to Lebna Dengel and asked for his daughter in marriage, and pointed out to him that if he refused to do so, there was no one left with whom he could take refuge. The king replied, "I will not give her to thee for thou art an unbeliever; it is better to fall into the power of the Lord, Whose majesty is as great as His mercy, than into thinc." Grāň was furious, and began a rigorous pursuit of the king, who was suffering from hunger and exhaustion and sickness. In every encounter with Grāñ's soldiers the Abyssinians were defeated, and many were made prisoners, and much spoil fell into the enemy's hands. And at this moment, when their country was being laid waste from one end to the other, the people began to quarrel among themselves about the day on which it was proper to keep Easter 1 The king observed the festival on the day prescribed by the Roman Church.

About that time Fiktor (Victor), the king's eldest son by his first wife, was killed by the Garad 'Esman hom?: ('Uthman?), and all who were with him. During an attack made upon the king by an Arab called 'Emar, his son Prince Mīnās was taken prisoner, and all his soldiers, who were sold as slaves. All this happened in Wag **P7**: at a place called Zātā, on the right bank of the Takaze. When the king was in Salawa, 'Emar came and captured all his soldiers, and he was obliged to flee with a few friends to the mountain of Tchelmefra BATFL; in the country of Salamet. From this place of refuge he was hunted out by Iyoram, the governor of the country, and when he came to the River Takaze the Lord wrought a miracle for him and he crossed the great river walking on the face of the water, and was able to reach Tabr and winter there. In 1540 he succeeded in killing the Arab governor, Ahmad al-Dīn, who had been pillaging the churches. 'Emar continued to pursue the king, but when he left Dembeya, 'Emar went down into Sire and burnt and pillaged the churches. But death came upon him suddenly, for one night when he was in bed with his wife, a man, name unknown, found his way into the chamber, and stabbed him in the body several times, and he died. That same year the Arabs broke into and plundered the royal storehouse called Geshe Amba Nagast, and carried off an immense quantity of gold and precious stuffs; and they slew all the princes and princesses who were shut up therein. The Arabs were led by Mujāhid, the governor of Harrar, who was guided to the Amba by a treacherous native.

The Mission which Lebna Dengel had sent to the king of Portugal several years before his death had no result, and when he found himself hunted from country to country by Gran, and with only a small portion of his kingdom left to him, he determined to send yet another Mission to Portugal. He had kept Jean Bermudez, the physician to the Portuguese embassy, as a hostage with him in Abyssinia, and as this wise and discreet man had become a counsellor to him, he determined to send him as his ambassador to Portugal. He gave him the title of Patriarch of Abyssinia, and dispatched him with a small company of notables to beg assistance from the king of Portugal, and to promise him that if he sent help he would acknowledge the supremacy of the Pope. Bermudez went to Lisbon, where he was honourably received by John III, who recognized his new title, which had been confirmed by the Pope, and gave him letters to the Portuguese Viceroy in India instructing him to send ships immediately, with four or five hundred soldiers, to help the king of Abyssinia to fight the Muslims. Bermudez set out for Goa forthwith and arrived there in 1539, and presented his letters to Don Garcia de Noronha, the Viceroy. The Patriarch fell ill, and Don Garcia was succeeded by E. de Gama, who displayed no great zeal in helping the Abyssinians. In due course ships and soldiers left Goa for the Red Sea, but when they arrived Lebna Dengel was dead, and a new king sat upon the uneasy throne of Abyssinia.

To describe rightly the character of Lebna Dengel is a difficult matter. At the age of 13 or 14 he was so proud of his own powers, and so confident in his abilities, that having reviewed his army, of which he was the absolute lord and master, he prayed that God would give him an enemy who was really capable of testing his strength. He, without the least reason for doing so, called himself Bāḥar Nagash **AchC: '17!'':**, or King of the Sea, and Friend of God, Pillar of the Faith, etc. He was a devoted Christian, and had an unbounded faith in God, and he at all times acknowledged that He alone was able to save and protect His creatures. As far as I can see, his sympathies had always lain with the Church of Rome, and it is quite wrong to say that his submission to the Pope was the result of misfortune and calamity. He was a lover of literature, and up to 1527 favoured the translation of Greek and Arabic works into Gĕ'ĕz or Ethiopic. During the first 18 years of his reign

Michael the Younger translated the 79 Miracles of St George, and the Commentary of John Chrysostom on the Epistle to the Hebrews, into Ge'ez. Walda 'Alī translated the Hebrew version of a Syriac Commentary on the Four Gospels into Ge'ez, and the ascetic works of John Saba were translated into 'Ethiopic by the king's command. (See Wright, Catalogue, Nos. 288-292; Dillmann, Cat, Codd. Brit. Mus., No. 10, and the remarks of Basset, Études, p. 258,) His bravery in war won the admiration of both friend and foel What his feelings were when he saw his soldiers defeated year after year, and his kingdom slipping from him province by province, may well be imagined, but he did not give way to despair, and his sublime faith in God enabled him to stand unmoved, and to resist to the utmost. He was hunted about from mountain crag to mountain crag, suffering hunger and thirst, and the extremes of heat and cold with a courage that can only have been born of a sense of duty to his country and responsibility for his people which was almost divine. He was a greater man than the greatest of his conquerors, and he proved to his people that the Christian ideal is the mightiest and most lasting thing in the world.

Some European writers on the reign of this king have said that after the death of the great queen Helena, Lebna Dengel gave himself up to a life of debauchery, even allowing his concubines to keep idols in his palace (Bruce, Travels, II. p. 354). It is possible that there were negro women from the south in his compounds, and that they had brought with them sacred stones or objects of some kind. And if there were Egyptian women among his concubines they may have brought figures of gods and amulets from Egypt, but as the Abyssinians have always hated graven images it is unlikely that this most Christian king would in any way tolerate the cult of such things. It is easy to understand how horrified the earliest Portuguese priests and missionaries would be as they travelled up from the sea-coast and learned what "the custom of the country" was in respect' of women, and allowance must' be made for this horror when reading their descriptions of the manners and customs of the" phople, for they would judge Christians and pagans with the same judgment. Lebfia Dengel may have indulged in debaucheries, but the modern historian cannot find any period in his life when he had the leisure to devote himself to such things.